## Southern California Association of Governments (SCAG): Aviation Technical Advisory Committee

Imperial County DOT Essential Air Service Update

August 28, 2014











## SCAG Region Airports



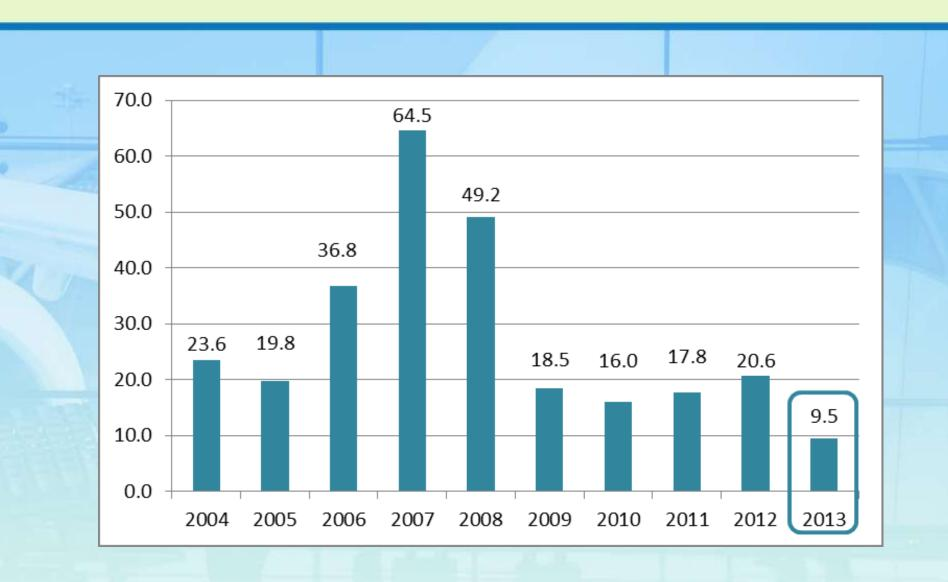
## Distances and driving times to IPL

Airport	Miles	Drive Time
San Diego	113	1 hour, 49 minutes
Los Angeles	213	3 hours, 26 minutes
Phoenix	243	3 hours, 53 minutes
Tucson	296	4 hours, 16 minutes
Las Vegas	384	6 hours, 2 minutes
El Paso	613	8 hours, 40 minutes
San Francisco	591	9 hours, 21 minutes
Sacramento	596	9 hours, 36 minutes

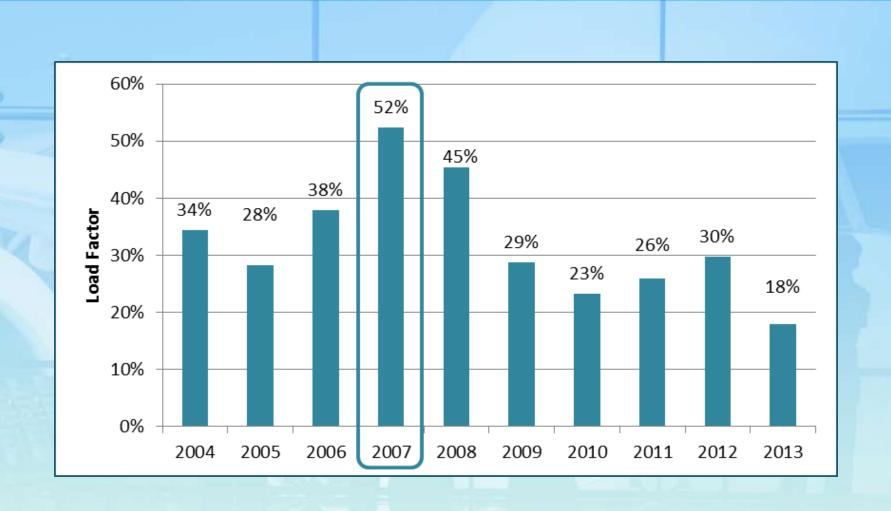
# Airports Facing Termination of DOT EAS Grant Funding

EAS Airports	State	Enplanements/Day
El Centro	California	9.5
Fort Dodge	lowa	9.4
Greenville	Mississippi	9.3
Jackson	Tennessee	7.8
Merced	California	7.7
Bradford	Pennsylvania	6.9
Lancaster	Pennsylvania	6.3
Muscle Shoals	Alabama	6.3
Athens	Georgia	5.9
Franklin/ Oil City	Pennsylvania	5.0
Macon	Georgia	4.0
Hagerstown	Maryland	3.9
Kingman	Arizona	2.7

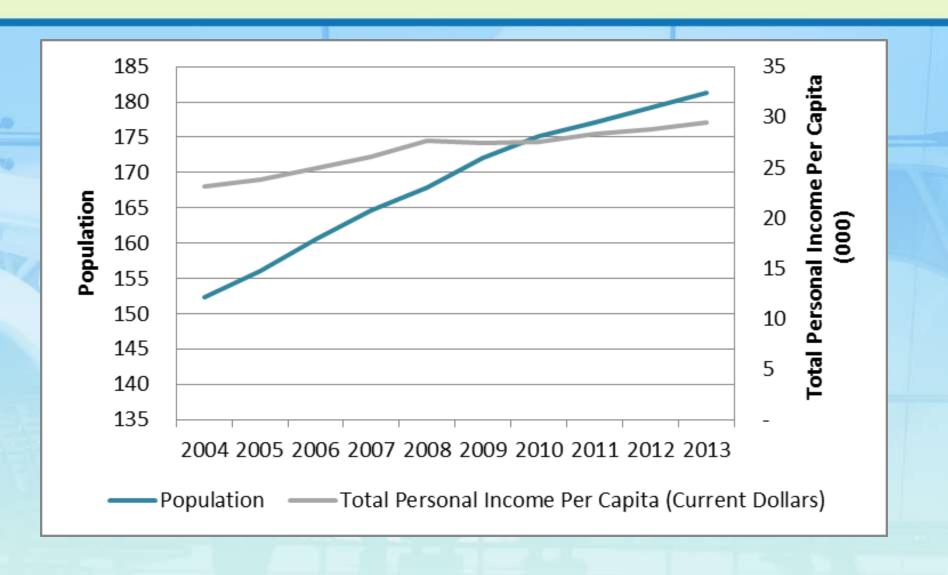
### Imperial County Enplanements per Day



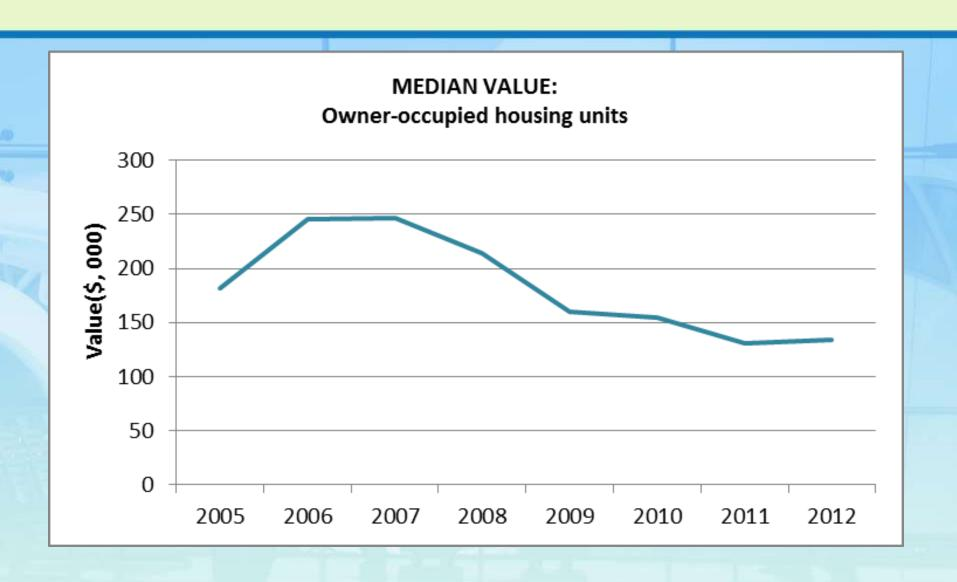
#### Imperial County Load Factors



#### Imperial County Population and Income



#### Imperial County Housing Values



#### SeaPort Airlines Marketing





#### Significant Local Support

- Over 50 letters of support including:
  - Senators Feinstein and Boxer
  - Imperial County delegation
  - Tourism and convention bureaus
  - SAN and BUR
  - Local businesses
  - Mexican consulate in Imperial County

#### Timeline

- Tentative DOT order released in April (with a 30 day comment period)
- Final DOT order released in June (with a 30 day waiver application period)
- Currently waiting for a response from DOT (expected near the end of September)

#### Thank you!

For questions or additional information please contact:

Ryan N. Hall, Regional Aviation Planning Specialist 213-236-1935 or hall@scag.ca.gov









