

SOUTHERN CALIFORNIA ASSOCIATION OF GOVERNMENTS 900 Wilshire Blvd., Ste. 1700 Los Angeles, CA 90017 T: (213) 236-1800 www.scag.ca.gov

REGIONAL COUNCIL OFFICERS

President Clint Lorimore, Eastvale

First Vice President
Jan C. Harnik, Riverside County
Transportation Commission

Second Vice President

Carmen Ramirez, County of Ventura

Immediate Past President Rex Richardson, Long Beach

COMMITTEE CHAIRS

Executive/Administration Clint Lorimore, Eastvale

Community, Economic & Human Development Jorge Marquez, Covina

Energy & Environment David Pollock, Moorpark

Transportation
Sean Ashton, Downey

REMOTE PARTICIPATION ONLY

ENERGY AND ENVIRONMENT COMMITTEE

Thursday, October 7, 2021 9:30 a.m. – 11:30 a.m.

To Attend and Participate on Your Computer: https://scag.zoom.us/j/317727062

To Attend and Participate by Phone:

Call-in Number: 1-669-900-6833

Meeting ID: 317 727 062

Please see next page for detailed instructions on how to participate in the meeting.

PUBLIC ADVISORY

Given the declared state of emergency (pursuant to State of Emergency Proclamation dated March 4, 2020) and local public health directives imposing and recommending social distancing measures due to the threat of COVID-19, and pursuant to Government Code Section 54953(e)(1)(A), the meeting will be held telephonically and electronically.

If members of the public wish to review the attachments or have any questions on any of the agenda items, please contact Maggie Aguilar at (213) 630-1420 or via email at aguilarm@scag.ca.gov. Agendas & Minutes are also available at: www.scag.ca.gov/committees.

SCAG, in accordance with the Americans with Disabilities Act (ADA), will accommodate persons who require a modification of accommodation in order to participate in this meeting. SCAG is also committed to helping people with limited proficiency in the English language access the agency's essential public information and services. You can request such assistance by calling (213) 630-1420. We request at least 72 hours (three days) notice to provide reasonable accommodations and will make every effort to arrange for assistance as soon as possible.



Instructions for Public Comments

You may submit public comments in two (2) ways:

 In Writing: Submit written comments via email to: <u>EECPublicComment@scag.ca.gov</u> by 5pm on Wednesday, October 6, 2021.
 You are not required to submit public comments in writing or in advance of the meeting; this option is offered as a convenience should you desire not to provide comments in real time as described below.

All written comments received after 5pm on Wednesday, October 6, 2021 will be announced and included as part of the official record of the meeting.

2. <u>In Real Time</u>: If participating in real time via Zoom or phone, during the Public Comment Period, use the "raise hand" function on your computer or *9 by phone and wait for SCAG staff to announce your name/phone number. SCAG staff will unmute your line when it is your turn to speak. Limit oral comments to 3 minutes, or as otherwise directed by the presiding officer.

If unable to connect by Zoom or phone and you wish to make a comment, you may submit written comments via email to: EECPublicComment@scag.ca.gov.

In accordance with SCAG's Regional Council Policy, Article VI, Section H and California Government Code Section 54957.9, if a SCAG meeting is "willfully interrupted" and the "orderly conduct of the meeting" becomes unfeasible, the presiding officer or the Chair of the legislative body may order the removal of the individuals who are disrupting the meeting.



Instructions for Participating in the Meeting

SCAG is providing multiple options to view or participate in the meeting:

To Participate and Provide Verbal Comments on Your Computer

- 1. Click the following link: https://scag.zoom.us/j/317727062
- 2. If Zoom is not already installed on your computer, click "Download & Run Zoom" on the launch page and press "Run" when prompted by your browser. If Zoom has previously been installed on your computer, please allow a few moments for the application to launch automatically.
- 3. Select "Join Audio via Computer."
- 4. The virtual conference room will open. If you receive a message reading, "Please wait for the host to start this meeting," simply remain in the room until the meeting begins.
- 5. During the Public Comment Period, use the "raise hand" function located in the participants' window and wait for SCAG staff to announce your name. SCAG staff will unmute your line when it is your turn to speak. Limit oral comments to 3 minutes, or as otherwise directed by the presiding officer.

To Listen and Provide Verbal Comments by Phone

- 1. Call (669) 900-6833 to access the conference room. Given high call volumes recently experienced by Zoom, please continue dialing until you connect successfully.
- 2. Enter the **Meeting ID: 317 727 062**, followed by #.
- 3. Indicate that you are a participant by pressing # to continue.
- 4. You will hear audio of the meeting in progress. Remain on the line if the meeting has not yet started.
- 5. During the Public Comment Period, press *9 to add yourself to the gueue and wait for SCAG staff to announce your name/phone number. SCAG staff will unmute your line when it is your turn to speak. Limit oral comments to 3 minutes, or as otherwise directed by the presiding officer.



EEC - Energy and Environment Committee Members - October 2021

1. Hon. David Pollock

EEC Chair, Moorpark, RC District 46

2. Hon. Deborah Robertson

EEC Vice Chair, Rialto, RC District 8

3. Hon. Cindy Allen

Long Beach, RC District 30

4. Hon. Victoria Baca

Moreno Valley, WRCOG

5. Hon. Ana Beltran

Westmorland, ICTC

6. Hon. Daniel Brotman

Glendale, AVCJPA

7. Hon. Margaret Clark

Rosemead, SGVCOG

8. Hon. Robert Copeland

Signal Hill, GCCOG

9. Hon. Maria Davila

South Gate, GCCOG

10. Hon. Ned Davis

Westlake Village, LVMCOG

11. Hon. Rick Denison

Yucca Valley, SBCTA

12. Hon. Julian Gold

Beverly Hills, WSCCOG

13. Hon. Shari Horne

Laguna Woods, OCCOG

14. Hon. Britt Huff

Rolling Hills Estates, SBCCOG

15. Hon. Jonathan Ingram

Murrieta, WRCOG



16. Hon. Dan Kalmick Huntington Beach, OCCOG

17. Hon. Joe Kalmick Seal Beach, RC District 20

18. Hon. Elaine Litster Simi Valley, VCOG

19. Hon. Diana Mahmud South Pasadena, SGVCOG

20. Hon. Cynthia Moran Chino Hills, SBCTA

21. Hon. Oscar Ortiz Indio, CVAG

22. Sup. Luis Plancarte Imperial County

23. Hon. Randall Putz Big Bear Lake, RC District 11

24. Sup. Carmen Ramirez Ventura County

25. Hon. Greg Raths Mission Viejo, OCCOG

26. Hon. Richard Rollins Port Hueneme, VCOG

27. Hon. Jesus Silva

Fullerton, Pres. Appointment (Member at Large)

28. Hon. Sharon Springer Burbank, SFVCOG

29. Hon. Connor Traut Buena Park, OCCOG

30. Hon. John Valdivia San Bernardino, SBCTA

31. Hon. Edward Wilson Signal Hill, GCCOG



Southern California Association of Governments
Remote Participation Only
Thursday, October 7, 2021
9:30 AM

The Energy and Environment Committee may consider and act upon any of the items on the agenda regardless of whether they are listed as Information or Action items.

CALL TO ORDER AND PLEDGE OF ALLEGIANCE (The Honorable David Pollock, Chair)

PUBLIC COMMENT PERIOD

Members of the public are encouraged, but not required, to submit written comments by sending an email to: EECPublicComment@scag.ca.gov by 5pm on Wednesday, October 6, 2021. Such comments will be transmitted to members of the legislative body and posted on SCAG's website prior to the meeting. Any writings or documents provided to a majority of the Energy and Environment Committee regarding any item on this agenda (other than writings legally exempt from public disclosure) are available at the Office of the Clerk, located at 900 Wilshire Blvd., Suite 1700, Los Angeles, CA 90017 during normal business hours and/or by contacting the office by phone, (213) 630-1420, or email to aguilarm@scag.ca.gov. Written comments received after 5pm on Wednesday, October 6, 2021, will be announced and included as part of the official record of the meeting. Members of the public wishing to verbally address the Energy and Environment Committee in real time during the meeting will be allowed up to 3 minutes to speak, with the presiding officer retaining discretion to adjust time limits as necessary to ensure efficient and orderly conduct of the meeting. The presiding officer has the discretion to equally reduce the time limit of all speakers based upon the number of comments received. The total time period for all public comments related to items on the agenda and any other matter within the agency's subject matter jurisdiction is ten (10) minutes. The presiding officer retains discretion to extend the 10-minute general comment period so that all members of the public desiring to speak may do so.

REVIEW AND PRIORITIZE AGENDA ITEMS

CONSENT CALENDAR

Approval Items

1. Minutes of the Meeting – September 2, 2021

Receive and File

- 2. Third Quarterly Update on Climate Change Action Resolution Activities
- 3. Californians for Community Planning Voter Initiative



20 Mins.

ACTION ITEMS

 Connect SoCal CEQA Addendum No. 2 to Programmatic Environmental Impact Report (State Clearinghouse #2019011061)
 10 Mins.

(Karen Calderon, Associate Regional Planner)

RECOMMENDED ACTION:

Recommend that the Regional Council adopt draft Resolution to approve the Addendum #2 to the Connect SoCal Program Environmental Impact Report (PEIR)

5. Transportation Conformity Determination of Proposed Final Connect SoCal Amendment #1 and 2021 FTIP Consistency Amendment #21-05 10 Mins.

(Rongsheng Luo, Program Manager II)

RECOMMENDED ACTION:

Recommend that the Regional Council adopt the transportation conformity determination of the Connect SoCal Amendment #1 and the 2021 Federal Transportation Improvement Program Consistency Amendment #21-05 at its November 4, 2021, meeting; and thereafter direct staff to submit it to the Federal Highway Administration and Federal Transit Administration for approval.

INFORMATION ITEMS

6. SoCal Greenprint Update

(Jason Greenspan, Manager of Sustainability)	
7. Regional Early Action Program (REAP) 2021 Program Development Framework (Sarah Jepson, Planning Director)	15 Mins.
8. Environmental Justice/Communities of Concern Update (Anita Au, Senior Regional Planner)	15 Mins.
9. Mobility Innovations & Pricing: An Initiative to Elevate Equity in Planning	20 Mins.

CHAIR'S REPORT

(The Honorable David Pollock, Chair)

STAFF REPORT

(Rachel Wagner, Regional Affairs Officer, SCAG Staff)

(Jaimee Lederman, SCAG, Senior Regional Planner)

FUTURE AGENDA ITEMS

ANNOUNCEMENTS

ADJOURNMENT



AGENDA ITEM 1

REPORT

Southern California Association of Governments
Remote Participation Only
October 7, 2021

ENERGY AND ENVIRONMENT COMMITTEE MINUTES OF THE MEETING THURSDAY, SEPTEMBER 2, 2021

THE FOLLOWING MINUTES ARE A SUMMARY OF ACTIONS TAKEN BY THE ENERGY AND ENVIRONMENT COMMITTEE (EEC). A DIGITAL RECORDING OF THE ACTUAL MEETING IS AVAILABLE AT: http://scag.iqm2.com/Citizens/.

The Energy and Environment Committee (EEC) held its meeting telephonically and electronically given public health directives limiting public gatherings due to the threat of COVID-19 and in compliance with the Governor's recent Executive Order N-29-20. A quorum was present.

Members Present

Hon. David Pollock, Moorpark (Chair)	District 46
Hon. Deborah Robertson, Rialto (Vice Chair)	District 8
Hon. Daniel Brotman, Glendale	AVCJPA
Hon. Margaret Clark, Rosemead	SGVCOG
Hon. Robert Copeland, Signal Hill	GCCOG
Hon. Ned Davis, Westlake Village	LVMCOG
Hon. Julian Gold, Beverly Hills	WSCCOG
Hon. Shari Horne, Laguna Woods	OCCOG
Hon. Britt Huff, Rolling Hills Estates	SBCCOG
Hon. Dan Kalmick, Huntington Beach	OCCOG
Hon. Joe Kalmick, Seal Beach	District 20
Hon. Elaine Litster, Simi Valley	VCOG
Hon. Diana Mahmud, South Pasadena	SGVCOG
Hon. Cynthia Moran, Chino Hills	SBCTA
Hon. Oscar Ortiz, Indio	CVAG
Sun Luis Plancarto	Imperial Co

Sup. Luis Plancarte Imperial County

Hon. Randall Putz, Big Bear Lake District 11

Sup. Carmen Ramirez Ventura County

Hon. Greg Raths, Mission Viejo OCCOG Hon. Richard Rollins, Port Hueneme VCOG

Hon. Jesus Silva, Fullerton President's Appointment

Hon. Sharon Springer, Burbank SFVCOG



Hon. Connor Traut, Buena Park OCCOG

Members Not Present

Hon. Cindy Allen, Long Beach	District 30
Hon. Victoria Baca, Moreno Valley	WRCOG
Hon. Ana Beltran, Westmoreland	ICTC
Hon. Maria Davila, South Gate	GCCOG
Hon. Rick Denison, Yucca Valley	SBCTA
Hon. Edward H.J. Wilson, Signal Hill	GCCOG

CALL TO ORDER AND PLEDGE OF ALLEGIANCE

Chair David Pollock called the meeting to order at 9:30 a.m. Staff confirmed a quorum was present. Staff member Rachel Wagner led the Pledge of Allegiance.

PUBLIC COMMENT PERIOD

Chair Pollock opened the Public Comment Period.

Ms. Jerilyn Lopez Mendoza, with the Climate Center, addressed the Committee regarding the Climate Safe California campaign.

Chair Pollock thanked Ms. Lopez Mendoza and informed her that the Committee had recently recommended approval of a Climate Action Plan to the Regional Council, and it had been adopted. Lastly, he stated they were in accord with what she was wanting to do and appreciated her efforts to help them along.

Seeing there were no public comment speakers, Chair Pollock closed the Public Comment Period.

REVIEW AND PRIORITIZE AGENDA ITEMS

There were no requests to prioritize agenda items.

CONSENT CALENDAR

Approval Items

- 1. Minutes of the Meeting July 1, 2021
- 2. Notice of CEQA Exemption Pursuant to CEQA Guidelines Sections 15262, 15301(c), 15304(e), 15306 and 15322 for the SCAG Sustainable Communities Program-Active Transportation &





Safety and Approval to Accept the Active Transportation Program funds for the Project

A MOTION was made (Ingram) to approve the Consent Calendar. Motion was SECONDED (Ortiz) and passed by the following votes:

AYES: Brotman, Clark, Copeland, Gold, Horne, Huff, Ingram, D. Kalmick, J. Kalmick, Litster,

Mahmud, Moran, Ortiz, Plancarte, Pollock, Putz, Ramirez, Raths, Robertson, Rollins,

Springer and Traut (22)

NOES: None (0)

ABSTAINS: None (0)

*Sharon Springer noted she Abstained on Item No. 1 and voted yes on Item No. 2 on the Consent Calendar.

INFORMATION ITEMS

3. UCLA Luskin Center for Innovation Extreme Heat Project Series

Lolly Lim, Researcher and Project Manager, at the University of California Los Angeles Luskin Center for Innovation, provided an overview of the project series known as Measuring the Impacts of Climate Change on Vulnerable Communities to Design Target Protective Policies. She reported that this research initiative was funded by the Strategic Growth Council Climate Change Research Program and focuses on measuring the potential impacts of the treatment of vulnerable populations and communities and identifying policy depth. Ms. Lim shared that one of the studies focused on the impact of heat on workers and discussed the release of a paper that showed how hotter weather typically increases the risk of accidents and injuries on "on-the-job" sites in both outdoor and indoor settings. She shared this study had been getting some media attention over the summer and they were hoping that could advance advocacy efforts for improved and continued protective measures. Ms. Lim's presentation also focused on the impacts/effects of heat exposure on pregnant women and infants, as well as the effects on subsidized housing. She summarized their efforts and stated their goal was to ensure that the outcomes of these research outputs could be made as actionable as possible to garner more attention and resources to address the issue of heat and to help form health policy development to address the issue of heat.

Policy Committee Member Jonathan Ingram, Murrieta, WRCOG, shared that as a developer, he always sets up areas with air conditioning and water, having adequate power to protect the environment of his employees so they could eat and cool down. He asked if there was a funding mechanism in place or a way to do so [for situations like those]. He also asked if Ms. Lim knew the





geographic area of the region where the study was done. Ms. Lim stated that there was currently a state level requirement for outdoor workers to ensure they had access to shade and water when temperatures rose above a certain threshold, but no such requirement existed for indoor workers.

Policy Committee Member Britt Huff, Rolling Hills Estates, SBCCOG, asked if the study made a distinction between women in the workplace as opposed to women at home. Ms. Lim stated that the data they had access to was just medical on preterm birth.

Policy Committee Member Diana Mahmud, South Pasadena, SGVCOG, stated the Committee had received a presentation in 2017 regarding climate change and asked if anyone would be available to provide them with an update specifically discussing the implications of accelerating climate change on Southern California. Ms. Lim stated she would be happy to see if anyone was available to give an update. Policy Committee Member Mahmud asked the Chair if she could request that someone reach out to see if they could receive an updated presentation.

Policy Committee Member Carmen Ramirez, Ventura County, commented on the generators people buy to keep their power going or keep their air conditioning going. She stated a lot of these generators were diesel fueled and create a worst situation for greenhouse gas (GHG), which increases global warming and expressed they had to do better.

Policy Committee Member Daniel Brotman, Glendale, AVCJPA, sought clarification as to whether or not the results of the study Ms. Lim discussed were available to them. Ms. Lim confirmed that some of the reports were available, and others were forthcoming in terms of final publication. Policy Committee Member Brotman asked Ms. Lim to provide a link so they could access the information.

Policy Committee Member Oscar Ortiz, Indio, CVAG, raised a local issue affecting his area and stated that they had 33 powerline poles that had gone down due to a storm. He indicated they had outdated infrastructure in an area where they had a lot of farm workers and mobile homes and therefore, there were a lot of people without power and were expecting high temperatures in the coming days. He thanked staff for these kinds of studies and pushing this information forward to help them bring light to such issues and help them address them as well.

4. Initial Findings for Connect SoCal CEQA Addendum No. 2 to Programmatic Environmental Impact Report (State Clearinghouse #2019011061)

Karen Calderon, Associate Regional Planner, provided an update on the steps SCAG is taking to ensure that the California Environmental Quality Act (CEQA) requirements are being met for planning documents and about initial findings for addendum number two to the Connect SoCal Programmatic Environmental Impact Report (PEIR). She reported that CEQA required that if the Connect SoCal Plan was modified after the certification of its PEIR, additional evaluation should be





conducted to ensure the changes did not result in new impacts or substantial increases to existing impacts. She stated that pursuant to those requirements, staff had conducted a preliminary environmental assessment of the proposed changes to the transportation projects and reported that the modeling phase they have suggests that the proposed changes make very minor difference in the environmental outcomes that they have studied. She stated that the project list changes resulted in a less than 1% overall impact to resource areas including air quality, GHG emissions, transportation and Vehicle Miles Traveled (VMT). She reported that the overall plan would still continue to demonstrate federal transportation conformity and meet the state's GHG reduction targets for 2020 and 2035. She further noted that the changes are consistent with the scope, goals and policies contained in Connect SoCal and no substantial physical impacts to the environment would occur, beyond what was already documented in the previously certified PEIR. Lastly, she stated that it was determined that a subsequent or supplemental PEIR was not required, and that addendum number two to the PEIR fulfilled CEQA requirements for Connect SoCal amendment number one.

5. California Climate Investments (CCI) 2021 Update

Alex Stockton, Air Pollution Specialist, from the California Air Resources Board provided an update on how California Climate Investments are benefiting the SCAG region. He explained that California Climate Investments is a statewide initiative that puts billions of Cap-and-Trade dollars to work, reducing GHG emissions, strengthening the economy and improving public health and the environment, particularly in disadvantaged low-income communities. He shared that as of May 2021, California Climate Investments reports implementation of \$9 billion in projects to reduce GHG. Furthermore, he reported that as of November 2020, they had seen over \$2.3 billion implemented projects in the SCAG region, counting for 26% of the total implemented funding to date. He highlighted the Santa Ana Arts Collective as being part of the Strategic Growth Councils Affordable Housing and Sustainable Communities Program. He stated this project was a great example of California Climate Investments bringing a variety of benefits that respond to community needs. Lastly, Mr. Stockton highlighted a few key resources on the California Climate Investments website such as their annual report, the latest semi-annual reporting data, and additional information on projects, including the full project list, Project Map, and data dashboard.

6. Health Equity Through Climate Action

Daniel Woo, Team Lead, and Meredith Milet, Epidemiologist, from the California Department of Public Health (CDPH), Climate Change and Health Equity Section provided an overview of the health equity framework guiding climate change efforts and described how CDPH is embedding public health and health equity considerations in statewide climate change policy and planning. As part of their presentation, they provided a high-level overview of their approach and activities, along with some of their resources and tools. Mr. Woo shared that one of the key strategies that





they utilize at CDPH is to work to embed health and equity into climate change programs and policy so that implementation improve living conditions for communities facing inequities. One of the key activities Mr. Woo described was their engagement in working to guide state investments and resource distribution to prioritize health equity. He shared his team also facilitates the Public Health Workgroup of the California Climate Action Team holding periodic meetings open to the public, where they bring in diverse speakers to discuss various timely issues related to climate change and health equity.

Additionally, Ms. Milet provided an overview of three tools they hoped could be useful in climate change planning activities. She shared that the first one was called the Healthy Mobility options tool. She explained this was a website that runs a model to quantify the health benefits from increasing levels of walking and cycling compared to the 2010 baseline. The second tool she discussed was the Climate Change and Health Vulnerability Indicators for California. She stated that they were developed and maintained by their team, and they are indicators that can help define the scope of global climate impacts, identify populations and locations that are most vulnerable to those impacts. She explained they were grouped into three sections: 1) the climate environmental exposures; 2) adaptive capacity indicators; and 3) population sensitivity indicators. Lastly, Ms. Milet discussed the third tool which is called the California Heat Assessment tool or CHAT and shared it had been used by SCAG to help prioritize locations for shade treatment at transit stops. She explained that it mapped local heat vulnerability in various ways, and it helped planners know where action can be taken to mitigate extreme heat. Lastly, she stated that all these tools could be used as additional resources for identifying communities facing greater health inequities and climate vulnerabilities and for making informed allocation decisions.

Policy Committee Member Jesus Silva, Fullerton, President Appointment (Member at Large), asked if there were examples as to how they reduced those projected fatalities by doing more walking. He asked if they could provide examples of what other cities had done. Mr. Woo stated CDPH had an active transportation resource center with some of their staff from the Injury and Violence Prevention branch that have worked with Caltrans to run the active transportation resource center and had a lot of resources and case studies. He stated some examples were making streets designed for complete street facilitation for walking, biking, and all modes of transportation.

Vice Chair Deborah Robertson, Rialto, District 8, thanked them for their presentation. She stated that her city had partnered with the school district through a grant with the California Climate Action, and they were able to pay some fellows to work on some climate action heat reduction and found that getting the youth involved and letting them become knowledgeable of this had been tremendously helpful.

Policy Committee Member Mahmud asked if they would be able to provide more granular information that was location specific for Los Angeles County. She stated that if the information was



available on a regional basis for Los Angeles County it would be far more useful for the 88 cities within Los Angeles County. Ms. Milet stated they always had the issue of how granular they could get the data. She stated they did try and some of the information they had went down to the census track level. She stated she thought Los Angeles County was fortunate to have a Plan and Health Program and would be curious to see if they had specific resources for regions and cities that are important to the county. She recommended they talk to the county.

CHAIR'S REPORT

Chair Pollock welcomed Policy Committee Member Jonathan Ingram from the City of Murrieta, representing WRCOG. He also stated they had unexpectedly lost Ping Chang, and that they would be adjourning their Regional Council meeting in his memory. He stated their thoughts and sympathies were with his family.

STAFF REPORT

Rachel Wagner reported she had no further comments.

FUTURE AGENDA ITEMS

Policy Committee Member Silva requested a future agenda item addressing the impacts of an illegal cannabis farm on their environment and water system. He expressed concerns on what this was doing to the environment and their water sustainability.

Vice Chair Robertson suggested that under a future agenda item they cover the status of Perfluorooctane Sulfonic Acid (PFOS). She stated there was a lot of discussion on the regulation of PFOS during their Mayors conference, in addition to a lot of regulation at the national and state level that she thought they needed to be aware of. Additionally, she requested they investigate the real estate availability within their superfund sites to help the disadvantaged communities.

Policy Committee Member Ramirez requested a presentation from Metropolitan Water District regarding storage. She stated the Governor had issued a drought declaration and it did not include Los Angeles or Ventura County, which perhaps made them ineligible for some funding. She stated they knew the Colorado River which many depended on, was losing capacity and wanted to see if they could present on that.

Policy Committee Member Mahmud requested an update on Greenprint.



ANNOUNCEMENTS

Chair Pollock announced that the next EEC meeting was scheduled for October 7, 2021.

Policy Committee Member Mahmud stated that Policy Committee Member Ingram had expressed concern over maintaining newly planted trees and offered a suggestion of what they did in her city to increase the longevity of their newly planted trees.

ADJOURNMENT

There being no further business, Chair Pollock adjourned the Energy and Environment Committee meeting at 11:15 a.m.

[MINUTES ARE UNOFFICIAL UNTIL APPROVED BY THE EEC]
//



AGENDA ITEM 2

REPORT

Southern California Association of Governments
Remote Participation Only
October 7, 2021

To: Energy and Environment Committee (EEC)

EXECUTIVE DIRECTOR'S

APPROVAL

From: Lorianne Esturas, Assistant Regional Planner

(213) 236-1853, esturas@scag.ca.gov

Subject: Third Quarterly Update on Climate Change Action Resolution Activities

RECOMMENDED ACTION:

Receive and File

STRATEGIC PLAN:

This item supports the following Strategic Plan Goal 1: Produce innovative solutions that improve the quality of life for Southern Californians. 2: Advance Southern California's policy interests and planning priorities through regional, statewide, and national engagement and advocacy.

EXECUTIVE SUMMARY:

On January 7, 2021, the Regional Council (RC) adopted Resolution 21-628-1 affirming a climate change crisis in Southern California and called on SCAG and other local and regional partners to join together to reduce greenhouse gas (GHG) emissions, improve regional resilience, and reduce hazards from a changing climate (the "Resolution"). The RC's action will help to promote climate adaptation, mitigation and resilience in support of the 197 jurisdictions in Southern California and the 19 million residents who call the SCAG region home. This report serves as the second quarterly update on the agency's progress in implementing the Resolution. Quarterly updates will continue to be provided to the Energy and Environment Committee on the agency's progress in addressing Resolution 21-628-1 action steps.

BACKGROUND:

The Resolution calls on SCAG to pursue a number of activities to address climate change in order to strengthen regional resilience. These actions emphasize both adaptation to emerging climate-related hazards, as well as mitigation of GHG emissions to reduce the impacts to the region from a changing climate. Importantly, the RC's action underscores the need to strengthen partnerships amongst local governments with resources, technical assistance and other support for jurisdictions' climate-related planning initiatives. It also advances several goals, policies, and key connections from Connect SoCal.

Over the last several months, SCAG has been working to:



- Develop a regional resilience framework to help the region plan and prepare for a changing climate and other potential near- and long-term disruptions to Southern California;
- Initiate a *regional climate planning network* that will provide technical assistance for local climate adaptation and mitigation initiatives;
- Provide *resource support and technical assistance for local jurisdictions* to integrate climate planning in their local planning activities;
- Initiate a *Regional Advanced Mitigation Program (RAMP)* as described in the Connect SoCal Program Environmental Impact Report (PEIR);
- Develop a work plan to advance the *Accelerated Electrification strategy* envisioned in Connect SoCal:
- Evaluate the *economic* and job creation benefits of climate adaptation and mitigation practices for inclusion in regional planning efforts; and
- Develop climate adaptation and mitigation analysis and strategies for the 2024 Regional Transportation Plan and Sustainable Communities Strategy (RTP/SCS).

Additionally, SCAG will continue to develop programs and outreach strategies to support near-term adaptation to address regionally significant vulnerabilities and long-term regional resilience planning.

Recent Initiatives

Regional Resilience: SCAG staff implemented a cross-departmental Resilience Policy Lab that has been developing the foundations of a regional resilience framework to explore pressing issues and potential near- and long-term disruptions to Southern California, such as extreme weather, drought, wildfires, pandemics, earthquakes and economic shocks. The regional resilience framework will consider the potential degree of disruption to the region that could result from land based, atmospheric, public health and geologic natural hazards. To help inform this work, SCAG has initiated a Regional Resilience Landscape Analysis to identify the status of resilience planning at the local level, including best practices that can serve as touchpoints for SCAG and local jurisdictions' future work in resilience. The Regional Resilience Landscape Analysis is anticipated to be complete by October 31, 2021, with findings from the analysis to be used to inform development of the Regional Resilience Framework.

Climate Planning Network: SCAG staff have been engaging with local jurisdictions and other stakeholders to initiate a regional climate planning network that will complement existing regional collaboratives and provide technical assistance for local jurisdictions' climate planning initiatives – including consensus building exercises and an information hub featuring a framework of effective mitigation strategies for cities and counties to use in climate action plans (CAPs) as well as a library of model policies that collectively foster climate change mitigation, adaptation, and resilience.





Moving this work forward, SCAG published information resources from the recently completed <u>Southern California Regional Climate Adaptation Framework</u> to support local jurisdictions' climate planning work, including a library of model policies and a matrix of climate adaptation strategies and actions that can be utilized by jurisdictions with flexibility to address the specific hazards and potentially impacted infrastructure and community assets in their locales.

SCAG also recently launched a new resource to help jurisdictions update general plan safety elements and local hazard mitigation plans to address climate adaptation and resilience strategies in compliance with SB 379 (Jackson, 2015). SCAG's <u>SB 379 Compliance Curriculum for Local Jurisdictions</u> was developed with feedback from the Governor's Office of Planning and Research (OPR), and links resources available from local, regional, and state efforts to specific requirements under SB 379. The objective of this guidebook is to reduce the cost and staffing needed for local jurisdictions to be in compliance with the law and effectively plan to reduce the hazards to residents stemming from a changing climate.

To roll out these resources, SCAG recently partnered with the Los Angeles Regional Collaborative (LARC), Climate Resolve, Southern California Edison, the Los Angeles Chapter of the American Planning Association, and the Malibu Foundation to host a workshop on local climate adaptation planning that provided information, best practices, and other tools for jurisdictions to address climate adaptation and resilience strategies in compliance with SB 379. This event was attended by over 100 stakeholders, including staff from local jurisdictions, utilities, universities, community-based organizations, and industry professionals. Further, SCAG hosted a meeting of the Climate Adaptation Regional Planning Working Group as well as a Toolbox Tuesday training in June.

To engage with jurisdictions on a one-on-one basis, SCAG launched the *General Plan SB 379 Technical Assistance Program* to walk local staff through available resources and provide hands on training on available data tools leading up to the January 1, 2022 deadline for SB 379 compliance. SCAG reached out to jurisdictions which expressed interest in receiving SB 379 technical during the June Toolbox Tuesday training, as well as jurisdictions with recently updated Local Hazard Mitigation Plans. From this initial outreach, SCAG held two trainings during August for the City of Westminster and City of West Hollywood. SCAG will be expanding its outreach efforts and providing technical assistance trainings on a rolling basis up to and beyond the January 1, 2022 deadline. The SB 379 Technical Assistance Program is part of SCAG's Local Information Services Team (LIST), an ongoing program which provides tailored training to assist with General Plan Housing, Safety and Environmental Justice Elements. The LIST program provides one-on-one assistance, helping local jurisdictions leverage SCAG's comprehensive parcel-level land use database and Esri software to advance long range planning.

In these multiple engagements, local jurisdictions have emphasized the need for resources to support climate adaptation and mitigation activities, including identifying funding resources





for climate action plans, general plan safety element updates, local hazard mitigation infrastructure financing plans, electric vehicle permitting, urban heat mitigation plans, organic waste reduction plans, wildlife corridor restoration plans, greenway connectivity master plans, among other efforts. SCAG staff have been monitoring emerging regional, state, and federal opportunities to this end and have been working to advance the allocation, distribution, and expenditure of resources to meet the region's needs.

Additionally, SCAG joined the Inland Southern California Climate Collaborative (ISC3) in August to collaborate and engage with one of the major Southern California climate networks. SCAG will continue to connect and learn from existing climate networks, such as LARC, Central Coast Climate Collaborative (4C), and other regional climate planning networks from and engage with existing regional climate planning networks.

Regional Advanced Mitigation: Since the conservation and management of natural and farm lands serves as an important strategy to mitigate climate change-inducing GHG emissions, options for the establishment of RAMP are being explored. Advanced mitigation is a science-based approach to identify mitigation opportunities early in the planning process ahead of the design and permitting phases to more effectively address impacts for projects that support reduction of per capita Vehicles Miles Traveled. The initiative can support long-term management and stewardship of mitigated properties. Work in this regard involves stakeholder interviews with county transportation commissions, as well as organizations in the region that have established habitat conservation plans, natural community conservation plans, and multiple species habitat conservation plans. Overall, the RAMP will establish and/or supplement regional conservation and mitigation banks to offset impacts of transportation and other development projects.

Accelerated Electrification: Looking further into opportunities for climate mitigation, staff have been working to advance the Accelerated Electrification strategy adopted in Connect SoCal to provide a holistic and coordinated approach to decarbonizing or electrifying passenger vehicles, transit, and goods movement vehicles to go beyond benefits achieved through state mandates alone. Staff developed a draft work plan, and sought feedback from the EEC and the Transportation Policy Committee in April, 2021.

On the passenger vehicle side, staff have continued to partner with the Governor's Office of Business and Economic Development to conduct outreach and provide trainings on permit streamlining for electric vehicle charging infrastructure pursuant to Assembly Bill 1236. Staff held a training for planning directors from the Gateway Cities Council of Governments in July 2021. As part of SCAG's Electric Vehicle Charging Station Study, staff kicked off one-on-one listening sessions with local jurisdictions to address barriers and opportunities for electric vehicle charging infrastructure and began an electric vehicle site suitability analysis. Staff will also provide coordination and outreach support on a project that was awarded a Department of Energy grant and led by





researchers at UC Irvine to operate a fleet of electric vehicles and study vehicle-to-vehicle communication, vehicle-to-infrastructure communication, traffic flows, and multimodal interactions.

Staff will also provide coordination and outreach support on a project that was awarded and Department of Energy grant and led by researchers at UC Irvine to operate a fleet of electric vehicles and study vehicle-to-vehicle communication, vehicle-to-infrastructure communication, traffic flows, and multimodal interactions.

On the medium- and heavy-duty vehicles side, staff is launching a new SCAG-led regional freight and passenger rail electrification analysis for the SCAG region. Staff is also continuing to work on the Last Mile Freight Program to fund commercial deployment projects targeting zero and near-zero emissions for last mile delivery, including opening another call for applications.

To further advance transportation electrification and coordinate with partner agencies, staff is participating in a Technical Advisory Group to provide input for the Santa Barbara County Association of Governments' Central Coast Zero Emission Vehicle Strategy.

Inclusive Economic Recovery Strategy: The Inclusive Economic Recovery Strategy (IERS) Work Plan is structured around the three work phases of listen, convene, and catalyze. It builds on listening sessions and data collection produced between July and December 2020, and the Racial Equity Baseline Indicators generated by the SCAG Equity Working Group based on the National Equity Atlas. The IERS includes findings that the economic costs of not addressing climate hazards will heavily impact local governments. Climate adaptation and mitigation infrastructure has a net economic benefit, both in terms of job creation and for workforce development in transitioning to a greener economy. The IERS also includes recommendations for SCAG to pursue funding resources for infrastructure investments that will better prepare the region to be climate-ready and meet its future resource and safety needs.

With support from Senator Susan Rubio, SCAG was awarded \$3.5 M in one-time grant funding through AB 129. The funding is to implement several core recommendations developed in (IERS), which was adopted by the RC on July 1, 2021. The grant funding is being implemented through an agreement with the California Workforce Development Board and the period of performance is 2022 - 2024. This project has five study areas and deliverables: (1) Supporting expansion of the number of, and access to, middle wage jobs, (2) strengthening supply chains and access to contracting opportunities, (3) construction apprenticeships and training, (4) providing regional data, and (5) addressing human capital needs.

Looking forward, SCAG staff will continue to provide quarterly updates to the Energy and Environment Committee on the agency's progress in fulfilling the direction of the RC on the completion of activities in Resolution No. 21-628-1.





FISCAL IMPACT:

Work for this effort is funded in SCAG's Fiscal Year 2021-2022 Overall Work Program (OWP) under project 065-4092.01 (Adaptation Analysis).



AGENDA ITEM 3

REPORT

Southern California Association of Governments Remote Participation Only October 7, 2021

To: Executive/Administration Committee (EAC)

Community Economic & Human Development Committee (CEHD)

Energy & Environment Committee (EEC)

Transportation Committee (TC)

Regional Council (RC)

From: Javiera Cartagena, Acting Director of Policy and Public Affairs

(213) 236-1980, cartagena@scag.ca.gov

Subject: Californians for Community Planning Voter Initiative

Kome Ajrise

EXECUTIVE DIRECTOR'S

APPROVAL

RECOMMENDED ACTION:

Receive and File

STRATEGIC PLAN:

This item supports the following Strategic Plan Goal 2: Advance Southern California's policy interests and planning priorities through regional, statewide, and national engagement and advocacy.

EXECUTIVE SUMMARY:

This report includes a summary of the proposed Community Choice Initiative that may appear on the November 8, 2022, General Election ballot. At its September 21, 2021, meeting, Members of the Legislative/Communications and Membership Committee (LCMC) received an informational update on the Community Choice Initiative. The committee unanimously voted to forward the report to share information about the proposed initiative with the Regional Council, Executive Administration Committee, and other policy committees.

BACKGROUND:

The Community Choice Initiative would amend California's Constitution in a manner that makes a local jurisdiction's general plan, specific plan, ordinance, or regulation of zoning, development, or land-use within its boundaries supersede conflicting state laws. It does provide for exceptions in the cases of coastal land-use regulations, power generating facilities of a certain capacity, and development of water, communication, or transportation infrastructure projects, excluding transitoriented developments (TODs).

On August 25, 2021, proponents of the Community Choice Initiative submitted the draft text for the proposed measure and the filing fee to the State Attorney General for preparation of an official title





and summary. The initiative was then posted for 30 days to allow for public comment. That period concluded on September 27, 2021. The Attorney General now has approximately six weeks to issue an official title and summary. By law, the Attorney General's title and summary may not exceed 100 words.

Upon receiving a title and summary, proponents will have 180 days to gather enough signatures to qualify the initiative. For measures proposing a constitutional amendment, like the Community Choice Initiative, the number of signatures must be equal to at least eight percent of the total votes cast for the office of Governor at the last gubernatorial election. In this case, proponents will need to collect 997,139 signatures. Signatures are then verified, and the initiative will either qualify or be failed by the Secretary of State. If the proponents collect the requisite number of valid signatures, California voters will then vote on the ballot initiative at the November 8, 2022, General Election.

Prior Committee Action

At its September 21, 2021, meeting, Members of the LCMC received an informational update on the Community Choice Initiative. After some discussion, the committee unanimously voted to forward the report to share information about the Community Choice Initiative with the Regional Council, Executive Administration Committee, and other policy committees.

FISCAL IMPACT:

Work associated with the staff report on the Californians for Community Planning Voter Initiative is contained in the Indirect Cost budget, Legislation 810-0120.10.



AGENDA ITEM 4

REPORT

Southern California Association of Governments Remote Participation Only

October 7, 2021

EXECUTIVE DIRECTOR'S

APPROVAL

Kome Aprise

To: Community Economic & Human Development Committee (CEHD)

Energy & Environment Committee (EEC)

Transportation Committee (TC)

Regional Council (RC)

From: Karen Calderon, Associate Regional Planner

(213) 236-1983, calderon@scag.ca.gov

Subject: Connect SoCal CEQA Addendum No. 2 to Programmatic Environmental

Impact Report (State Clearinghouse No. 2019011061)

RECOMMENDED ACTION FOR CEHD, TC AND RC:

Receive and File

RECOMMENDED ACTION FOR EEC:

Recommend that the Regional Council (RC) adopt a Resolution to approve Addendum No. 2 to the Connect SoCal Program Environmental Impact Report (PEIR, SCH No. 2019011061)

STRATEGIC PLAN:

This item supports the following Strategic Plan Goal 2: Advance Southern California's policy interests and planning priorities through regional, statewide, and national engagement and advocacy.

EXECUTIVE SUMMARY:

Since approval of the 2020-2045 Regional Transportation Plan/Sustainable Communities Strategy (2020 RTP/SCS or Connect SoCal) and certification of the Program Environmental Impact Report (State Clearinghouse No. 2019011061) (PEIR) by the SCAG Regional Council (RC), SCAG has received requests from several county transportation commissions to amend Connect SoCal to reflect additions or changes to project scopes, costs, and/or schedule for a number of transportation projects, as well as the addition of some new projects. Pursuant to the California Environmental Quality Act (CEQA), SCAG staff has prepared Addendum No. 2 to the PEIR, which analyzes the changes documented in the Connect SoCal Amendment No. 1 to the 2020 RTP/SCS (Connect SoCal Amendment No. 1 or Amendment No. 1). SCAG staff has determined that the proposed changes resulting from Amendment No. 1 would not result in a substantial change to the region-wide impacts when compared to the certified PEIR with Addendum No. 1. SCAG staff also has determined that the projects identified in Connect SoCal Amendment No. 1 are



programmatically consistent with the analysis, mitigation measures, and Findings of Fact contained in the previously certified PEIR and Addendum No. 1.

An informational copy of draft Addendum No. 2 to the PEIR was provided to EEC for review on September 2, 2021. No comments were received. Only one revision was made between the draft version, provided to EEC, and the proposed final version. The edit was the addition of a footnote to page 4 of the proposed final Addendum No. 2 to the PEIR to clarify how project modifications are defined in the Project Description. No other changes to the text, tables, or conclusions were made. The proposed final Addendum No. 2 to the PEIR and draft resolution are attached to this staff report. SCAG staff recommends that the EEC recommend that the Regional Council adopt a Resolution to approve Addendum No. 2 to the Connect SoCal Program Environmental Impact Report (PEIR). Following EEC's recommendation, staff will take the proposed final Addendum No. 2 to the PEIR and Resolution to SCAG's Regional Council for approval on November 4, 2021.

BACKGROUND:

At its May 7, 2020, meeting, the RC adopted Connect SoCal for purposes of federal transportation conformity only and certified the associated PEIR. At its September 3, 2020, meeting, the RC adopted Connect SoCal in its entirety and certified the associated PEIR Addendum No. 1. On October 30, 2020, Connect SoCal was certified by the California Air Resources Board (CARB) for compliance with Senate Bill 375, and on June 5, 2020, by the Federal Highway Administration (FHWA) and Federal Transit Administration (FTA) for compliance with the Federal Clean Air Act (transportation conformity). Since that time, SCAG staff received requests from several county transportation commissions (CTCs) to amend Connect SoCal to reflect additions or changes to project scopes, costs, and/or schedule for a number of critical transportation projects that are ready to move forward towards the implementation phase.

Connect SoCal Amendment No. 1 consists of 296 project modifications.¹ Specific changes include 149 project modifications to financially constrained RTP/SCS projects, 4 project modifications to financially unconstrained RTP/SCS projects, and 143 project modifications to short-term RTP projects. A total of 60 projects were added and 31 projects were removed due to project cancellation or duplicate entries. With respect to financially constrained and unconstrained RTP/SCS projects and modifications to short-term RTP projects, 6 of the projects are within Imperial County, 111 of the projects are within Los Angeles County, 15 of the projects are within Orange County, 122 of the projects are within Riverside County, 38 of the projects are within San Bernardino County, 2 of the projects are within Ventura County, and 2 of the projects spread across multiple counties.

¹ The number of project modifications is greater than the total number of projects because a project may have had multiple modifications (e.g., a schedule change and cost revision).



BASIS FOR A PEIR ADDENDUM:

When an Environmental Impact Report (EIR) has been certified and the project is modified or otherwise changed after certification, additional review may be necessary pursuant to the CEQA. The key considerations for determining the need and appropriate type of additional CEQA review are outlined in Section 21166 of the Public Resources Code and CEQA Guidelines Sections 15162, 15163 and 15164. In general, an addendum is the appropriate form of environmental documentation when there are not substantial changes to the project or new information that would require major revisions to the EIR. Substantial changes are defined as those which "will require major revisions of the previous EIR...due to the involvement of new significant environmental effects or a substantial increase in the severity of previously identified significant effects." An addendum is not required to be circulated for public review.

PRELIMINARY PROGRAMMATIC ENVIRONMENTAL ASSESSMENT:

SCAG staff has conducted a programmatic environmental assessment of the changes to the Connect SoCal Project List documented in Amendment No. 1 pursuant to CEQA. The contents of Draft Addendum No. 2 are as follows:

- Chapter 1.0, Introduction describes the purpose and scope of this document and the basis for the addendum. The introduction includes applicable statutory sections of the Public Resources Code and Guidelines.
- Chapter 2.0, Project Description summarizes the changes to the Connect SoCal Project List.
- Chapter 3.0, Environmental Analysis discusses the extent to which the changes to the Connect SoCal Project List would have effects on the environment as compared to those already identified in the PEIR.
- Chapter 4.0, Comparison of Alternatives discusses the extent to which the changes to the Connect SoCal Project List would have effects on the project alternatives previously considered in the certified PEIR including the No Project Alternative; Existing Plans-Local Input Alternative; and Intensified Land Use Alternative.
- Chapter 5.0, Other CEQA Considerations discusses the extent to which the changes to the
 Connect SoCal Project List would have effects on the other CEQA considerations previously
 considered in the certified PEIR, including an assessment of growth inducing impacts,
 programmatic level unavoidable impacts, and irreversible impacts.
- Chapter 6.0, Findings describes the findings of the Addendum.

Summary of Findings:

Although the new projects identified in the Connect SoCal Amendment No. 1 were not identified in the Connect SoCal PEIR, SCAG has assessed these additional projects at the programmatic level and finds that they are consistent with the scope, goals, and policies contained in the Connect SoCal and with the analysis and conclusions presented in the previously certified Connect SoCal PEIR. Additionally, modeling results indicate that modifications to the Project List resulted in an overall



difference of less than one percent. See Table 1, below, for a summary of the impacts analyzed in draft Addendum No. 2.

TABLE 1: SUMMARY OF IMPACTS FROM CONNECT SOCAL AMENDMENT NO. 1

Impact	Compared to the Certified Connect SoCal PEIR
Aesthetics	Same; no new impacts
Agriculture and Forestry Resources	Same; no new impacts
Air Quality	Same; no new impacts
Biological Resources	Same; no new impacts
Cultural Resources	Same; no new impacts
Energy	Same; no new impacts
Geology and Soils	Same; no new impacts
Greenhouse Gas Emissions	Same; no new impacts
Hazards and Hazardous Materials	Same; no new impacts
Hydrology and Water Quality	Same; no new impacts
Land Use and Planning	Same; no new impacts
Mineral Resources	Same; no new impacts
Noise	Same; no new impacts
Population, Housing, and Employment	Same; no new impacts
Public Services	Same; no new impacts
Parks and Recreation	Same; no new impacts
Transportation, Traffic, and Safety	Same; no new impacts
Tribal Cultural Resources	Same; no new impacts
Utilities and Service Systems	Same; no new impacts
Wildfire	Same; no new impacts
Cumulative Impacts	Same; no new impacts
Comparison of Alternatives	Same; no new impacts
Other CEQA Considerations	Same; no new impacts



SCAG staff has determined that the changes and additions identified above with respect to Amendment No. 1 would result in impacts that would fall within the range of impacts already identified in the previously certified Connect SoCal PEIR and PEIR Addendum No. 1. Therefore, as reflected in Addendum No. 2 no substantial physical impacts to the environment beyond those already anticipated and documented in the Connect SoCal PEIR are anticipated to result from the changes and additions identified in the Connect SoCal Amendment No. 1. Further, each project will be fully assessed at the project-level by the implementing agency in accordance with CEQA, National Environmental Policy Act (NEPA), and all applicable regulations. No changes to the mitigation measures or alternatives contained in the Connect SoCal PEIR are necessary or proposed. The proposed final Addendum No. 2 to the PEIR is attached to this staff report.

CONCLUSION:

Analysis indicates that the projects identified in Connect SoCal Amendment No. 1 are programmatically consistent with the analysis, mitigation measures, and Findings of Fact contained in the certified PEIR with Addendum No. 1 and that adoption of the proposed modifications would not result in either new significant environmental impacts or substantial increase in the severity of previously identified significant impacts in the certified PEIR and Addendum No. 1. Therefore, it is determined that a subsequent or supplemental EIR is not required and that Addendum No. 2 to the PEIR fulfills the CEQA requirements for Connect SoCal Amendment No. 1.

An informational copy of draft Addendum No. 2 to the PEIR was provided to EEC for review on September 2, 2021. No comments were received. Only one revision was made between the draft version, provided to EEC for review, and the proposed final version (attached to this staff report). The edit was the addition of a footnote to page 4 of the proposed final Addendum No. 2 to the PEIR to clarify how project modifications are defined in the Project Description. No other changes to the text, tables, or conclusions were made.

NEXT STEPS:

SCAG staff recommends that the EEC recommend that the RC adopt a Resolution to approve Addendum No. 2 to the Connect SoCal Program Environmental Impact Report (PEIR). Following EEC's recommendation, staff will take the proposed final Addendum No. 2 to the PEIR and Resolution to SCAG's RC for certification on November 4, 2021. The proposed final Addendum No. 2 to the PEIR and draft resolution that is proposed for recommendation to the RC are attached to this staff report.

FISCAL IMPACT:

Work associated with this item is included in the current Fiscal Year 2021/22 Overall Work Program (22-020.0161.04: Environmental Compliance, Coordination & Outreach).





ATTACHMENT(S):

- 1. Draft_Reso_PEIR_Addendum 2
- 2. Proposed-Final-Addendum-02-PEIR



SOUTHERN CALIFORNIA ASSOCIATION OF GOVERNMENTS 900 Wilshire Blvd., Ste. 1700 Los Angeles, CA 90017 T: (213) 236-1800 www.scag.ca.gov

REGIONAL COUNCIL OFFICERS

President Clint Lorimore, Eastvale

First Vice President
Jan C. Harnik, Riverside County
Transportation Commission

Second Vice President

Carmen Ramirez, County of Ventura

Immediate Past President Rex Richardson, Long Beach

COMMITTEE CHAIRS

Executive/Administration Clint Lorimore, Eastvale

Community, Economic & Human Development Jorge Marquez, Covina

Energy & Environment David Pollock, Moorpark

Transportation
Sean Ashton, Downey

RESOLUTION NO. 20-XXX-X

A RESOLUTION OF THE SOUTHERN CALIFORNIA ASSOCIATION OF GOVERNMENTS (SCAG)

APPROVING ADDENDUM #2 TO THE PREVIOUSLY CERTIFIED 2020-2045 REGIONAL TRANSPORTATION PLAN/SUSTAINABLE COMMUNITIES STRATEGY (2020 RTP/SCS OR CONNECT SOCAL) PROGRAM ENVIRONMENTAL IMPACT REPORT (PEIR)

WHEREAS, the Southern California Association of Governments (SCAG) adopted and certified the Final Program Environmental Impact Report (PEIR) for the 2020-2045 RTP/SCS (SCH # 2019011061) on May 7, 2020, in accordance with the California Environmental Quality Act ("CEQA"), Cal. Pub. Res. Code Section 21000 et seq.;

WHEREAS, when certifying the Final PEIR for the 2020-2045 RTP/SCS PEIR, the SCAG Regional Council approved Resolution 20-261-1 which is incorporated herein by reference (available at https://scag.ca.gov/sites/main/files/file-attachments/resolution-no-20-621-1 connectsocal peir.pdf?1606004146) to adopt Findings, a Statement of Overriding Considerations, and Mitigation Monitoring and Reporting Program;

WHEREAS, on September 2, 2020, SCAG approved Addendum #1 to the 2020-2045 RTP/SCS PEIR in accordance with Cal. Pub. Res. Code Section 21166 and CEQA Guidelines Sections 15162, 15163, and 15164;

WHEREAS, when approving Addendum #1 to the 2020 RTP/SCS PEIR, the SCAG Regional Council approved Resolution 20-624-1;

WHEREAS, since the approval of the Final PEIR and Addendum #1 to the 2020 RTP/SCS PEIR, staff has received requests from all six county transportation commissions in the SCAG region to amend the 2020 RTP/SCS to reflect addition of projects or modifications to project scopes, costs, and/or schedules for critical transportation projects, as well as the addition of some new projects as specified in the proposed Amendment #1 to the 2020 RTP/SCS ("Amendment #1"), in order to allow such projects to move forward toward the implementation phase;

WHEREAS, when an Environmental Impact Report (EIR) has been certified and the project is modified or otherwise changed after certification, then additional CEQA review may be necessary;

WHEREAS, pursuant to CEQA Guidelines Section 15164(a), an addendum may be prepared by the lead agency that prepared the original EIR if some changes or additions are necessary, but none of the conditions have occurred set forth under CEQA Guidelines Section 15162 requiring preparation of a subsequent or supplemental EIR;

WHEREAS, SCAG staff determined and for the reasons set forth in Addendum #1 to the 2020 RTP/SCS PEIR, an addendum is the appropriate CEQA document for Amendment #1 because the proposed project revisions set forth in Amendment #1 to the 2020 RTP/SCS do not meet the conditions of CEQA Guidelines Section 15162 and 15163, for the preparation of a subsequent or supplemental EIR;

WHEREAS, on September 2, 2021, SCAG staff reported to the Energy and Environment Committee (EEC) that a draft of Addendum #2 to the 2020 RTP/SCS PEIR was prepared and completed and an informational copy of the draft of Addendum #2 was presented to the EEC for review;

WHEREAS, SCAG has finalized Addendum #2 to the 2020-2045 RTP/SCS PEIR, attached hereto and incorporated herein by this reference, in order to address the proposed changes to the 2020-2045 RTP/SCS as described in Amendment # 1;

WHEREAS, on October 7, 2021, SCAG recommended to the EEC that Addendum #2 to the 2020-2045 RTP/SCS PEIR be considered for Regional Council approval; and

WHEREAS, pursuant to CEQA Guidelines Section 15164(d), the Regional Council has considered Addendum #2 to the 2020 RTP/SCS PEIR prior to making a decision on Amendment #1.

NOW, THEREFORE, BE IT RESOLVED, by the Regional Council of the Southern California Association of Governments, that the foregoing recitals are true and correct and incorporated by this reference; and

BE IT FURTHER RESOLVED THAT: that the SCAG Regional Council finds as follows:

- 1. Addendum #2 to the 2020 RTP/SCS PEIR has been completed in compliance with CEQA.
- 2. The adoption of the proposed revisions set forth in Amendment #1 would not result in either new significant environmental effects or a substantial increase in the severity of previously identified significant effects for the reasons described in Addendum #2; such proposed changes in Amendment #1 are consistent with the analysis, mitigation measures, and Finding of Facts contained in the certified 2020 RTP/SCS PEIR; and thus, a subsequent or supplemental EIR is not required and Addendum #2 to the 2020 RTP/SCS PEIR fulfills the requirements of CEQA.

PASSED, APPROVED AND ADOPTED by the Regional Council of the Southern California Association of Governments at its regular meeting this 4th day of November, 2021.

Clint Lorimore
President, SCAG
Mayor Pro Tem, Eastvale
Attested by:
Kome Ajise
Executive Director
Approved as to Form:
Michael R.W. Houston
Chief Counsel

THE 2020-2045 REGIONAL TRANSPORTATION PLAN/
SUSTAINABLE COMMUNITIES STRATEGY OF THE
SOUTHERN CALIFORNIA ASSOCIATION OF GOVERNMENTS





PROPOSED FINAL ADDENDUM #2

TO THE

PROGRAM ENVIRONMENTAL IMPACT REPORT STATE CLEARINGHOUSE #2019011061

PROPOSED FINAL | OCTOBER 7, 2021

1.0	INTRODUCTION	
2.0	PROJECT DESCRIPTION	4
3.0	ENVIRONMENTAL ANALYSIS	4
4.0	COMPARISON OF ALTERNATIVES	22
5.0	OTHER CEQA CONSIDERATIONS	23
6.0	FINDINGS	23



PROPOSED FINAL ADDENDUM #2

TO THE PROGRAM ENVIRONMENTAL IMPACT REPORT STATE CLEARINGHOUSE #2019011061

PROPOSED FINAL | OCTOBER 7, 2021

scag.ca.gov/connect-socal scag.ca.gov/peir

CONNECT SOCAL

Proposed Final Addendum #2 to the Program Environmental Impact Report

1.0 INTRODUCTION

Southern California Association of Governments (SCAG) proposes to amend the 2020-2045 Regional Transportation Plan/Sustainable Communities Strategy ("RTP/SCS," "Connect SoCal" or "Plan"). The RTP is a long-range vision for regional transportation investments. Using growth forecasts and economic trends, the RTP considers the role of transportation relative to economic factors, environmental issues and quality-of-life goals, and provides an opportunity to identify transportation strategies today that address mobility needs for the future. The RTP is updated every four years to reflect changes in economic trends, state and federal requirements, progress made on projects, and adjustments for population and jobs. The SCS, pursuant to Senate Bill (SB) 375, integrates land use, transportation strategies, and transportation investments within the Plan.

The 2020 Connect SoCal Project List (hereafter referred to as "Project List") contains thousands of individual transportation projects that aim to improve the region's mobility and air quality, and revitalize the economy and includes, but is not limited to, highway improvements such as mixed flow lanes, interchanges, ramps, high occupancy vehicle (HOV) lanes, toll lanes, and arterials; transit improvements such as bus, bus rapid transit and various rail upgrades; high speed regional transport; and goods movement strategies. Although the Connect SoCal has a long-term time horizon under which projects are planned and proposed to be implemented, federal and state mandates ensure that the Plan is both flexible and responsive in the near term. Therefore, Connect SoCal is regarded as both a long-term regional transportation blueprint and as a dynamic planning tool subject to ongoing refinement and modification.

As the Lead Agency under the California Environmental Quality Act (CEQA, Cal. Pub. Res. Code Section 21000 et seq.), SCAG prepared the Final Connect SoCal Program Environmental Impact Report (PEIR) for the Connect SoCal Plan to

Packet Pg. 35

evaluate the potential environmental impacts associated with implementation of Connect SoCal and to identify practical and feasible mitigation measures.

The Connect SoCal PEIR focuses on a region-wide assessment of existing conditions and potential impacts as well as broad policy alternatives and program-wide mitigation measures (CEQA Guidelines Section 15168(b)(4)). Pursuant to Section 15152 of the CEQA Guidelines, subsequent environmental analyses for separate, but related, future projects may tier off the analysis contained in the Connect SoCal PEIR. The CEQA Guidelines do not require a Program EIR to specifically list all subsequent activities that may be within its scope. For large scale planning approvals (such as the RTP/SCS), where site-specific EIRs or negative declarations will subsequently be prepared for specific projects broadly identified within a Program EIR, the site-specific analysis can be deferred until the project level environmental document is prepared (Sections 15168 and 15152), provided deferral does not prevent adequate identification of significant effects of the planning approval at hand.

The Connect SoCal PEIR was certified on May 7, 2020 by the Regional Council (SCH No. 20199011061). SCAG prepared the Connect SoCal PEIR Addendum #1 (PEIR Addendum #1) to address technical refinements¹ to the growth forecast in relation to entitlements and to address two comment letters from the Center of Biological Diversity which were received after the public comment period on May 1, 2020 and May 6, 2020. Upon evaluation, SCAG found that technical refinements resulted in minimal impacts to Connect SoCal's performance results and the Plan would continue to achieve federal air quality conformity and meet the State's per-capita GHG reduction targets for 2020 and 2035. The Connect SoCal PEIR Addendum #1 was approved by the SCAG Regional Council on September 3, 2020, along with Connect SoCal (SCH No. 20199011061).

It is important to note that when the Connect SoCal PEIR is referenced in the environmental analysis of this document, it also includes all revisions that were part of the Connect SoCal PEIR Addendum #1.

Since the adoption of Connect SoCal, SCAG has received requests from several county transportation commissions to amend the Plan to reflect changes to project scopes, costs, and/or schedule for a number of transportation projects, as well as the addition of some new transportation projects contained therein (proposed Amendment #1 to the Connect SoCal, referred to herein as "Connect SoCal Amendment #1")

This PEIR Addendum #2 has been prepared by SCAG to assess potential environmental impacts of the proposed updates and revisions to the Project List included in Connect SoCal Amendment #1. This document is prepared as an addendum to the previously certified Connect SoCal PEIR and PEIR Addendum #1.

As described in more detail below, an addendum is appropriate because the modifications to the Project List would not result in either new significant environmental effects or substantial increase in the severity of previously identified significant effects and that the modifications would be consistent with the analysis, mitigation measures, alternatives, and Findings of Fact contained in the Connect SoCal PEIR and PEIR Addendum #1. Therefore, a Subsequent or Supplemental PEIR is not required and this addendum to the Connect SoCal PEIR is sufficient.

In summary, PEIR Addendum #2 serves as an informational document to inform decision-makers and the public of the potential environmental impacts of Connect SoCal Amendment #1 by analyzing the projects and programs on a broad regional scale, not at a site-specific level of analysis. This programmatic analysis shows that Connect SoCal Amendment #1 would not result in either new significant environmental effects or substantial increase in the severity of previously identified significant effects. Site specific analysis will occur as each project is defined and goes through individual project-level environmental review.

1.1 BASIS FOR THE ADDENDUM

When an EIR has been certified and the project is modified or otherwise changed after certification, additional CEQA review may be necessary. The key considerations in determining the need for the appropriate type of additional CEQA review are outlined in Section 21166 of the Public Resources Code (CEQA) and CEQA Guidelines Sections 15162, 15163 and 15164.

¹ For a summary of model rerun results and more information regarding Plan refinements for Addendum #1, please refer to the September 3, 2020, Regional Council staff report entitled: Final Connect SoCal Technical Refinements.

Specifically, CEQA Guidelines Section 15162(a) provides that a Subsequent EIR is not required unless the following occurs:

- Substantial changes are proposed in the project which will require major revisions of the previous EIR due to the involvement of new significant environmental effects or a substantial increase in the severity of previously identified significant effects;
- Substantial changes occur with respect to the circumstances under which the project is undertaken which will require major revisions of the previous EIR due to the involvement of new significant environmental effects or a substantial increase in the severity of previously identified significant effects;
- 3. New information of substantial importance, which was not known and could not have been known with the exercise of reasonable diligence, at the time the previous EIR was certified as complete, shows any of the following:
 - a. The project will have one or more significant effects not discussed in the previous EIR;
 - b. Significant effects previously examined will be substantially more severe than shown in the previous EIR;
 - c. Mitigation measures or alternatives previously found not to be feasible would in fact be feasible and would substantially reduce one or more significant effects of the project, but the project proponents decline to adopt the mitigation measure or alternative; or
 - d. Mitigation measures or alternatives which are considerably different from those analyzed in the previous EIR would substantially reduce one or more significant effects on the environment, but the project proponents decline to adopt the mitigation measure or alternative.

An Addendum to an EIR may be prepared by the Lead Agency that prepared the original EIR if some changes or additions are necessary, but none of the conditions have occurred requiring preparation of a Subsequent EIR (Section 15164(a)). An Addendum must include a brief explanation of the agency's decision not to prepare a Subsequent EIR and be supported by substantial evidence in the record as a whole (Section 15164(e)). The Addendum to the EIR need not be circulated for public

review but it may be included in or attached to the Final EIR (Section 15164(c)). The decision-making body must consider the Addendum to the EIR prior to making a decision on the project (15164(d)).

An addendum to the Connect SoCal PEIR is appropriate to address the proposed changes in the Connect SoCal Plan because the proposed updates and revisions do not meet the conditions of Section 15162(a) for preparation of a subsequent EIR. Neither the proposed new projects or changes to existing projects would result in 1) substantial changes to Connect SoCal which will require major revisions of the Connect SoCal PEIR; 2) substantial changes to the circumstances under which the Connect SoCal is being undertaken which will require major revisions in the Connect SoCal PEIR; or 3) new information of substantial importance showing significant effects not previously examined.

While the proposed changes to the Project List documented in Connect SoCal Amendment #1 may arguably represent "new information of substantial importance" at the local project-level, these changes are not substantial at the regional program-level as analyzed in the Connect SoCal PEIR. More specifically, the proposed changes to the Project List documented in Amendment #1 would not result in one or more significant effects (at the regional level) not discussed in the Connect SoCal PEIR, nor result in a substantial increase in the severity of previously identified significant effects disclosed in the Connect SoCal PEIR. Moreover, no changes to the mitigation measures or alternatives contained in the Connect SoCal PEIR are necessary or being proposed that could trigger additional review regarding such measures. Furthermore, as discussed in the Connect SoCal PEIR, the level of detail for individual projects on the Project List is generally insufficient to be able to analyze local effects. Such analysis is more appropriately undertaken in project-specific environmental documents prepared by the individual CEQA lead agencies proposing each project.

SCAG has assessed potential environmental effects of the proposed changes to the Project List, contained in the Connect SoCal Amendment #1, at the regional program-level, and finds that the additional and modified projects contained in PEIR Addendum #2 are consistent with the region-wide environmental impacts analysis, mitigation measures or alternatives, and Findings of Fact discussed in the previously certified Connect SoCal PEIR and PEIR Addendum #1, and do not result

in any of the conditions described in CEQA Guidelines Section 15162(a)(1)(2)(3). For these reasons, SCAG has elected to prepare an addendum to the Connect SoCal PEIR rather than a Subsequent or Supplemental EIR, and this PEIR Addendum #2 is prepared in accordance with CEQA Guidelines Section 15164.

1.2 PURPOSE AND SCOPE OF THE ADDENDUM TO THE PEIR

SCAG has prepared this Addendum #2 to the Connect SoCal PEIR to demonstrate that the proposed changes to the Connect SoCal Project List, contained in Connect SoCal Amendment #1, satisfies the requirements contained in Section 15164 of the CEQA Guidelines for the use of an Addendum to an EIR. The proposed changes to the Project List do not require the preparation of a Subsequent or Supplemental EIR pursuant to Sections 15162 and 15163, respectively, of the CEQA Guidelines due to the absence of new or substantially more adverse significant impacts than those analyzed in the certified EIR.

Addendum #2 to the Connect SoCal PEIR neither controls nor determines the ultimate decision for approval for Connect SoCal Amendment #1 and the proposed changes to the Project List contained therein. The information presented in this Addendum #2 to the Connect SoCal PEIR will be considered by SCAG's decision making body, the Regional Council, prior to deciding on the Connect SoCal Amendment #1.

2.0 PROJECT DESCRIPTION

A major component of Connect SoCal is the Project List, which includes thousands of individual transportation projects and programs that aim to improve the region's mobility and air quality, and to revitalize our economy. More specifically, the Connect SoCal includes approximately 2,500 projects with completion dates spread over a 25 year time period (through 2045).

As part of the RTP/SCS Connect SoCal process, SCAG solicited input from the region's six County Transportation Commissions (CTCs) regarding updates to their individual project lists. The types of changes reflected in the updated Project List include:

- Project is new and not currently included in the Project List;
- Connect SoCal Revisions in the Project List include:
 - Revised description;
 - Revised schedule; and/or
 - Change in total cost;
- Project is a duplicate and needs to be removed or combined with another project in the Project List;
- Project is no longer being pursued and the CTC has requested its removal from the Project List;

Connect SoCal Amendment #1 consists of 296 project modifications.² Specific changes include 149 project modifications to financially constrained RTP/SCS projects, 4 project modifications to financially unconstrained RTP/SCS projects, and 143 project modifications to short-term RTP projects. A total of 60 projects were added and 31 projects were removed due to project cancellation or duplicate entries.

With respect to financially constrained and unconstrained RTP/SCS projects and modifications to short-term RTP projects, 6 of the projects are within Imperial County, 111 of the projects are within Los Angeles County, 15 of the projects are within Orange County, 122 of the projects are within Riverside County, 38 of the projects are within San Bernardino County, 2 of the projects are within Ventura County, and 2 of the projects spread across multiple counties. (Project List available at: https://scag.ca.gov/post/draft-amendment-1).

3.0 ENVIRONMENTAL ANALYSIS

The changes described above to the Project List identified in Connect SoCal Amendment #1 would not result in a substantial change to the region-wide impacts programmatically analyzed in the Connect SoCal PEIR. The Connect SoCal PEIR

² The number of project modifications is greater than the total number of projects because a project may have had multiple modifications (e.g., a schedule change and cost revision).

broadly identifies several region-wide significant impacts that would result from the numerous transportation policies and projects encompassed by Connect SoCal.

The Connect SoCal PEIR presents analysis at the programmatic level of various types of projects, including both modifications to the existing system as well as new systems such as new highway and transit facilities, goods movement roadway facilities, rail corridors, flyovers, interchanges, and High-Speed Rail.

Although the new projects identified in the Connect SoCal Amendment #1 were not identified in the Connect SoCal PEIR, SCAG has assessed these additional projects at the programmatic level and finds that they are consistent with the scope, goals, and policies contained in the Connect SoCal and with the analysis and conclusions presented in the previously certified Connect SoCal PEIR. Modeling results indicate that modifications to the Project List resulted in an overall difference of less than one percent. Further, each project will be fully assessed at the project-level by the implementing agency in accordance with CEQA, National Environmental Policy Act (NEPA), and all applicable regulations.

No changes to the mitigation measures or alternatives contained in the Connect SoCal PEIR are necessary or proposed. SCAG has determined that the changes and additions identified above would result in impacts that would fall within the range of impacts already identified in the previously certified Connect SoCal PEIR and PEIR Addendum #1. Therefore, no substantial physical impacts to the environment beyond those already anticipated and documented in the Connect SoCal PEIR are anticipated to result from the changes and additions identified in the Connect SoCal Amendment #1.

The environmental analysis provided in this Addendum #2 describes the information that was considered in evaluating the questions contained in the Environmental Checklist of the State CEQA Guidelines, Appendix G, consistent with the Connect SoCal PEIR. Potential region-wide environmental impacts from the proposed project changes, documented in the Connect SoCal Amendment #1, as compared to those already identified in the Connect SoCal PEIR are summarized in **TABLE 3-1**, Summary of Impacts from Amendment #1.

TABLE 3-1 Summary of Impacts from Amendment #1

Impact	Compared to the Certified Connect SoCal PEIR
Aesthetics	Same; no new impacts
Agriculture and Forestry Resources	Same; no new impacts
Air Quality	Same; no new impacts
Biological Resources	Same; no new impacts
Cultural Resources	Same; no new impacts
Energy	Same; no new impacts
Geology and Soils	Same; no new impacts
Greenhouse Gas Emissions	Same; no new impacts
Hazards and Hazardous Materials	Same; no new impacts
Hydrology and Water Quality	Same; no new impacts
Land Use and Planning	Same; no new impacts
Mineral Resources	Same; no new impacts
Noise	Same; no new impacts
Population, Housing, and Employment	Same; no new impacts
Public Services	Same; no new impacts
Parks and Recreation	Same; no new impacts
Transportation, Traffic, and Safety	Same; no new impacts
Tribal Cultural Resources	Same; no new impacts
Utilities and Service Systems	Same; no new impacts
Wildfire	Same; no new impacts
Cumulative Impacts	Same; no new impacts
Comparison of Alternatives	Same; no new impacts
Other CEQA Considerations	Same; no new impacts

3.1 AESTHETICS

The proposed changes to the Project List, identified in the Connect SoCal Amendment #1, are not expected to result in any new or a substantial increase in the severity of significant impacts to aesthetics beyond those already described in the previously certified Connect SoCal PEIR and PEIR Addendum #1. The Connect SoCal PEIR identified potential significant impacts with respect to substantial adverse effects on a scenic vista, scenic resources, the existing visual character or quality of public views, and creating a new source of substantial light affecting day or nighttime views. Incorporation of mitigation measures identified in the Connect SoCal PEIR would alleviate significant impacts associated with aesthetics (see Connect SoCal PEIR pp. 3.1-26 – 3.1-42). The previous addendum to the Connect SoCal PEIR determined that changes to Connect SoCal would not result in new or substantially increased impacts with respect to aesthetics. Similarly, aesthetic impacts from the proposed projects included in this Addendum #2 would be expected to fall within the range of impacts previously identified in the Connect SoCal PEIR and addendum.

As noted in the PEIR, detailed project-level analysis, including project level mitigation measures, will be conducted by the implementing agency of each project.

The analysis in the certified Connect SoCal PEIR Aesthetics Section and previous addendum, adequately addresses the range of aesthetic impacts that could result from Connect SoCal Amendment #1 at the program level. Thus, incorporation of the proposed changes to the Project List, contained in the Connect SoCal Amendment #1, would not result in any new significant impacts to aesthetics, or a substantial increase in the severity of impacts to aesthetics beyond those programmatically addressed in the Connect SoCal PEIR and previous addendum.

3.2 AGRICULTURE AND FORESTRY RESOURCES

The proposed changes to the Project List, identified in the Connect SoCal Amendment #1, are not expected to result in any new or a substantial increase in the severity of significant impacts to agriculture and forestry resources beyond those already described in the previously certified Connect SoCal PEIR and PEIR Addendum #1. The Connect SoCal PEIR identified potential significant impacts

with respect to converting Prime Farmland, Unique Farmland, or Farmland of Statewide Importance (Farmland) to non-agricultural use; conflicting with existing zoning for agricultural use, a Williamson Act contract, forest land or timberland zoned Timberland Production; losing or converting forest land to non-forest use; and changing the existing environment resulting in conversion of Farmland to non-agricultural use or forest land to non-forest use. Incorporation of mitigation measures identified in the Connect SoCal PEIR would alleviate significant impacts associated with agricultural and forestry resources (see Connect SoCal PEIR pp. 3.2-21 – 3.1-33). The previous addendum to the Connect SoCal PEIR determined that changes to Connect SoCal would not result in new or substantially increased impacts with respect to agriculture and forestry resources. Similarly, agriculture and forestry resource impacts from the proposed projects included in this Addendum #2 would be expected to fall within the range of impacts previously identified in the Connect SoCal PEIR and addendum.

As noted in the PEIR, detailed project-level analysis, including project level mitigation measures, will be conducted by the implementing agency of each project.

The analysis in the Connect SoCal PEIR Agriculture and Forestry Resources Section and previous addendum adequately addresses the range of agricultural and forestry impacts that could result from Connect SoCal Amendment #1 at the program level. Thus, incorporation of the proposed changes to the Project List, contained in the Connect SoCal Amendment #1, would not result in any new significant impacts to agriculture and forestry resources, or a substantial increase in the severity of impacts to agriculture and forestry resources beyond those programmatically addressed in the Connect SoCal PEIR and previous addendum.

3.3 AIR QUALITY

The proposed changes to the Project List, identified in the Connect SoCal Amendment #1, are not expected to result in any new or a substantial increase in the severity of significant impacts to air quality beyond those already identified in the previously certified Connect SoCal PEIR and PEIR Addendum #1. The Connect SoCal PEIR identified that implementation of the Connect SoCal would result in less than significant impacts with respect to applicable air quality plans and other emissions, such as odors. However, the PEIR identified potential significant impacts

with respect to air quality standards violations; cumulative net increase of criteria pollutants for which the region is non-attainment under federal or state ambient air quality standards; and exposure of sensitive receptors to substantial pollutant concentrations. Incorporation of mitigation measures identified in the Connect SoCal PEIR would alleviate significant impacts associated with air quality (see Connect SoCal PEIR pp. 3.3-51 – 3.3-88). The previous addendum to the Connect SoCal PEIR determined that changes to Connect SoCal would not result in new or substantially increased impacts with respect to air quality.

As described in the Transportation Conformity Section of the Connect SoCal Amendment #1, the Plan would continue to meet the regional emissions and other tests set forth by the federal Transportation Conformity regulations, demonstrating the integrity of the State Implementation Plans prepared pursuant to the federal Clean Air Act for the non-attainment and maintenance areas in the SCAG region.

As shown in **TABLE 3-2**, On-Road Mobile-source Criteria Pollutant Emission By County – (2045) vs. Existing Conditions (2019) - Amendment #1, the Plan conditions (2045) and existing conditions (base year 2019) of the criteria pollutant emissions for the six counties in the SCAG region remain the same with the proposed changes to the Project List identified in the Connect SoCal Amendment #1. Therefore, no changes to analyses and air quality findings previously discussed in the certified Connect SoCal PEIR and previous addendum would occur.

As noted in the PEIR, detailed project-level analysis, including project level mitigation measures, will be conducted by the implementing agency of each project.

The analysis in the previously certified Connect SoCal PEIR Air Quality Section and PEIR Addendum #1 addresses the range of air quality impacts that could result from Connect SoCal Amendment #1 at the program level. Thus, incorporation of the proposed changes to the Project List, contained in the Connect SoCal Amendment #1, would not result in any new significant air quality impacts or a substantial increase in the severity of air quality impacts beyond those programmatically addressed in the Connect SoCal PEIR and previous addendum.

3.4 BIOLOGICAL RESOURCES

The proposed changes to the Project List, identified in the Connect SoCal

Amendment #1, are not expected to result in any new or a substantial increase in the severity of significant impacts to biological resources beyond those already identified in the previously certified Connect SoCal PEIR and PEIR Addendum #1. The Connect SoCal PEIR identified potential significant impacts with respect to species identified as a candidate, sensitive, or special status; riparian habitat or other sensitive natural community; State or Federally Protected Wetlands; the movement of native resident, migratory fish, wildlife species, corridors, or nursery sites; and local policies or ordinances protecting biological resources or approved habitat conservation plans. Incorporation of mitigation measures identified in the Connect SoCal PEIR would alleviate significant impacts associated with biological resources (see Connect SoCal PEIR pp. 3.4-61 – 3.4-102). The previous addendum to the Connect SoCal PEIR determined that changes to Connect SoCal would not result in new or substantially increased impacts with respect to biological resources. Similarly, biological resource impacts from the proposed projects included in this Addendum #2 would be expected to fall within the range of impacts previously identified in the Connect SoCal PEIR and addendum.

As noted in the PEIR, detailed project-level analysis, including project level mitigation measures, will be conducted by each implementing agency for each individual project.

The analysis in the certified Connect SoCal PEIR and previous addendum, adequately addresses the range of impacts that could result from Connect SoCal Amendment #1 at the program level. Thus, incorporation of the proposed changes to the Project List, contained in the Connect SoCal Amendment #1, would not result in any new significant impacts to biological resources, or a substantial increase in the severity of impacts to biological resources beyond those programmatically addressed in the Connect SoCal PEIR and previous addendum.

3.5 CULTURAL RESOURCES

The proposed changes to the Project List, identified in the Connect SoCal Amendment #1, are not expected to result in any new or a substantial increase in the severity of significant impacts to cultural resources beyond those already identified in the previously certified Connect SoCal PEIR and PEIR Addendum #1. The Connect SoCal PEIR identified potential significant impacts with respect to historical

TABLE 3-2 On-Road Mobile-Source Criteria Air Pollutant Emissions by County - Existing Condition (2019) vs Plan (2045) - Amendment #1

		(Tons/Day)								
	County	RC)G		NO _x		со	PM ₁₀	PM _{2.5}	so _x
		Summer	Annual	Summer	Annual	Winter	Winter	Annual	Annual	Annual
	Existing	3	3	6	6	7	19	0.5	0.2	0.0
lana a si a l	Plan	2	2	4	4	4	17	0.7	0.3	0.1
Imperial	Difference (Amendment #1)	-1	-1	-2	-2	-2	-2	0.3	0.1	0.0
	Previous Difference (PEIR)*	-1	-1	-2	-2	-2	-2	0.3	0.1	0.0
	Existing	52	50	88	95	93	397	14.2	6.3	1.1
Los America	Plan	22	21	33	35	34	146	13.9	5.7	0.8
Los Angeles	Difference (Amendment #1)	-30	-29	-55	-60	-59	-251	0.3	-0.6	-0.3
	Previous Difference (PEIR) *	-30	-29	-55	-60	-59	-251	0.3	-0.6	-0.3
	Existing	15	15	22	23	23	111	4.7	2.1	0.3
0,000	Plan	7	7	7	8	8	46	4.7	1.9	0.2
Orange	Difference (Amendment #1)	-8	-8	-14	-16	-15	-65	0.1	-0.1	-0.1
	Previous Difference (PEIR) *	-8	-8	-14	-16	-15	-65	0.1	-0.1	-0.1
	Existing	14	12	32	34	34	86	3.9	1.7	0.3
Riverside	Plan	7	6	12	13	13	40	4.7	1.9	0.3
Riverside	Difference (Amendment #1)	-7	-6	-20	-21	-21	-47	0.8	0.2	0.0
	Previous Difference (PEIR) *	-7	-6	-20	-21	-21	-47	0.8	0.2	0.0
	Existing	16	14	38	40	39	100	4.1	1.8	0.3
Con Downsydia	Plan	7	6	18	19	18	43	5.2	2.1	0.3
San Bernardino	Difference (Amendment #1)	-8	-7	-20	-21	-21	-57	1.1	0.3	0.0
	Previous Difference (PEIR) *	-8	-7	-20	-21	-21	-57	1.1	0.3	0.0
	Existing	4	4	6	7	7	30	1.1	0.5	0.1
Mantuura	Plan	1	1	2	2	2	10	1.2	0.5	0.1
Ventura	Difference (Amendment #1)	-3	-3	-4	-5	-5	-20	0.0	0.0	0.0
	Previous Difference (PEIR) *	-3	-3	-4	-5	-5	-20	0.0	0.0	0.0

SOURCE: SCAG Transportation Modeling, 2020 and 2021. NOTE: Calculations may be rounded. * PEIR calculations include the original Final PEIR and the PEIR Addendum #1

or archeological resources and the disturbance of human remains. Incorporation of mitigation measures identified in the Connect SoCal PEIR would alleviate significant impacts associated with cultural resources (see Connect SoCal PEIR pp. 3.5-33 – 3.5-42). The previous addendum to the Connect SoCal PEIR determined that changes to Connect SoCal would not result in new or substantially increased impacts with respect to cultural resources. Similarly, cultural resource impacts from the proposed projects included in this Addendum #2 would be expected to fall within the range of impacts previously identified in the Connect SoCal PEIR and addendum.

As noted in the PEIR, detailed project-level analysis, including project level mitigation measures, will be conducted by the implementing agency of each project.

The analysis in the certified Connect SoCal PEIR Cultural Resources Section and previous addendum, adequately addresses the range of cultural resource impacts that could result from Connect SoCal Amendment #1 at the program level. Thus, incorporation of the proposed changes to the Project List, contained in the Connect SoCal Amendment #1, would not result in any new significant impacts to cultural resources, or a substantial increase in the severity of impacts to cultural resources beyond those programmatically addressed in the Connect SoCal PEIR and previous addendum.

3.6 ENERGY

The proposed changes to the Project List, identified in the Connect SoCal Amendment #1, are not expected to result in any new or a substantial increase in the severity of significant impacts to energy beyond those already described in the previously certified Connect SoCal PEIR and PEIR Addendum #1. The Connect SoCal PEIR identified less than significant impacts with respect to wasteful, inefficient, or unnecessary consumption of energy resources and interference with state or local plan for renewable energy or energy efficiency (see Connect SoCal PEIR pp. 3.6-32 – 3.5-43). The previous addendum to the Connect SoCal PEIR determined that changes to Connect SoCal would not result in new or substantially increased impacts with respect to energy. Similarly, energy impacts from the proposed projects included in this Addendum #2 would be expected to fall within the range of impacts previously identified in the Connect SoCal PEIR and addendum.

As shown in **TABLE 3-3**, SCAG Region Estimated Transportation Fuel Consumption – Amendment #1), below, the estimated transportation fuel consumption for the SCAG region would remain similar to what was analyzed for the Connect SoCal, with a slight reduction to the estimated daily fuel consumption. The 20.3 percentage reduction of fuel used compared to existing conditions (base year 2019) would remain the same. As such, no new or substantial impacts would occur when compared to the previously certified Connect SoCal PEIR and previous addendum.

As noted in the PEIR, detailed project-level analysis, including project level mitigation measures, will be conducted by the implementing agency of each project.

The analysis in the certified Connect SoCal PEIR Energy Section and previous addendum, adequately addresses the range of energy impacts that could result from Connect SoCal Amendment #1 at the program level. Thus, incorporation of the

TABLE 3-3 SCAG Region Estimated Transportation Fuel Consumption – Amendment #1

	nsumed		
Year	Billion Gallons per Year	Thousand Gallons per Day	Percentage under Existing
2019	8.3	22,876	_
2045 Baseline	7.0	19,052	-16.7%
Amendment #1	6.7	18,239	-20.3%
PEIR*	6.7	18,241	-20.3%

SOURCE: SCAG Transportation Modeling, 2020 and 2021. NOTE: Calculations may be rounded.

^{*} PEIR calculations include the original Final PEIR and the PEIR Addendum #1

proposed changes to the Project List, contained in the Connect SoCal Amendment #1, would not result in any new significant impacts to energy, or a substantial increase in the severity of impacts to energy beyond those programmatically addressed in the Connect SoCal PEIR and previous addendum.

3.7 GEOLOGY AND SOILS

The proposed changes to the Project List, identified in the Connect SoCal Amendment #1, are not expected to result in any new or a substantial increase in the severity of significant impacts to geology and soils beyond those already identified in the previously certified Connect SoCal PEIR and PEIR Addendum #1. The Connect SoCal PEIR identified less than significant impacts with respect to the risk of loss, injury, or death involving: rupture of a known earthquake fault, seismic ground shaking or ground failure (including liquefaction and landslides); geologic units or soils that are unstable or expansive; or soils incapable of supporting the use of septic tanks or alternative wastewater disposal systems. The Connect SoCal PEIR identified potential significant impacts with respect to destruction of a unique paleontological resource or site geologic feature. Incorporation of mitigation measures identified in the Connect SoCal PEIR would alleviate significant impacts associated with geology and soils (see Connect SoCal PEIR pp. 3.7-31 – 3.7-51). The previous addendum to the Connect SoCal PEIR determined that changes to Connect SoCal would not result in new or substantially increased impacts with respect to geology and soils. Similarly, geology and soil impacts from the proposed projects included in this Addendum #2 would be expected to fall within the range of impacts previously identified in the Connect SoCal PEIR and addendum.

As noted in the PEIR, detailed project-level analysis, including project level mitigation measures, will be conducted by the implementing agency of each project.

The analysis in the certified Connect SoCal PEIR Geology and Soils Section and previous addendum, adequately addresses the range of geology and soil impacts that could result from Connect SoCal Amendment #1 at the program level. Thus, incorporation of the proposed changes to the Project List, contained in the Connect SoCal Amendment #1, would not result in any new significant impacts to geology and soils, or a substantial increase in the severity of impacts to geology and soils beyond those programmatically addressed in the Connect SoCal PEIR

and previous addendum.

3.8 GREENHOUSE GAS EMISSIONS

The proposed changes to the Project List, identified in the Connect SoCal Amendment #1, are not expected to result in any new or a substantial increase in the severity of significant impacts to greenhouse gas (GHG) emissions beyond those already identified in the Connect SoCal PEIR and PEIR Addendum #1. The Connect SoCal PEIR identifies two thresholds of significance with respect to GHG emissions: does the Plan (1) generate greenhouse gas emissions, either directly or indirectly, that may have a significant impact on the environment and (2) conflict with an applicable plan, policy, or regulation adopted for the purpose of reducing the emissions of greenhouse gases. The PEIR found that implementation of Connect SoCal would result in significant and unavoidable impacts for both thresholds, but the Plan complied with SB 375 as it would meet the GHG emissions reduction targets determined by the California Air Resources Board (CARB). Incorporation of mitigation measures identified in the Connect SoCal PEIR would alleviate significant impacts associated with GHG emissions (see Connect SoCal PEIR pp. 3.8-61 – 3.8-81). The previous addendum to the Connect SoCal PEIR determined that changes to Connect SoCal would not result in new or substantially increased impacts with respect to GHG emissions. Similarly, GHG emissions impacts from the proposed projects included in this Addendum #2 would be expected to fall within the range of impacts previously identified in the Connect SoCal PEIR and addendum.

Based on the analysis for the Connect SoCal PEIR, transportation emissions for this PEIR Addendum #2 include on-road mobile sources such as light and medium duty vehicles, heavy duty trucks, and buses (**TABLE 3-4**, Greenhouse Gas Emissions from On-Road Vehicles in the SCAG Region – Amendment #1) and off-road emission sources such as rail, aviation, and ocean going vessels (**TABLE 3-5**, Greenhouse Gas Emissions from Off-Road Vehicles in the SCAG Region – Amendment #1).

Similar to Connect SoCal, Connect SoCal Amendment #1 would result in approximately 63.4 million metric tons per year CO2e total GHG emissions from on-road vehicles and 10.1 million metric tons per year CO2e from off-road vehicles in 2045, as shown in **TABLE 3-5** and **TABLE 3-6**, below. According to **TABLE 3-6**, Greenhouse Gas Emissions from On-Road and Off-Road Sources in

TABLE 3-4 Greenhouse Gas Emissions from On-Road Vehicles in the SCAG Region (Million Metric Tons Per Year) - Amendment #1

	2019 Based Year			2045 (Plan)		
On-Road Vehicles	CO2	CH₄	N ₂₀	CO2	CH₄	N ₂₀
Light and Medium Duty Vehicles	59.46	0.002	0.0009	37.46	0.001	0.0002
Heavy Duty Trucks	15.47	0.000	0.002	24.13	0.001	0.001
Buses	1.50	0.001	0.0002	1.38	0.000	0.0000
On-Road Vehicles (Subtotal) in CO ₂	76.43	0.004	0.003	62.98	0.002	0.001
On-Road Vehicles (Subtotal) in CO _{2e} *	76.43	0.076	0.919	62.98	0.038	0.356
Total GHG Emissions from on-road vehicles in CO _{2e} (Amendment #1)		77.4			63.4	
Previous Total GHG Emissions from on-road vehicles in CO _{2e} (PEIR) **	77.4 63.4		63.4			

SOURCE: SCAG Transportation Modeling, 2020 and 2021. NOTE: Calculations may be rounded.

TABLE 3-5 Greenhouse Gas Emissions from Off-Road Vehicles in the SCAG Region (Million Metric Tons Per Year) - Amendment #1

~	2019 Based Year			2045 (Plan)		
Off-Road Vehicles	CO2	CH₄	N ₂₀	CO2	CH₄	N ₂₀
Rail	2.16	0.00	0.00	3.86	0.00	0.00
Aviation	3.15	0.00	0.00	1.97	0.00	0.00
Ocean-going Vessel	1.13	0.00	0.00	3.95	0.00	0.00
Other Transportaton Sources (Subtotal) in CO ₂	6.45	0.00	0.00	9.78	0.00	0.00
Other Transportation Sources (Subtotal) in CO _{2e} *	6.45	0.00	0.49	9.78	0.00	0.29
Total GHG Emissions from off-road vehicles in CO _{2e} (Amendment #1)		6.9			10.1	
Previous Total GHG Emissions from off-road vehicles in CO _{2e} (PEIR) **	6.9 10.1					

SOURCE: SCAG Transportation Modeling, 2020 and 2021. NOTE: Calculations may be rounded.

^{*}CO, was converted to CO, based on the Global Warming Potential (GWP): http://www.arb.ca.gov/cc/inventory/background/gwp.htm

^{**} PEIR calculations include the original Final PEIR and the PEIR Addendum #1

 $^{{^*}CO}_2 \ was\ converted\ to\ CO_{2e}\ based\ on\ the\ Global\ Warming\ Potential\ (GWP):\ http://www.arb.ca.gov/cc/inventory/background/gwp.htm$

^{**} PEIR calculations include the original Final PEIR and the PEIR Addendum #1

Packet Pg. 46

the Transportation Sector in the SCAG Region – Amendment #1, Connect SoCal Amendment #1 would result in the same 14.9 percent GHG emission reduction estimated for Connect SoCal when compared to the 2019 baseline. Therefore, the proposed changes from the Connect SoCal Amendment #1 project list would result in similar GHG emissions from on road and off road vehicles.

SB 375 requires CARB to develop regional GHG emission reduction targets for cars and light-duty trucks for 2020 and 2035 (compared to 2005 emissions) for each of the state MPOs on a per capita basis. Each MPO is required to prepare an SCS as part of the RTP in order to meet these GHG emissions reduction targets by aligning transportation, land use, and housing strategies with respect to SB 375. For SCAG, the targets are to reduce per capita GHG emissions by 8 percent below 2005 levels by 2020 and 19 percent below 2005 levels by 2035. Determining the per capita CO2 emissions requires modeling vehicle miles traveled (VMT) by passenger vehicles and light trucks that emit CO2 and dividing the number by the total population.

According to **TABLE 3-7**, SB 375 Analysis – Amendment #1, per capita CO2 emissions from cars and light duty trucks (only) from Connect SoCal Amendment #1 would remain at 21.3 pounds per day in 2020. Amendment #1 would result in no change to the Plan's 8 percent decrease in per capita CO2 emissions from 2005 to 2020

and would achieve the 8 percent emissions reduction target by 2020 for the region set by SB 375. By 2035, Addendum #2 projects 18.7 pounds per day for per capita CO2 emissions from cars and light-duty trucks (only), similar to the Plan's original projection of 18.8 pounds per day for per capita CO2 emissions. Like the Plan, this represents a 19 percent decrease in per capita CO2 emissions from 2005 to 2035. This 19 percent decrease would achieve the 19 percent emissions reduction target set by CARB for 2035. CARB has not set per capita GHG emission reduction targets for passenger vehicles for the Plan's horizon year (2045). However, due to the projects and policies proposed by SCAG to reduce GHG emissions through transit improvements, traffic congestion management, emerging technology, and active transportation, the Plan's GHG emission reduction trajectory is expected to meet more aggressive GHG emission reductions by 2045. Additionally, Connect SoCal Amendment #1 would not interfere with the reduction strategies provided in the SCS, including congestion pricing, mileage-based user fees, and coworking at strategic locations. By meeting the SB 375 targets for 2020 and 2035, implementation of Connect SoCal Amendment #1 would continue to achieve SB 375 per capita GHG reduction targets for the SCAG region.

Furthermore, Amendment #1 would result in the same GHG reduction trajectory

TABLE 3-6 Greenhouse Gas Emissions from On-Road and Off-Road Sources in the Transportation Sector in the SCAG Region - Amendment #1

	2019 Based Year	2045 (Plan)**
Total GHG Emissions from on-road vehicles in CO _{2e} *	77.4	63.4
Total GHG Emissions from other transportation sources in ${\rm CO}_{\rm 2e}$	6.9	10.1
All Transportation Sector (On-Road and Off-Road Vehicles) in CO _{2e}	84.4	73.4
Amendment #1 vs. 2019 Base Year	-14.	9%
PEIR** vs. 2019 Base Year	-14.	9%

SOURCE: SCAG Transportation Modeling, 2020 and 2021. NOTE: Calculations may be rounded.

Connect SoCal

^{*}CO, was converted to CO, based on the Global Warming Potential (GWP): http://www.arb.ca.gov/cc/inventory/background/gwp.htm

^{**} PEIR calculations include the original Final PEIR and the PEIR Addendum #1

as the original Plan and would not conflict with the State's long term GHG emission reduction goals.

As noted in the PEIR, detailed project-level analysis, including project level mitigation measures, will be conducted by the implementing agency of each project.

The analysis in the certified Connect SoCal PEIR Greenhouse Gas Emissions Section and previous addendum, adequately addresses the range of GHG emission impacts that could result from Connect SoCal Amendment #1 at the program level. Thus, incorporation of the proposed changes to the Project List, contained in the Connect SoCal Amendment #1, would not result in any new significant impacts to GHG emissions, or a substantial increase in the severity of impacts to GHG emissions beyond those programmatically addressed in the Connect SoCal PEIR and previous addendum.

TABLE 3-7 SB 375 Analysis - Amendment #1

	2005 (Baseline)	2020 (Plan)	2035 (Plan)
Resident population (per 1,000)	17,161	19,194	21,109
CO2 emissions (per 1,000 tons)	204.0*	204.5**	197.6***
Per capita emissions (pounds/day)	23.8	21.3	18.7
% difference from Amendment #1 (2020	-8%***		
% difference from Amendment #1 (2035	-19%****		
Previous % difference from Plan (2020) to I	-8%***		
Previous % difference from Plan (2035) to I	Baseline (2005)		-19%****

SOURCE: SCAG Transportation Modeling, 2020 and 2021. NOTE: Calculations may be rounded.

3.9 HAZARDS AND HAZARDOUS MATERIALS

The proposed changes to the Project List, identified in the Connect SoCal Amendment #1 are not expected to result in any new or a substantial increase in the severity of significant impacts to hazards and hazardous materials beyond those already identified in the previously certified Connect SoCal PEIR and PEIR Addendum #1. The Connect SoCal PEIR identified potential significant impacts with respect to the routine transport, use, or disposal of hazardous materials; reasonably foreseeable upset and accident conditions involving the release of hazardous materials; emission or handling hazardous materials within one-quarter mile of a school; be located on a hazardous materials site pursuant to Government Code Section 65962.5; result in a safety hazard or excessive noise for people residing or working within two miles of a public airport; interfere with an adopted emergency response plan or emergency evacuation plan; or expose people or structures to a significant risk of loss, injury or death involving wildland fires. Incorporation of mitigation measures identified in the Connect SoCal PEIR would alleviate significant impacts associated with hazards and hazardous materials (see Connect SoCal PEIR pp. 3.9-39 – 3.9-60). The previous addendum to the Connect SoCal PEIR determined that changes to Connect SoCal would not result in new or substantially increased impacts with respect to hazards and hazardous materials. Similarly, hazards and hazardous material impacts from the proposed projects included in this Addendum #2 would be expected to fall within the range of impacts previously identified in the Connect SoCal PEIR and addendum.

As noted in the PEIR, detailed project-level analysis, including project level mitigation measures, will be conducted by the implementing agency of each project.

The analysis in the certified Connect SoCal PEIR Hazards and Hazardous Materials Section and previous addendum, adequately addresses the range of hazard impacts that could result from Connect SoCal Amendment #1 at the program level. Thus, incorporation of the proposed changes to the Project List, contained in the Connect SoCal Amendment #1, would not result in any new significant impacts to hazards and hazardous materials, or a substantial increase in the severity of impacts to hazards and hazardous materials beyond those programmatically addressed in the Connect SoCal PEIR and previous addendum.

^{*} Based on EMFAC2007

^{**} Based on EMFAC2014

^{***} Included off-model adjustments for 2035

^{****} Included EMFAC Adjustment

3.10 HYDROLOGY AND WATER QUALITY

The proposed changes to the Project List, identified in the Connect SoCal Amendment #1, are not expected to result in any new or a substantial increase in the severity of significant impacts to hydrology and water quality beyond those already identified in the previously certified Connect SoCal PEIR and PEIR Addendum #1. The Connect SoCal PEIR identified potential significant impacts with respect to water quality standards waste discharge requirements, and groundwater quality; groundwater supplies or interfere substantially with groundwater recharge; existing drainage patterns of the area; runoff water that would exceed the capacity of existing or planned stormwater drainage systems or providing substantial additional sources of polluted runoff; risk of flood hazard, tsunami, or seiches; and conflict with a water quality control plan or sustainable groundwater management plan. Incorporation of mitigation measures identified in the Connect SoCal PEIR would alleviate significant impacts associated with hydrology and water quality (see Connect SoCal PEIR pp. 3.10-52 – 3.10-72). The previous addendum to the Connect SoCal PEIR determined that changes to Connect SoCal would not result in new or substantially increased impacts with respect to hydrology and water quality. Similarly, hydrology and water quality impacts from the proposed projects included in this Addendum #2 would be expected to fall within the range of impacts previously identified in the Connect SoCal PEIR and addendum.

As noted in the PEIR, detailed project-level analysis, including project level mitigation measures, will be conducted by the implementing agency of each project.

The analysis in the certified Connect SoCal PEIR Hydrology and Water Quality Section and previous addendum, adequately addresses the range of hydrology and water quality impacts that could result from Connect SoCal Amendment #1 at the program level. Thus, incorporation of the proposed changes to the Project List, contained in the Connect SoCal Amendment #1, would not result in any new significant impacts to hydrology and water quality, or a substantial increase in the severity of impacts to hydrology and water quality beyond those programmatically addressed in the Connect SoCal PEIR and previous addendum.

3.11 LAND USE AND PLANNING

The proposed changes to the Project List, identified in the Connect SoCal Amendment #1, are not expected to result in any new or a substantial increase in the severity of significant impacts to land use and planning beyond those already identified in the previously certified Connect SoCal PEIR and PEIR Addendum #1. The Connect SoCal PEIR identified potential significant impacts with respect to physically dividing an established community and land use plan, policy, or regulation adopted for the purpose of avoiding or mitigating an environmental effect. Incorporation of mitigation measures identified in the Connect SoCal PEIR would alleviate significant impacts associated with land use and planning (see Connect SoCal PEIR pp. 3.11-40 – 3.11-56). The previous addendum to the Connect SoCal PEIR determined that changes to Connect SoCal would not result in new or substantially increased impacts with respect to land use and planning. Similarly, land use and planning impacts from the proposed projects included in this Addendum #2 would be expected to fall within the range of impacts previously identified in the Connect SoCal PEIR and addendum.

As noted in the PEIR, detailed project-level analysis, including project level mitigation measures, will be conducted by the implementing agency of each project.

The analysis in the certified Connect SoCal PEIR Land Use and Planning Section and previous addendum, adequately addresses the range of impacts that could result from Connect SoCal Amendment #1 at the program level. Thus, incorporation of the proposed changes to the Project List, contained in the Connect SoCal Amendment #1, would not result in any new significant impacts to land use and planning, or a substantial increase in the severity of impacts to land use and planning beyond those programmatically addressed in the Connect SoCal PEIR and previous addendum.

3.12 MINERAL RESOURCES

The proposed changes to the Project List, identified in the Connect SoCal Amendment #1, are not expected to result in any new or a substantial increase in the severity of significant impacts to mineral resources beyond those already identified in the previously certified Connect SoCal PEIR and PEIR Addendum #1. The

Connect SoCal PEIR identified potential significant impacts with respect to the loss of availability of a known mineral resource that would be of value to the region and the residents of the state and the loss of availability of a locally important mineral resource recovery site delineated on a local general plan, specific plan or other land use plan. Incorporation of mitigation measures identified in the Connect SoCal PEIR would alleviate significant impacts associated with mineral resources (see Connect SoCal PEIR pp. 3.12-8 – 3.12-13). The previous addendum to the Connect SoCal PEIR determined that changes to Connect SoCal would not result in new or substantially increased impacts with respect to mineral resources. Similarly, mineral resource impacts from the proposed projects included in this Addendum #2 would be expected to fall within the range of impacts previously identified in the Connect SoCal PEIR and addendum.

As noted in the PEIR, detailed project-level analysis, including project level mitigation measures, will be conducted by the implementing agency of each project.

The analysis in the certified Connect SoCal PEIR Minerals Section and previous addendum, adequately addresses the range of mineral resource impacts that could result from Connect SoCal Amendment #1 at the program level. Thus, incorporation of the proposed changes to the Project List, contained in the Connect SoCal Amendment #1, would not result in any new significant impacts to mineral resources, or a substantial increase in the severity of impacts to mineral resources beyond those programmatically addressed in the Connect SoCal PEIR and previous addendum.

3.13 NOISE

The proposed changes to the Project List, identified in the Connect SoCal Amendment #1, are not expected to result in any new or a substantial increase in the severity of significant impacts to noise beyond those already identified in the previously certified Connect SoCal PEIR and PEIR Addendum #1. The Connect SoCal PEIR identified potential significant impacts with respect to ambient noise levels, groundborne vibration or noise levels, and exposure to excessive noise levels near airports. Incorporation of mitigation measures identified in the Connect SoCal PEIR would alleviate significant impacts associated with noise impacts (see Connect SoCal PEIR pp. 3.13-33 – 3.13-51). The previous addendum to the Connect SoCal PEIR

determined that changes to Connect SoCal would not result in new or substantially increased impacts with respect to noise. Similarly, noise impacts from the proposed projects included in this Addendum #2 would be expected to fall within the range of impacts previously identified in the Connect SoCal PEIR and addendum.

As noted in the PEIR, detailed project-level analysis, including project level mitigation measures, will be conducted by the implementing agency of each project.

The analysis in the certified Connect SoCal PEIR Noise Section and previous addendum, adequately addresses the range of noise impacts that could result from Connect SoCal Amendment #1 at the program level. Thus, incorporation of the proposed changes to the Project List, contained in the Connect SoCal Amendment #1, would not result in any new significant impacts to noise, or a substantial increase in the severity of impacts to noise beyond those programmatically addressed in the Connect SoCal PEIR and previous addendum.

3.14 POPULATION, HOUSING AND EMPLOYMENT

The proposed changes to the Project List, identified in the Connect SoCal Amendment #1, are not expected to result in any new or a substantial increase in the severity of significant impacts to population, housing, and employment beyond those already identified in the Connect SoCal PEIR and PEIR Addendum #1. The Connect SoCal PEIR identified potential significant impacts with respect to unplanned population growth and displacement of substantial numbers of existing people or housing. Incorporation of mitigation measures identified in the Connect SoCal PEIR would alleviate significant impacts associated with population, housing, and employment (see Connect SoCal PEIR pp. 3.14-21 – 3.14-31). The previous addendum to the Connect SoCal PEIR determined that changes to Connect SoCal would not result in new or substantially increased impacts with respect to population, housing, and employment. Similarly, population, housing, and employment impacts from the proposed projects included in this Addendum #2 would be expected to fall within the range of impacts previously identified in the Connect SoCal PEIR and addendum.

As noted in the PEIR, detailed project-level analysis, including project level mitigation measures, will be conducted by the implementing agency of each project.

The analysis in the certified Connect SoCal PEIR Population, Housing, and Employment Section and previous addendum, adequately addresses the range of population, housing, and employment impacts that could result from Connect SoCal Amendment #1 at the program level. Thus, incorporation of the proposed changes to the Project List, contained in the Connect SoCal Amendment #1, would not result in any new significant impacts or a substantial increase in the severity of impacts to population, housing, and employment beyond those programmatically addressed in the Connect SoCal PEIR and previous addendum.

3.15 PUBLIC SERVICES

The proposed changes to the Project List, identified in the Connect SoCal Amendment #1, are not expected to result in any new or a substantial increase in the severity of significant impacts to public services beyond those already identified in the Connect SoCal PEIR and PEIR Addendum #1. The Connect SoCal PEIR identified potential significant impacts with respect to fire, police, school, and library facilities and service ratios. Incorporation of mitigation measures identified in the Connect SoCal PEIR would alleviate significant impacts associated with public services (see Connect SoCal PEIR pp. 3.15.1-15 – 3.15.4-6). The previous addendum to the Connect SoCal PEIR determined that changes to Connect SoCal would not result in new or substantially increased impacts with respect to public services. Similarly, public service impacts from the proposed projects included in this Addendum #2 would be expected to fall within the range of impacts previously identified in the Connect SoCal PEIR and addendum.

As noted in the PEIR, detailed project-level analysis, including project level mitigation measures, will be conducted by the implementing agency of each project.

The analysis in the certified Connect SoCal PEIR Public Services Section and previous addendum, adequately addresses the range of public services impacts that could result from Connect SoCal Amendment #1 at the program level. Thus, incorporation of the proposed changes to the Project List, contained in the Connect SoCal Amendment #1, would not result in any new significant impacts to public services, or a substantial increase in the severity of impacts to public services beyond those programmatically addressed in the Connect SoCal PEIR and previous addendum.

3.16 RECREATION

The proposed changes to the Project List, identified in the Connect SoCal Amendment #1, are not expected to result in any new or a substantial increase in the severity of significant impacts to recreation beyond those already identified in the Connect SoCal PEIR and PEIR Addendum #1. The Connect SoCal PEIR identified potential significant impacts with respect to existing neighborhood and regional parks or other recreational facilities, park facilities, and service ratios. Incorporation of mitigation measures identified in the Connect SoCal PEIR would alleviate significant impacts associated with recreation (see Connect SoCal PEIR pp. 3.16-22 – 3.16-30). The previous addendum to the Connect SoCal PEIR determined that changes to Connect SoCal would not result in new or substantially increased impacts with respect to recreation. Similarly, recreation impacts from the proposed projects included in this Addendum #2 would be expected to fall within the range of impacts previously identified in the Connect SoCal PEIR and addendum.

As noted in the PEIR, detailed project-level analysis, including project level mitigation measures, will be conducted by the implementing agency of each project.

The analysis in the certified Connect SoCal PEIR Recreation Section and previous addendum, adequately addresses the range of recreation impacts that could result from Connect SoCal Amendment #1 at the program level. Thus, incorporation of the proposed changes to the Project List, contained in the Connect SoCal Amendment #1, would not result in any new significant impacts to recreation, or a substantial increase in the severity of impacts to recreation beyond those programmatically addressed in the Connect SoCal PEIR and previous addendum.

3.17 TRANSPORTATION, TRAFFIC, AND SAFETY

The proposed changes to the Project List, identified in the Connect SoCal Amendment #1, are not expected to result in any new or a substantial increase in the severity of significant impacts to transportation, traffic, and security beyond those already identified in the Connect SoCal PEIR and PEIR Addendum #1. The Connect SoCal PEIR utilized data from the Regional Travel Demand Model to present a regional analysis for the impacts of the Connect SoCal PEIR on transportation. The Connect SoCal PEIR identified potential significant impacts with respect to:

programs, plans, ordinances or policies addressing the circulation system; CEQA Guidelines section 15064.3(b) including per capita Vehicle Miles Traveled (VMT); hazards due to geometric design feature; inadequate emergency access; and emergency response or evacuation plans. Incorporation of mitigation measures identified in the Connect SoCal PEIR would alleviate significant impacts associated with transportation, traffic, and safety impacts (see Connect SoCal PEIR pp. 3.17-47 – 3.17-79). The previous addendum to the Connect SoCal PEIR determined that changes to Connect SoCal would not result in new or substantially increased impacts with respect to transportation, traffic, and safety. Similarly, transportation, traffic, and safety impacts from the proposed projects included in this Addendum #2 would be expected to fall within the range of impacts previously identified in the Connect SoCal PEIR and addendum.

As shown in **TABLE 3-8** Daily Vehicle Miles Traveled in 2019 and 2045 – Amendment #1 and **TABLE 3-9** VMT Per Capita by County – Amendment #1, Connect SoCal Amendment #1 would result in similar daily vehicle miles traveled and vehicle miles

traveled per capita throughout the SCAG region as previously disclosed in the PEIR. **TABLE 3-10** Total Daily Hours of Delay in 2019 and 2045 – Amendment #1 and **TABLE 3-11** Percentage of PM Peak Period Work Trips Completed within 45 Minutes – Amendment #1 indicate that there would be a slight increase in total hours of delay in 2045 and in the percentage of work trips of less than 45 minutes as a result of the Project List changes identified in the Connect SoCal Amendment #1. **TABLE 3-12** Percentage of Mode Share on Transit and Active Transportation – Amendment #1 indicates that minimal overall increase to the percentage of mode share on transit and active transportation would occur. As such, project changes are not expected to result in any new or substantial impacts when compared to the certified Connect SoCal PEIR and previous addendums. Therefore, no changes to analyses and transportation findings previously discussed in the certified Connect SoCal PEIR and previous addendum would occur.

As noted in the PEIR, detailed project-level analysis, including project level mitigation measures, will be conducted by the implementing agency of each project.

TABLE 3-8 Daily Vehicle Miles Traveled in 2019 and 2045 - Amendment #1

		In Thousands					
County	2019 Base Year	2045 No Project	2045 Plan				
Imperial	7,000	11,000	11,000				
Los Angeles	231,000	253,000	239,000				
Orange	79,000	85,000	83,000				
Riverside	61,000	80,000	77,000				
San Bernardino	63,000	85,000	81,000				
Ventura	19,000	21,000	20,000				
SCAG Total (Amendment #1)	460,000	536,000	511,000				
Previous SCAG Total (PEIR) *	460,000	536,000	511,000				

SOURCE: SCAG Transportation Modeling, 2020 and 2021. NOTE: Numbers are rounded to nearest thousand.

^{*} PEIR calculations include the original Final PEIR and the PEIR Addendum #1

TABLE 3-9 VMT Per Capita by County - Amendment #1

	Light/Medium	Duty Vehicles	All Vehicles		
County	2019	2045	2019	2045	
Imperial	29.69	32.36	35.01	40.95	
Los Angeles	21.47	19.22	22.77	20.85	
Orange	23.59	22.31	24.73	23.83	
Riverside	22.29	20.59	24.95	23.91	
San Bernardino	25.34	24.30	28.82	29.34	
Ventura	21.30	19.51	22.44	21.10	
Regional (Amendment #1)	22.45	20.72	24.18	23.09	
Regional (PEIR) *	22.45	20.72	24.18	23.10	

SOURCE: SCAG Transportation Modeling, 2020 and 2021. NOTE: Calculations may be rounded. * PEIR calculations include the original Final PEIR and the PEIR Addendum #1

Table 3-10 Total Daily Hours of Delay in 2019

County	2019 Base Year	2045 No Project	2045 Plan
Imperial	9,529	38,571	26,392
Los Angeles	1,685,849	2,048,956	1,588,653
Orange	438,551	546,434	393,755
Riverside	167,164	373,426	240,648
San Bernardino	151,356	320,519	198,871
Ventura	54,696	76,854	43,198
Regional (Amendment #1)	2,507,144	3,404,759	2,491,517
Regional (PEIR) *	2,507,144	3,404,759	2,478,305

SOURCE: SCAG Transportation Modeling, 2020 and 2021. NOTE: Calculations may be rounded.

* PEIR calculations include the original Final PEIR and the PEIR Addendum #1

TABLE 3-11 Percentage of PM Peak Period Work Trips Completed Within 45 MInutes - Amendment #1

County	2019 Base Year	2045 No Project	2045 Plan
AUTOS -SINGLE OCCUPANCY VEHICLES			
Imperial	93.54%	91.72%	91.24%
Los Angeles	79.50%	80.06%	86.01%
Orange	84.97%	86.08%	89.51%
Riverside	71.88%	73.97%	81.26%
San Bernardino	72.18%	74.67%	79.80%
Ventura	81.04%	83.49%	86.37%
Region	79.14%	80.09%	85.34%
AUTOS – HIGH OCCUPANCY VEHICLES			
Imperial	94.93%	92.13%	90.97%
Los Angeles	79.09%	78.09%	82.92%
Orange	85.89%	84.67%	88.78%
Riverside	71.00%	70.68%	79.72%
San Bernardino	73.76%	73.31%	80.11%
Ventura	83.70%	84.30%	88.38%
Region	79.45%	78.33%	83.76%
TRANSIT			
Imperial	66.67%	59.39%	65.19%
Los Angeles	43.62%	42.58%	44.48%
Orange	60.03%	62.18%	57.88%
Riverside	69.74%	69.88%	65.57%
San Bernardino	67.06%	68.58%	61.88%
Ventura	67.91%	63.13%	64.03%
Region (Amendment #1)	47.25%	46.68%	47.06%
Region (PEIR) *	47.25%	46.68%	47.04%

SOURCE: SCAG Transportation Modeling, 2020 and 2021. NOTE: Calculations may be rounded.

* PEIR calculations include the original Final PEIR and the PEIR Addendum #1

The analysis in the certified Connect SoCal PEIR Transportation, Traffic, and Safety Section and previous addendum, adequately addresses the range of GHG emission impacts that could result from Connect SoCal Amendment #1 at the program level. Thus, incorporation of the proposed changes to the Project List, contained in the Connect SoCal Amendment #1, would not result in any new significant impacts to transportation, or a substantial increase in the severity of impacts beyond those programmatically addressed in the Connect SoCal PEIR and previous addendum.

3.18 TRIBAL CULTURAL RESOURCES

The proposed changes to the Project List, identified in the Connect SoCal Amendment #1, are not expected to result in any new or a substantial increase in the severity of significant impacts to tribal resources beyond those already identified in the Connect SoCal PEIR and PEIR Addendum #1. The Connect SoCal PEIR identified potential significant impacts with respect to tribal cultural resources defined in Public Resources Code section 21074. SCAG met the requirements of AB 52 by performing the requisite tribal consultation as documented in Appendix 3.5

of the PEIR. Incorporation of mitigation measures identified in the Connect SoCal PEIR would alleviate significant impacts associated with tribal cultural resources (see Connect SoCal PEIR pp. 3.18-18 – 3.18-21). The previous addendum to the Connect SoCal PEIR determined that changes to Connect SoCal would not result in new or substantially increased impacts with respect to tribal cultural resources. Similarly, tribal cultural resource impacts from the proposed projects included in this Addendum #2 would be expected to fall within the range of impacts previously identified in the Connect SoCal PEIR and addendum.

As noted in the PEIR, detailed project-level analysis, including project level mitigation measures, will be conducted by the implementing agency of each project.

The analysis in the certified Connect SoCal PEIR Tribal Cultural Resources Section and previous addendum, adequately addresses the range of tribal cultural resource impacts that could result from Connect SoCal Amendment #1 at the program level. Thus, incorporation of the proposed changes to the Project List, contained in the Connect SoCal Amendment #1, would not result in any new significant

TABLE 3-12 Percentage of Mode Share on Transit and Active Transportation - Amendment #1

Mode Share	2019	2045 No Project	2045 Plan
Walk	7.8	7.7	8.6
Bike	1.4	1.6	2.1
Transit	2.0	2.4	3.8
Total (Amendment #1)	11.2	11.8	14.5
Previous Total (PEIR) *	11.2	11.8	14.4
Total (Original Plan)	14.0	14.4	18.9

SOURCE: SCAG Transportation Modeling, 2020 and 2021. NOTE: Calculations may be rounded.

^{*} PEIR calculations include the original Final PEIR and the PEIR Addendum #1

impacts, or a substantial increase in the severity of impacts to tribal cultural resources beyond those programmatically addressed in the Connect SoCal PEIR and previous addendum.

3.19 UTILITIES AND SERVICE SYSTEMS

The proposed changes to the Project List, identified in the Connect SoCal Amendment #1, are not expected to result in any new or a substantial increase in the severity of significant impacts to utilities and service systems beyond those already identified in the Connect SoCal PEIR and PEIR Addendum #1. The Connect SoCal PEIR identified potential significant impacts with respect to generating solid waste in excess of state or local standards or infrastructure capacity; nonattainment of solid waste reduction goals, or federal, state, and local management and reduction statutes and regulations; result in new or expanded wastewater treatment or storm drainage facilities or water facilities, which could

cause significant environmental effects; and inadequate wastewater or water supply capacity. Incorporation of mitigation measures identified in the Connect SoCal PEIR would alleviate significant impacts associated with utilities and service systems (see Connect SoCal PEIR pp. 3.19.1-12 – 3.19.3-25). The previous addendum to the Connect SoCal PEIR determined that changes to Connect SoCal would not result in new or substantially increased impacts with respect to utilities and service systems. Similarly, utilities and service systems impacts from the proposed projects included in this Addendum #2 would be expected to fall within the range of impacts previously identified in the Connect SoCal PEIR and addendum.

As indicated by **TABLE 3-13**, 2045 Plan Lane Miles by County (PM Peak Network) - Amendment #1 minimal changes to lane miles would occur as a result of the proposed changes to the Project List identified in the Connect SoCal Amendment #1 These changes are minor and would not substantially increase impervious surfaces.

As noted in the PEIR, detailed project-level analysis, including project level mitigation

TABLE 3-13 2045 Plan Lane Miles by County (PM Peak Network) - Amendment #1

County	Freeway (Mixed-Flow)	Toll*	Truck	Expressway/ Parkway	Principal Arterial	Minor Arterial	Collector	Freeway (HOV)	Ramp	Total (All Facilities)
Imperial	417	-	-	323	315	595	2,463	-	38	4,151
Los Angeles	4,801	354	153	6	8,462	9,066	6,957	380	946	31,125
Orange	1,424	565	16	4	3,844	3,104	1,088	244	379	10,666
Riverside	1,871	269	13	121	1,509	3,596	5,723	45	361	13,510
San Bernardino	2,604	279	55	256	2,075	4,665	6,796	138	350	17,217
Ventura	568	-	-	-	861	1,007	1,059	60	123	3,677
Total (Amendment #1)	11,684	1,467	237	710	17,066	22,033	24,086	866	2,197	80,346
Previous Total (PEIR) *	11,676	1,464	237	710	17,097	22,034	24,059	866	2,195	80,339

SOURCE: SCAG Transportation Modeling, 2020 and 2021. NOTE: Calculations may be rounded.

^{*} PEIR calculations include the original Final PEIR and the PEIR Addendum #1

measures, will be conducted by the implementing agency of each project.

The analysis in the certified Connect SoCal PEIR Utilities and Service Systems Section and previous addendum, adequately addresses the range of utility impacts that could result from Connect SoCal Amendment #1 at the program level. Thus, incorporation of the proposed changes to the Project List, contained in the Connect SoCal Amendment #1, would not result in any new significant impacts to utilities and service systems, or a substantial increase in the severity of impacts to utilities and service systems beyond those programmatically addressed in the Connect SoCal PEIR and previous addendum.

3.20 WILDFIRE

The proposed changes to the Project List, identified in the Connect SoCal Amendment #1, are not expected to result in any new or a substantial increase in the severity of significant impacts to wildfire beyond those already identified in the Connect SoCal PEIR and PEIR Addendum #1. The Connect SoCal PEIR identified potential significant impacts with respect to pollutant concentrations or the uncontrolled spread of a wildfire or a significant risk of loss, injury or death; the installation or maintenance of associated infrastructure that may exacerbate fire risks or impact the environment; and significant risks, including downslope or downstream flooding or landslides, as a result of runoff, post-fire slope stability, or drainage changes. Incorporation of mitigation measures identified in the Connect SoCal PEIR would alleviate significant impacts associated with wildfire (see Connect SoCal PEIR pp. 3.20-24 – 3.20-32). The previous addendum to the Connect SoCal PEIR determined that changes to Connect SoCal would not result in new or substantially increased impacts with respect to wildfire. Similarly, wildfire impacts from the proposed projects included in this Addendum #2 would be expected to fall within the range of impacts previously identified in the Connect SoCal PEIR and addendum.

As noted in the PEIR, detailed project-level analysis, including project level mitigation measures, will be conducted by the implementing agency of each project.

The analysis in the certified Connect SoCal PEIR Wildfire Section and previous addendum, adequately addresses the range of wildfire impacts that could result from Connect SoCal Amendment #1 at the program level. Thus, incorporation of the

proposed changes to the Project List, contained in the Connect SoCal Amendment #1, would not result in any new significant impacts, or a substantial increase in the severity of impacts to wildfire beyond those programmatically addressed in the Connect SoCal PEIR and previous addendum.

3.21 CUMULATIVE IMPACTS

The proposed changes to the Project List identified in the Connect SoCal Amendment #1 would not significantly change the scope of the discussion presented in the Cumulative Impacts Chapter of the Connect SoCal PEIR, which includes an assessment of programmatic level unavoidable cumulative impacts (see Connect SoCal PEIR pp. 3.21-1 – 3.21-14). Cumulative impacts from inclusion of the proposed changes to the Project List identified in the Connect SoCal Amendment #1 are reasonably covered by the cumulatively impacts previously discussed in the certified Connect SoCal PEIR.

At the programmatic level, any region-wide cumulative impacts from the proposed projects (as revised by the Connect SoCal Amendment #1) are expected to be approximately equivalent to those previously disclosed in the Connect SoCal PEIR. Overall, the proposed changes to the Project List presented in the Connect SoCal Amendment #1 are within the scope of the broad, programmatic-level region-wide impacts identified and disclosed in the Connect SoCal PEIR and previous PEIR Addendum #1. Thus, the Connect SoCal Amendment #1 would not be expected to result in any new cumulative impacts that have not been analyzed in the previous Connect SoCal PEIR and addendum, or cumulative impacts that are considerably different from or inconsistent with those already analyzed in the previous Connect SoCal PEIR and previous addendum.

4.0 COMPARISON OF ALTERNATIVES

The proposed changes to the Project List identified in the Connect SoCal Amendment #1 would not significantly change the comparison of alternatives in the Connect SoCal PEIR. Potential impacts from the proposed changes to the Project List are anticipated to be within the scope of the programmatic-level comparison among the alternatives already considered in the Connect SoCal PEIR:

1) No Project Alternative; 2) Existing Plans-Local Input Alternative; and 3) Intensified Land Use Alternative.

The Alternatives Chapter of the previously certified Connect SoCal PEIR adequately address the range of alternatives to the proposed projects at the programmatic level. As referenced in the previous addendum, no changes to the alternatives occurred as a result of PEIR Amendment #1. Incorporation of the proposed projects identified in the Connect SoCal Amendment #1 would not require comparison of any new alternatives or alternatives which are considerably different from or inconsistent with those already analyzed in the Connect SoCal PEIR. Therefore, no further comparison is required at the programmatic level.

5.0 OTHER CEQA CONSIDERATIONS

The proposed changes to the Project List identified in the Connect SoCal Amendment #1 would not significantly change the scope of the discussion presented in the Other CEQA Considerations Chapter of the Connect SoCal PEIR, which includes an assessment of growth inducing impacts, programmatic level unavoidable impacts, and irreversible impacts (see Connect SoCal PEIR pp. 5.0-1 – 5.0-12). Unavoidable and irreversible impacts from inclusion of the proposed changes to the Project List identified in the Connect SoCal Amendment #1 are reasonably covered by the unavoidable and irreversible impacts previously discussed in the certified Connect SoCal PEIR.

At the programmatic level, any region-wide growth inducing impacts from the proposed projects (as revised by the Connect SoCal Amendment #1) are expected to be approximately equivalent to those previously disclosed in the Connect SoCal PEIR. Overall, the proposed changes to the Project List presented in the Connect SoCal Amendment #1 are within the scope of the broad, programmatic-level region-wide impacts identified and disclosed in the Connect SoCal PEIR and previous PEIR Addendum #1. Thus, the Connect SoCal Amendment #1 would not be expected to result in any new CEQA impacts that have not been analyzed in the previous Connect SoCal PEIR and addendum, or any long-term impacts that are considerably different from or inconsistent with those already analyzed in the previous Connect SoCal PEIR and previous addendum.

6.0 FINDINGS

After completing a programmatic environmental assessment of the proposed changes described herein to the Project List and when compared to the previously certified Connect SoCal PEIR and PEIR Addendum #1, SCAG finds that the proposed changes identified in the Connect SoCal Amendment #1 would not result in either new significant environmental effects or a substantial increase in the severity of any previously identified significant effect. The proposed changes are not substantial changes on a regional level as those have already been adequately and appropriately analyzed in the Connect SoCal PEIR and previous addendum. The proposed changes to the Project List do not require revisions to the programmatic, region-wide analysis presented in the previously certified Connect SoCal PEIR and addendum.

Further, SCAG finds that the proposed changes to the Project List identified in the Connect SoCal Amendment #1 does not require any new mitigation measures or alternatives previously unidentified in the Connect SoCal PEIR, or significantly affect mitigation measures or alternatives already disclosed in the Connect SoCal PEIR. As such, SCAG has assessed the proposed changes to the Project List included in Connect SoCal Amendment #1 at the programmatic level and finds that inclusion of the proposed changes would be within the range of, and consistent with the findings of impacts analysis, mitigation measures, and alternatives contained in the Connect SoCal PEIR, as well as the Findings of Fact and Statement of Overriding Considerations made in connection with the Connect SoCal. Therefore, a Subsequent or Supplemental EIR is not required, and SCAG concludes that this Addendum to the previously certified Connect SoCal PEIR fulfills the requirements of CEQA.



MAIN OFFICE

900 Wilshire Blvd., Ste. 1700 Los Angeles, CA 90017 Tel: (213) 236-1800

REGIONAL OFFICES

IMPERIAL COUNTY

1405 North Imperial Ave., Ste.104 El Centro, CA 92243 Tel: (213) 236-1967

ORANGE COUNTY

OCTA Building 600 South Main St., Ste. 741 Orange, CA 92868 Tel: (213) 236-1997

RIVERSIDE COUNTY

3403 10th St., Ste. 805 Riverside, CA 92501 Tel: (951) 784-1513

SAN BERNARDINO COUNTY

1170 West 3rd St., Ste. 140 San Bernardino, CA 92410 Tel: (213) 236-1925

VENTURA COUNTY

4001 Mission Oaks Blvd., Ste. L Camarillo, CA 93012 Tel: (213) 236-1960



PROPOSED FINAL ADDENDUM #2

TO THE PROGRAM ENVIRONMENTAL IMPACT REPORT STATE CLEARINGHOUSE #2019011061

PROPOSED FINAL | OCTOBER 7, 2021

scag.ca.gov/connect-socal scag.ca.gov/peir



AGENDA ITEM 5 REPORT

Southern California Association of Governments
Remote Participation Only
October 7, 2021

To: Energy & Environment Committee (EEC)

EXECUTIVE DIRECTOR'S

APPROVAL

Transportation Committee (TC)

Regional Council (RC)

From: Rongsheng Luo, Acting Manager of Compliance and Performance Monit

(213) 236-1994, luo@scag.ca.gov

Subject: Transportation Conformity Determination of Proposed Final Connect

SoCal Amendment #1 and 2021 FTIP Consistency Amendment #21-05

RECOMMENDED ACTION FOR TC AND RC:

Receive and File

RECOMMENDED ACTION FOR EEC:

Recommend that the Regional Council adopt the transportation conformity determination of the Connect SoCal Amendment #1 and the 2021 Federal Transportation Improvement Program Consistency Amendment #21-05 at its November 4, 2021, meeting; and thereafter direct staff to submit it to the Federal Highway Administration and Federal Transit Administration for approval.

STRATEGIC PLAN:

This item supports the following Strategic Plan Goal 1: Produce innovative solutions that improve the quality of life for Southern Californians.

EXECUTIVE SUMMARY:

In response to requests from county transportation commissions (CTCs), SCAG has developed the Connect SoCal Amendment #1 and the 2021 FTIP Consistency Amendment #21-05 (collectively referred to herein as the "Amendments"). SCAG also has prepared the required transportation conformity analysis demonstrating that the Amendments meet all federal transportation conformity requirements. As recommended by the Energy and Environment Committee (EEC) and authorized by the Regional Council (RC), the Draft Transportation Conformity Analysis was released on July 1, 2021, for a 30-day public comment and review period as part of the Draft Amendments. Three comments were received and have been addressed as appropriate in the Proposed Final Amendments document. The Proposed Final Amendments continue to demonstrate positive transportation conformity. Staff is seeking recommendation from the EEC that the RC adopt the transportation conformity determination of the Proposed Final Amendments at its meeting on November 4, 2021. Following adoption by the RC, the



transportation conformity determination will be submitted to the Federal Highway Administration and the Federal Transit Administration (FHWA/FTA) for their final approval.

BACKGROUND:

The Connect SoCal (2020 RTP/SCS) was adopted by the RC on May 7, 2020, for federal transportation conformity purposes only. On June 5, 2020, the FHWA/FTA approved the final transportation conformity determination for the Connect SoCal.

On March 4, 2021, the RC adopted the 2021 FTIP including the associated transportation conformity analysis. On April 16, 2021, the FHWA/FTA approved the final transportation conformity determination of the 2021 FTIP.

Subsequently, as requested by CTCs, staff developed the Connect SoCal Amendment #1 and the 2021 FTIP Consistency Amendment #21-05. Specific changes include 296 project modifications and 60 new projects.

Under the U.S. Department of Transportation's metropolitan planning regulations and the U.S. Environmental Protection Agency's transportation conformity regulations, the Connect SoCal and 2021 FTIP Amendments need to pass four transportation conformity tests: regional emissions analysis, timely implementation of transportation control measures, financial constraint, and interagency consultation and public involvement.

Staff has performed the required transportation conformity analysis, and the analysis demonstrates conformity. As recommended by the EEC and authorized by the RC, the transportation conformity analysis was released for a 30-day public review and comment period on July 1, 2021, as part of the Draft Amendments document. One virtual public hearing was held on July 15, 2021. The Draft Amendments document including the associated conformity analysis was posted on SCAG's website. Notice of availability was posted in major county newspapers and libraries.

SCAG received a total of three separate communications containing three comments, none conformity-specific, on the amendments. All comments have been documented, responded to, and addressed as appropriate in the Proposed Final Connect SoCal and 2021 FTIP Amendments document.

The conformity analysis, details of the transportation programs and projects, and responses to comments are contained in the attached Proposed Final Amendments document.

The Transportation Committee is considering at its meeting today whether to recommend that the Regional Council adopt resolutions to approve the Connect SoCal Amendment #1 and the 2021 FTIP Consistency Amendment #21-05 in November.





Upon adoption by the Regional Council, the transportation conformity determination for the Final Connect SoCal and 2021 FTIP Amendments will be submitted to the FHWA/FTA for approval. Once approved by the federal agencies, the Connect SoCal and 2021 FTIP Amendments would allow the regional transportation projects to receive the necessary federal approvals and move forward towards implementation.

The Proposed Final Connect SoCal Amendment #1 and the 2021 FTIP Consistency Amendment including the associated transportation conformity analysis is accessible at: https://scag.ca.gov/post/proposed-final-amendment-1

FISCAL IMPACT:

Work associated with this item is included in the current FY 2021-22 Overall Work Program (22-025.0164.01: Air Quality Planning and Conformity).



AGENDA ITEM 6

REPORT

Southern California Association of Governments Remote Participation Only October 7, 2021

To: Energy & Environment Committee (EEC)

EXECUTIVE DIRECTOR'S

APPROVAL

Kome Aprise

Regional Council (RC)

From: Jason Greenspan, Manager of Sustainability

(213) 236-1859, greenspan@scag.ca.gov

Subject: SoCal Greenprint Update

RECOMMENDED ACTION FOR EEC:

Information Only - No Action Required

RECOMMENDED ACTION FOR RC:

Staff recommends that the Regional Council remove the pause on Greenprint implementation as directed on July 1, 2021, and direct staff to:

- 1. Proceed with developing the SoCal Greenprint as identified in Connect SoCal and its associated Program Environmental Impact Report (PEIR);
- 2. Include features in the SoCal Greenprint to convey limitations and foster its proper use, such as a disclosure statement and mandatory user acknowledgement feature;
- 3. Conduct an open advisory meeting for further review and revision of data layers;
- 4. Remove datasets for inclusion in the tool if they are not publicly available (i.e. layers are accessible for download online, or are downloadable via request and/or license to the author or custodian of the data);
- 5. Complete prospective user testing with at least ten stakeholders representing the diverse array of potential users to ensure that the tool is working and functional as developed with targeted audiences;
- 6. Engage in continued public outreach as described at the July 1, 2021 RC meeting; and
- 7. Return to the Regional Council and Energy & Environment Committee once prospective user testing is complete to demonstrate the tool and seek feedback prior to public launch.

STRATEGIC PLAN:

This item supports the following Strategic Plan Goal 3: Be the foremost data information hub for the region.



EXECUTIVE SUMMARY:

SCAG is in the process of developing the SoCal Greenprint tool as an optional, flexible, and open regional conservation-focused data and mapping tool for the six counties in the SCAG region. The SoCal Greenprint provides information to support integrated planning to advance Connect SoCal's housing, transportation and conservation goals; its development is also a program-wide mitigation measure in the Connect SoCal PEIR.

On July 1st, 2021, the Regional Council voted to pause implementation of the SoCal Greenprint for at least 30 days and to hold a public hearing for further discussion, thus permitting staff to engage in additional outreach with stakeholders to understand their concerns with implementing the tool. The October 7, 2021 Regional Council meeting includes a noticed public hearing, which along with the public hearing conducted on August 24th, 2021, ensures that SCAG staff meets and exceeds the direction from Regional Council.

The additional outreach pursued since July 1 (including a data survey, public hearing and one-on-one meetings with various stakeholders and stakeholder groups) has focused on better understanding concerns related to the data shared through the tool and the tool's operability. Data is divided into six themes: Agriculture & Working Lands, Biodiversity & Habitat, Built Environment, Environmental Justice, Equity and Inclusion, Vulnerabilities and Ecological Resilience, and Water Resources, with specific data sets identified within each theme to address the information needs of developers, local planners, infrastructure agencies, community-based organizations, and conservation professionals. The feedback on the data layers themselves, while largely supportive, has also included specific concern relating to data types and data sources that has helped SCAG identify several data sets to remove or for reconsideration to ensure alignment with the goals of the project. However, the majority of the input received has been general in nature, either in support or opposition to the project.

To address concerns raised by stakeholders expressing concern with the project or its scope (including concerns relating to the tool's impacts on housing production and local agency planning efforts), staff has outlined a series of actions in the recommendation that staff will pursue once the pause is lifted and as the tool is developed. These changes to the tool and its development process were informed by additional analysis of feedback received from stakeholders. Further, in response to concerns expressed by some stakeholders, SCAG received outside legal opinion of, Margaret M. Sohagi, Esq., the principal of The Sohagi Law Group, an expert in counseling public agencies on CEQA. Per the attached analysis (ATTACHMENT F), Ms. Sohagi concludes that "the Greenprint does not disrupt the traditional CEQA process in any way, nor does it interfere with a public agency's exercise of discretion when evaluating projects under CEQA. Specifically, the Greenprint is not, by itself, evidence of new information that would trigger additional CEQA review."

Staff is recommending the pause be lifted (along with those other actions contained in the recommendation) to allow for the completion of the Greenprint tool to support integrated



planning and project delivery that advances Connect SoCal's housing, transportation and conservation goals, while also meeting the program-wide mitigation measure requirements in the Connect SoCal PEIR.

This staff report provides background on the SoCal Greenprint, an overview of outreach conducted prior to and after the July 1st Regional Council vote; a summary of feedback received from stakeholders; SCAG's response to common stakeholder concerns; and proposed next steps to address stakeholder concerns. A comprehensive report in response to the Regional Council's July 1 direction and actions pursued is included as ATTACHMENT A (which includes, among other things, responses to a number of concerns expressed during the public outreach process), along with ATTACHMENTS B, C, D, E, F and G as referenced in this report.

BACKGROUND:

Project Purpose & Goals

Development of the SoCal Greenprint tool commenced in January 2020 to provide information that can help a wide-range of stakeholders including developers, local planners, infrastructure agencies, community-based organizations, and conservation professionals integrate the protection of natural and agricultural resources into land use and infrastructure plans. The goals of the project are to:

- Balance regional growth with the multiple challenges affecting Southern California such as drought, climate change, and habitat loss;
- Better prioritize lands for mitigation that have regional conservation benefits;
- Accommodate infrastructure development while protecting important natural resources;
- Address the lack of consistent, regional data and tools that can be used across sectors to assess land use decisions transparently and objectively; and
- Help guide conservation investments and communicate the multiple benefits of natural resources, agricultural lands, and urban greening to people and communities.

Once completed, the SoCal Greenprint can serve as an optional, flexible, and open regional conservation-focused data and mapping tool for the six counties in the SCAG region. It can also expedite project delivery and reduce uncertainty by identifying potential environmental issues early in project development, which can be especially beneficial for under-resourced local agencies.

The SoCal Greenprint advances Connect SoCal's specified goals to "promote conservation of natural and agricultural lands and restoration of habitats" and to balance the region's need for increased housing production with environmental protection. Development of the SoCal Greenprint is also required by mitigation measures of Connect SoCal's Program Environmental Impact Report (PEIR), which state that SCAG shall develop and use the Greenprint to identify priority conservation areas in support of advanced mitigation efforts in the region (SMM AG-2) and that new regional tools like the Greenprint will provide an easily accessible resource to help municipalities, conservation



groups, developers and researchers prioritize lands for conservation based on the best available scientific data (SMM BIO-2).

Importantly, these mitigation measures apply only to SCAG, and nothing in the PEIR supersedes existing regulations and policies of individual jurisdictions. Since SCAG has no authority to impose mitigation measures, mitigation measures to be implemented by local jurisdictions in their own processing of projects are subject to a lead agency's independent discretion as to whether measures are applicable to projects in their respective jurisdictions. Lead agencies are under no obligation to use measures identified in the PEIR. The determination of significance and identification of appropriate mitigation under the California Environmental Quality Act (CEQA) is solely the responsibility of the lead agency.

Scope of Work & Project Deliverables

In 2019 SCAG entered into a contract with The Nature Conservancy (TNC) to secure assistance in developing the SoCal Greenprint based on their extensive experience and expertise in developing Greenprints in California. They have been actively involved in helping staff achieve project objectives including engaging stakeholders; work plan development; identification of themes; existing dataset collection; data framework development; web-based tool development; and identification of next steps and resources.

Stakeholder engagement has been a key component of tool development since the project launched in 2020 and has featured several rounds of feedback and input from a diverse group of stakeholders in the fields of planning, land development, transportation, infrastructure, conservation, and community services organizations. The project's first year entailed extensive, targeted outreach to stakeholders to gain insight on the tool's potential key stakeholders, uses, main themes, and the most useful datasets to include. More than 60 organizations, representing every county in the SCAG region, have participated in the development process. Eighteen science advisors from regional universities, conservation entities, and museums have also provided guidance to ensure that the best available scientific data is utilized in the tool.

This input has helped inform the data identified for potential inclusion available to view in the Greenprint. In addition, all data sources must meet all the following criteria:

- Data must be publicly available, meaning that existing datasets are available online or can be accessed if requested and/or licensed;
- Data was vetted for inclusion by the SoCal Greenprint Scientific Advisors; and
- Data would support decision-making from the five key user groups identified through the planning process (planners, infrastructure agencies, developers, community-based organizations, and conservation organizations) based on suggestions and feedback from Science and Strategic Advisors.



Importantly, stakeholder engagement helped match user needs with data availability. For example, developers and builders indicated that it would be useful to understand where existing infrastructure such as utility lines are located to make it easier to understand where it would be more efficient and affordable to build new development. Other data additions made by stakeholder input include data from CalEnviroScreen that helps local leaders understand the relationship between socioeconomic factors and environmental hazards. For additional information on the SoCal Greenprint's data vetting process, please refer to **ATTACHMENT G**.

Each dataset will be used in the same way on the SoCal Greenprint platform to view data by one of several methods: (1) webmaps with individual/combined layers, (2) multi-benefit asset maps that combine data layers by theme, and (3) summary reports that explain data outputs for a user-generated area. Further explanation of each feature is described as follows:

- 1. An interactive webmap function will allow users to view any individual data layer on its own, or a combination of layers. Users turn on and turn off layers, or can adjust transparency based on what's important to them. These layers are already publicly available and downloadable from existing resources, either online or via request to the author or custodian of the data. The map merely permits users to aggregate these available data sets in a customizable and easy to use fashion. Layers will be shown in their native versions, and will not be altered;
- 2. Multi-benefit asset maps combine data layers along a common theme, and are used for visualization purposes. The application of this data is flexible and priorities are user driven, as users can toggle transparencies to see how benefits within that data theme vary by area based on what's important to them. This enables users to view data based on their unique needs and perspectives; and
- 3. Users can access summary reports for an area by drawing boundaries in the application or adding a shapefile with boundaries. The tool will generate reports summarizing underlying data elements in the area, and users can compare two areas side-by-side if desired. Summary reports and the underlying data will be available for download.

Beyond sorting data sets into relevant themes (Agriculture & Working Lands, Biodiversity & Habitat, Built Environment, Environmental Justice, Equity and Inclusion, Vulnerabilities and Ecological Resilience, and Water Resources), there is no separate or special use for individual datasets and the "use" of the data to populate the maps or summary reports will be based on users' selections.

Regional Council Direction, Staff Activities and Findings

On July 1st, 2021 the Regional Council voted to pause implementation on the SoCal Greenprint for at least 30 days and to hold a public hearing at a future date for further discussion, permitting staff to engage in further outreach with stakeholders. In adherence to the Regional Council's direction, SCAG staff and the project consultant, TNC, have continued to engage stakeholders and have solicited feedback on the tool as well as the proposed datasets in multiple formats – principally,



through a stakeholder survey on the proposed data layer list, a public hearing on the tool, and oneon-one meetings with various stakeholder groups expressing concern and/or support for implementation of the tool.

Stakeholder Survey

On July 19, the SoCal Greenprint's Proposed Data Layer List (ATTACHMENT C) list was posted online, and stakeholders were invited to provide feedback on specific data layers through a survey. This data listing currently provides background information on the proposed individual data layers that draw from diverse sources, including public agencies, universities, non-profit organizations, amongst others. Data is divided into six themes: Agriculture & Working Lands, Biodiversity & Habitat, Built Environment, Environmental Justice, Equity and Inclusion, Vulnerabilities and Ecological Resilience, and Water Resources.

The survey was distributed widely and made publicly available between July 19 and August 13, 2021. SCAG sent the survey to more than 4,200 people, including all SoCal Greenprint advisors, city managers, clerks, council members, mayors, planning directors, planning staff, public works directors, representatives from the building industry, business councils, chambers of commerce, and others. The survey was also published on SCAG's website for any stakeholder or member of the public to access. Results of the survey show that:

- Thirty-three respondents submitted the survey. Users could comment on one or more layers, with 69 survey comments addressing 45 different data layers;
- Feedback on the data layers was generally positive: 75% of comments were supportive of
 the data layer(s), 13% offered suggestions to improve data layer(s) or consider additional
 data, 3% expressed a concern over the data layer(s), and no comments through the survey
 requested exclusion of specific data layer(s). Letters provided in lieu of the survey before
 the deadline identified less than five data layers with potential issues;
- When asked for feedback on concerns about the goal of the SoCal Greenprint, 53% of respondents reported no concerns about the goal and no respondents reported concerns. However, 12% of respondents expressed concerns over pausing or not completing the project and 18% of respondents expressed other concerns; and,
- When asked for feedback on general concerns about the SoCal Greenprint, 47% of respondents expressed concern over pausing or not completing the project, 27% expressed concern over the data content, 13% expressed other concern, and 13% expressed no concern.

Some stakeholders opted to provide written feedback on data layers independent of the survey. These letters frequently requested that data and layers generated by universities and non-profit entities be removed from the tool. A request was also made for the tool's function to be narrowed so that it would apply only to lands designated for open space or agricultural uses in local general



plans, and exclude lands where transportation projects have been included in Connect SoCal. Analysis and response to these concerns, along with a number of others identified below, is included in **ATTACHMENT A.**

August 24th Public Hearing

SCAG held the first of two planned public hearings on August 24th, 2021 from 4pm to 6pm. After a presentation on the SoCal Greenprint from SCAG Staff, stakeholders had the opportunity to provide verbal comments. Written comments were also accepted from July 28th through the close of the hearing. A recording of the hearing can be found on the SCAG website, and written comments can be found in **ATTACHMENT B**.

A total of 34 speakers participated in the public hearing. An equal number of comments expressed support for the project to those who expressed concerns. Specifically:

- 41% expressed support;
- 41% expressed concerns;
- 9% expressed support and concerns; and
- 9% had general feedback or questions

Additionally, a total of 39 comment letters were received. Of the 39 letters, there were 35 unique respondents/letters. A significant majority of the comment letters received were supportive of the project.

- Of the 35 letters, 74% of letters were supportive and 26% expressed concerns;
- Most letters did not address specific data layers and provided more general comments and/or concerns; and
- Of the 35 letters, 17% of letters addressed specific data layers and 2 letters requested including additional data layers.

Common general concerns included:

- Broken or inaccessible links to background information on the data layers, which were subsequently repaired and reposted by SCAG on September 14, 2021;
- Inclusion of non-governmental data sets;
- Data credibility and transparency;
- Process challenges such as CEQA litigation;
- Perceived conflicts with other regional development goals; and,
- Exclusion or inclusion of certain data.

Common general comments included: support for the inclusion of an equity section and data; reiteration of the SoCal Greenprint's goals and expectations; expected housing and transportation service needs; support to advance sustainable development and conservation amid environmental challenges (e.g., climate change); and the importance of including data on essential infrastructure, natural resources, and climate change impacts.



Stakeholder Meetings

SCAG staff made presentations on the SoCal Greenprint to the Technical Working Group (TWG) on July 15 and September 30, and hosted a special hour-long workshop for TWG members on July 29. At this workshop, participants were given an in-depth overview of the data and technical aspects of the tool and had an extended question and answer period with SCAG and TNC staff. SCAG staff also made a presentation on the SoCal Greenprint to the Global Land Use & Economic (GLUE) Council meeting on August 9, and included the topic on their October 4 meeting agenda. Members were invited to provide feedback.

SCAG staff and leadership have also been engaging in one-on-one meetings with stakeholders. On August 16, SCAG's Board Officers and staff met with representatives from the building industry, with a follow-up meeting on September 13. Building industry representatives expressed concerns about moving forward the Greenprint without reevaluating several of its proposed data layers and expressed concern in having the tool include lands designated for open space or agricultural uses in local general plans, and exclude lands where transportation projects have been included in Connect SoCal. On August 18, SCAG's Board Officers and staff met with representatives of environmental and architecture organizations, who emphasized the importance of removing the current pause on tool implementation and developing the Greenprint as identified in Connect SoCal and the PEIR.

TNC and SCAG staff have also met with stakeholders who responded to the survey to address any questions about the Proposed Data List and listen to comments and concerns about proposed data layers.

Proposed Next Steps in Response to Stakeholder Concerns

Staff is recommending the pause be lifted to allow the project team to pursue a series of activities in response to stakeholder concerns and complete the Greenprint tool, as further described below and contained in the staff recommendation:

Removal of Certain Data Layers

As previously noted, the complete list of proposed data layers has been made publicly available and SCAG collected feedback via survey on the inclusion of individual layers (ATTACHMENT C & D). The Proposed Data Layer List is not final, and SCAG staff is actively evaluating stakeholder comments and concerns about specific data sets. SCAG will consider removal or replacement of certain data layers with alternative datasets based on the recommendations and concerns raised by stakeholders. Ultimately, SCAG staff, in consultation with the SoCal Greenprint's Scientific and Strategic Advisory Committees, will determine which proposed data layers will be available in the Greenprint tool.

After hearing concerns from stakeholders and applying data vetting criteria, SCAG staff have decided to remove the Antelope Valley Regional Conservation Investment Strategy (AVRCIS) Cores



and Linkages dataset from consideration for the final list of data layers. This decision was made since the AVRCIS has not received approval from the California Department of Fish and Wildlife.

It is important to emphasize that over 50 data sets were removed from consideration prior to the release of the Proposed Data Layer List for a number of reasons, including but not limited to:

- Datasets did not meet the criteria listed above;
- Advisors noted concerns about limitations or incompleteness of the data; and
- Data elements could be replaced with a similar, but superior dataset

The full list of data sets removed from consideration for the Proposed Data Layer list can be found in **ATTACHMENT E**.

Expanded Stakeholder Engagement & User Testing

After revising the Proposed Data Layer List according to stakeholder feedback, SCAG staff will present the revised list to the Technical Working Group (TWG) for further consultation on revisions to data layers for inclusion in the tool. The Charter for the Technical Working Group can be found on SCAG's webpage at https://scag.ca.gov/technical-working-group. After receiving feedback from the TWG, SCAG will make recommendations for layer adjustments and subsequently seek feedback from project stakeholders and Scientific Advisors at an open project Advisory Committee meeting. From there, SCAG staff will determine the final list of data layers to include in the SoCal Greenprint.

SCAG will then conduct User Acceptance Testing (UAT), specifically live application beta testing, where at least 10 targeted stakeholders will test a draft version of the tool to identify any issues with functionality before it is completed and publicly launched. Included in the SoCal Greenprint's Scope of Work, User Acceptance Testing (UAT) is an important process necessary to draft the tool and engage with stakeholders on its refinement.

Development and Inclusion of Disclosure and User Acknowledgment Language

To emphasize to users that the SoCal Greenprint is a non-regulatory tool with no legal effect on land-use decisions made by local agencies or property owners, some stakeholders requested that SCAG include disclosure language in the tool. The final, publicly available version of the tool will include a pop-up screen displaying disclosure language. Prior to using the tool, users will be required to click an "I understand/acknowledge" box.

Recommendation

To ensure these activities can be completed, staff is recommending that Regional Council remove the pause on Greenprint implementation. Staff will then return to the Regional Council and Energy & Environment Committee once prospective user testing is complete to demonstrate the tool and seek feedback prior to public launch. Thereafter, regular updates will be provided to the Energy and Environment Committee.



FISCAL IMPACT:

This project is funded in SCAG's Fiscal Year 2021-2022 Overall Work Program under 290-4862.01 and 290-4862.02.

ATTACHMENT(S):

- 1. ATTACHMENT A SoCal Greenprint Background and Analysis Report
- 2. ATTACHMENT B Written Comments from the August 24, 2021 Public Hearing
- 3. ATTACHMENT C SoCal Greenprint Proposed Data Layer List
- 4. ATTACHMENT D Proposed Data Layers Survey Results
- 5. ATTACHMENT E Datasets removed prior to posting of Proposed Data Layer List
- 6. ATTACHMENT F Correspondence from Margaret Sohagi, Esq regarding CEQA
- 7. ATTACHMENT G SoCal Greenprint Data Vetting Process
- 8. PowerPoint Presentation SoCal Greenprint Hearing

ATTACHMENT A

SoCal Greenprint Background and Analysis Report Related to July 1, 2021 Board Directive

Report Contents:

1. REGIONAL POLICY FOUNDATION

- 1a. Connect SoCal and the Sustainable Communities Strategy (SCS)
- 1b. Natural and Farm Lands Conservation and Climate Resolution 21-628-1
- Connect SoCal's PEIR

2. **SOCAL GREENPRINT PURPOSE AND SCOPE**

3. STAKEHOLDER OUTREACH PRIOR TO JULY 2021

4. REGIONAL COUNCIL ACTION RECAP AND SUBSEQUENT ACTIVITIES

- 4a. Proposed Data Layer List and Survey
- 4b. August 24th Public Hearing
- 4c. Stakeholder Meetings

5. **SCAG RESPONSE TO COMMENTS**

- 5a. Is the SoCal Greenprint a plan that will dictate local land use decisions?
- 5b. Will local jurisdictions need to align data used in general plans and environmental assessments with the SoCal Greenprint?
- 5c. There is concern that some of the data sources in SoCal Greenprint do not just identify data, but simply propose a best management practice, as a future course of action.
- 5d. Why are non-governmental data layers generated by non-governmental organizations and universities included? Are layers from these non-governmental institutions vetted?
- 5e. Will SoCal Greenprint be used or referenced by SCAG as part of the Intergovernmental Review Program (IGR)?
- 5f. Are locally-approved General Plans included in the SoCal Greenprint?
- 5g. How will datasets be used in the tool?
- 5h. Planned High Quality Transit Areas (HQTAs) for year 2045 should be removed and the 2016 base year data should be utilized in its place.
- 5i. Links to datasets are not working on the proposed data list that was posted online.
- 5j. Is this project being rushed? What is the project schedule and delivery timeline?
- 5k. Why was The Nature Conservancy Chosen as a Consultant for this Project? Since they purchase and manage conservation easements, is there a conflict of interest?
- 5l. What are the SoCal Greenprint related Connect SoCal PEIR Mitigation Measures and what are SCAG's required actions?
- 5m. Pertinence of California Environmental Quality Act (CEQA)
- 5n. Data Vetting Criteria
- 5o. Data Citation Requirements

6. PROPOSED NEXT STEPS TO ADDRESS STAKEHOLDER CONCERNS

- 6a. Removal and/or replacement of certain data layers
- 6b. Consultation with SCAG's Technical Working Group
- 6c. Advisory Committee Meeting for final Data Layer List Review
- 6d. User Acceptance Testing
- 6e. Development and Inclusion of Disclosure language
- 6f. Regular updates to SCAG Energy and Environment Committee
- 6g. Staff Recommended Action

Note: This Background and Analysis Report refers to, and incorporates, Attachments B, C, D, E, F and G as included in the associated Regional Council staff report prepared for October 7, 2021. This report is a part of and incorporated into the staff report by this reference.

1. REGIONAL POLICY FOUNDATION

1a. Connect SoCal and the Sustainable Communities Strategy (SCS)

Development and deployment of the SoCal Greenprint tool is part of SCAG's comprehensive efforts to provide cities, counties and transportation agencies with the best available scientific information and tools needed to implement the vision outlined in Connect SoCal, namely to advance the region's economic vitality, improve mobility options, and grow in a sustainable way that builds healthy and vibrant communities. The tool is intended to advance Connect SoCal's specified goal to "promote conservation of natural and agricultural lands and restoration of habitats." It also is meant to balance Connect SoCal's housing production strategies with the conservation of natural and agricultural lands as well as the restoration of habitats, and support strategies to preserve existing affordable housing and avert displacement.²

Connect SoCal includes specific strategies to support implementing the region's adopted Sustainable Communities Strategy (SCS). Several strategies are directly tied to supporting related greenhouse gas (GHG) reductions while others support the broader plan goals. The SoCal Greenprint tool can provide important information to help implement several "Green Region" SCS strategies including:

- Support development of local climate adaptation and hazard mitigation plans, as well as project implementation that improves community resiliency to climate change and natural hazards;
- Support local policies for renewable energy production, reduction of urban heat islands and carbon sequestration;
- Integrate local food production into the regional landscape;
- Promote more resource efficient development focused on conservation, recycling and reclamation;
- Preserve, enhance and restore regional wildlife connectivity;
- Reduce consumption of resource areas, including agricultural land; and
- Identify ways to improve access to public park space.³

1b. Natural and Farm Lands Conservation and Climate Resolution 21-628-1

Connect SoCal includes a Natural and Farm Lands Conservation Technical Report that outlines an integrated land use and conservation planning approach that seeks to protect the environment and reduce GHG emissions while meeting the needs of current and future populations. Specific next steps are included to support further development of a regional conservation strategy, including the development of a regional greenprint to provide "the best available scientific data and scenario visualizations to help cities, counties and transportation agencies make better land use and transportation infrastructure decisions and conserve natural and farm lands." Moreover, Resolution 21-628-1, which was adopted unanimously by the Regional Council on January 7, 2021, affirmed a climate emergency in the SCAG region

¹ Connect SoCal p. 9

² Connect SoCal p. 153

³ Connect SoCal p. 50

⁴ Connect SoCal Natural and Farm Lands Conservation Technical Report p. 22

and emphasized the SoCal Greenprint as a tool to highlight the benefits of natural lands, waters and agricultural lands, including access to parks and trails, habitat protection and connectivity, food production and increased resilience to climate change.

1c. Connect SoCal's PEIR

Development of the SoCal Greenprint fulfills required mitigation measures of Connect SoCal's Program Environmental Impact Report (PEIR), which state that SCAG shall develop and use the Greenprint to identify priority conservation areas in support of advanced mitigation efforts in the region (SMM AG-2) and that new regional tools like the Greenprint will provide an easily accessible resource to help municipalities, conservation groups, developers and researchers prioritize lands for conservation based on the best available scientific data (SMM BIO-2). Please refer to section 5I for additional information and language reflected in these measures. Importantly, this mitigation measure applies only to SCAG, and nothing in the PEIR supersedes existing regulations and policies of individual jurisdictions. Since SCAG has no authority to impose mitigation measures on other jurisdictions, mitigation measures to be implemented by local jurisdictions in their own processing of projects are subject to a lead agency's independent discretion as to whether measures are applicable to projects in their respective jurisdictions. Lead agencies are under no obligation, legal or otherwise, to use measures identified in the PEIR. The determination of significance and identification of appropriate mitigation under the California Environmental Quality Act (CEQA) is solely the responsibility of the lead agency.

2. SOCAL GREENPRINT PURPOSE AND SCOPE

The SoCal Greenprint will be an optional, flexible, and open regional conservation-focused data tool for the six counties in the SCAG region. It will allow users to convert more than 100 existing data sources into interactive maps and summary reports, making it easier to understand how to integrate nature into future planning and development at a user's discretion. The SoCal Greenprint tool itself will not be a policy document, report, plan, or manual and has not regulatory effect on any jurisdiction. Examples of the data that will be available to inform interactive maps and summary reports generated by user-derived priorities include locations of groundwater sources, wildlife corridors, areas at risk of experiencing wildfires, and places that will experience extreme temperatures threatening public health. Each map and summary report will include a thorough explanation of what the data is conveying, how the data was generated, data sourcing, and context for how the information may be used to integrate nature into project planning. For example, a data layer that highlights where groundwater sources are located can offer guidance for best management practices and designs that protect and reduce impacts to groundwater. Suggestions can be included on how to plan and mitigate for the impacts of climate change in support of Resolution # 21-628-1 adopted by the Regional Council on January 7, 2021.

The tool was built with five user groups in mind who are shaping the future of the region: developers, planners, infrastructure agencies, community-based organizations and conservation professionals. One of the project goals is to make it simpler for intended users to easily access information about natural resources so that planning and mitigation measures can be identified early in project development, thereby reducing overall project costs, expediting project-delivery, and making it possible to proactively address issues to help avoid potential litigation.

In 2019 SCAG contracted with The Nature Conservancy (TNC) to assist in developing the SoCal Greenprint. TNC has extensive experience and expertise in developing Greenprints in California that serve as easy-to-use resources to promote conservation and smart growth.

Overall, the SoCal Greenprint will be an important tool to identify environmental challenges and opportunities early in the planning process to help expedite and reduce risks to infrastructure project delivery and build healthy communities. It is important to understand the limitations of the tool and recognize that it is not a plan for future development.

A GREENPRINT IS	A GREENPRINT IS NOT
A data tool that can help to advance the pace and scale of voluntary conservation in a region.	A regulatory plan or acquisition map that puts constraints on land use for any public or private entity.
A data tool that identifies landscape features that are important to residents and communities, like recreation, habitat, water resources, habitat, climate change resiliency or community.	A required tool for use in project-level mitigation
A data tool that illustrates how conservation values may work in concert with each other and with other values, like climate resilience.	A complete inventory of everything important within an area or new data set, nor a comprehensive solution for natural resource protection.
A resource that helps stakeholders understand factors in a specific area to help facilitate collaboration.	A requirement that stakeholders engage in projects.
An information tool to support data-driven decision making for infrastructure investments.	An effort to subvert private property rights.

3. STAKEHOLDER OUTREACH PRIOR TO JULY 2021

Development of the SoCal Greenprint launched in 2020 and has featured several rounds of feedback and input from a diverse group of stakeholders in the fields of planning, land development, transportation, infrastructure, conservation, and community services organizations. The project's first year entailed extensive, targeted outreach to stakeholders to gain insight on the tool's potential key stakeholders, uses, main themes, and the most useful datasets to include. More than 60 organizations, representing every county in the SCAG region, have participated in the development process. Eighteen science advisors from regional universities, conservation entities, and museums have also provided guidance to ensure that the best available scientific data is utilized in the tool.

Additional information on project stakeholders, outreach, and how feedback informed the data vetting process for the selection of proposed layers for inclusion in the tool is included in **ATTACHMENT G.**

4. REGIONAL COUNCIL ACTION RECAP AND SUBSEQUENT ACTIVITIES

On July 1st, 2021 the Regional Council voted to pause implementation on the SoCal Greenprint for at least 30 days and to hold a public hearing at a future date for further discussion, permitting staff to engage in further outreach with stakeholders.

An initial hearing to solicit feedback from stakeholders was conducted on August 24, 2021. A recording of the meeting can be found on <u>SCAG's website</u>, and written comments received prior to the August 24th

meeting can be found in **ATTACHMENT B.** A noticed public hearing is also scheduled during the Regional Council's October 7, 2021 regularly scheduled meeting.

In adherence to the Regional Council's direction, SCAG staff and TNC continue to engage stakeholders and have solicited feedback on the tool as well as the proposed datasets for inclusion in multiple formats – principally, through a stakeholder survey on the proposed data layer list, a public hearing on the tool, and one-on-one meetings with various stakeholder groups expressing concern and/or support for implementation of the tool.

4a. Proposed Data Layer List and Survey

On July 19, the SoCal Greenprint's Proposed Data Layer List (ATTACHMENT C) list was posted online, and stakeholders were invited to provide feedback on specific data layers through a survey. This data listing currently provides background information on the proposed individual data layers that draw from diverse sources, including public agencies, universities, non-profit organizations, amongst others. Data is divided into six themes: Agricultural & Working Lands; Built Environment; Vulnerabilities & Resilience; Environmental Justice, Equity & Inclusion; Habitat & Biodiversity; and Water Resources.

SCAG staff was made aware of certain inoperable links to data on the Proposed Data Layer List. Staff determined that this was due to a technical error in converting the original Excel file into Portable Document Format (.pdf). All links were fully repaired and reposted by September 14, 2021.

The six themes and datasets were developed with robust stakeholder engagement throughout 2020 and during the first half of 2021 to ensure that the tool is crafted to address the information needs of developers, local planners, infrastructure agencies, community-based organizations, and conservation professionals. The SoCal Greenprint team has conducted regular engagements with over 60 advisors from these key user groups and other stakeholders through meetings with the project's Steering, Advisory, and Scientific committees, and have also completed interviews with 35 partners. Further, "Rapid Assessment" sessions have been conducted with a diverse array of organizations to identify their priorities and walk individual stakeholders through potential data outputs for inclusion in the SoCal Greenprint.

A survey was conducted to continue engagement with stakeholders and solicit additional feedback on individual data layers proposed to be included in the SoCal Greenprint. The survey builds on the project's continuous engagement process and was developed in response to the July 1, 2021 motion by SCAG's Regional Council to pause the implementation of the SoCal Greenprint and engage with stakeholders to consider and address concerns.

The survey was distributed widely and made publicly available between July 19 and August 13, 2021. SCAG sent the survey to more than 4,200 people, including all SoCal Greenprint advisors, city managers, clerks, council members, mayors, planning directors, planning staff, public works directors, representatives from the building industry, business councils, chambers of commerce, and others. The survey was also published on SCAG's website for any stakeholder or member of the public to access. Results of the survey show that:

- Thirty-three respondents submitted the survey. Users could comment on one or more layers, with 69 survey comments addressing 45 different data layers;
- Feedback on the data layers was generally positive: 75% of comments were supportive of the data layer(s), 13% offered suggestions to improve data layer(s) or consider additional data, 3%

expressed a concern over the data layer(s), and no comments through the survey requested exclusion of specific data layer(s). Letters provided in lieu of the survey before the deadline identified less than five data layers with potential issues;

- When asked for feedback on concerns about the goal of the SoCal Greenprint, 53% of respondents reported no concerns about the goal and no respondents reported concerns. However, 12% of respondents expressed concerns over pausing or not completing the project and 18% of respondents expressed other concerns; and,
- When asked for feedback on general concerns about the SoCal Greenprint, 47% of respondents expressed concern over pausing or not completing the project, 27% expressed concern over the data content, 13% expressed other concern, and 13% expressed no concern.

Some stakeholders opted to provide written feedback on data layers independent of the survey. These letters requested that data and layers generated by universities and non-profit entities be removed from the tool. A request was also made for the tool's function to be narrowed so that it would apply only to lands designated for open space or agricultural uses in local general plans, and exclude lands where transportation projects have been included in Connect SoCal. SCAG's response to these concerns are included in section #5, SCAG RESPONSE TO COMMENTS.

4b. August 24th Public Hearing

SCAG held the first of two planned public hearings on August 24th, 2021 from 4pm to 6pm. After a presentation on the SoCal Greenprint from SCAG Staff, stakeholders had the opportunity to provide verbal comments. Written comments were also accepted from July 28th through the close of the hearing. A recording of the hearing can be found on the SCAG website, and written comments can be found in **ATTACHMENT B**.

A total of 34 speakers participated in the public hearing. An equal number of comments expressed support for the project to those who expressed concerns. Specifically:

- 41% expressed support;
- 41% expressed concerns;
- 9% expressed support and concerns; and
- 9% had general feedback or questions

Additionally, a total of 39 comment letters were received. Of the 39 letters, there were 35 unique respondents/letters. A significant majority of the comment letters received were supportive of the project.

- Of the 35 letters, 74% of letters were supportive and 26% expressed concerns;
- Most letters did not address specific data layers and provided more general comments and/or concerns; and
- Of the 35 letters, 17% of letters addressed specific data layers and 2 letters requested including additional data layers.

Common general concerns included:

- Broken or inaccessible links to background information on the data layers, which were subsequently repaired and reposted by SCAG on September 14, 2021;
- Inclusion of non-governmental data sets;
- Data credibility and transparency;

- Process challenges such as CEQA litigation;
- Perceived conflicts with other regional development goals; and,
- Exclusion or inclusion of certain data.

Common general comments included: support for the inclusion of an equity section and data; reiteration of the SoCal Greenprint's goals and expectations; expected housing and transportation service needs; support to advance sustainable development and conservation amid environmental challenges (e.g., climate change); and the importance of including data on essential infrastructure, natural resources, and climate change impacts.

4c. Stakeholder Meetings

SCAG staff made presentations on the SoCal Greenprint to the Technical Working Group (TWG) on July 15 and September 30, and hosted a special hour-long workshop for TWG members on July 29. At this workshop, participants were given an in-depth overview of the data and technical aspects of the tool and had an extended question and answer period with SCAG and TNC staff. SCAG staff also made a presentation on the SoCal Greenprint to the Global Land Use & Economic (GLUE) Council meeting on August 9, and included the topic on their October 4 meeting agenda. Members were invited to provide feedback.

SCAG's staff and leadership have also been engaging in one-on-one meetings with stakeholders. On August 16, SCAG's Board Officers and staff met with representatives from the building industry, with a follow-up meeting on September 13. Building industry representatives expressed concerns about moving forward the Greenprint without reevaluating several of its proposed data layers and expressed concern in havening the tool include lands designated for open space or agricultural uses in local general plans, and exclude lands where transportation projects have been included in Connect SoCal. On August 18, SCAG's Board Officers and staff met with representatives of environmental and architecture organizations, who emphasized the importance of removing the current pause on tool implementation and developing the Greenprint as identified in Connect SoCal and the PEIR.

TNC and SCAG staff have also met with stakeholders who responded to the survey to address any questions about the Proposed Data List and listen to comments and concerns about proposed data layers.

5. SCAG RESPONSE TO COMMENTS

Since the project kicked-off in January 2020, SCAG has received multiple letters expressing concerns or support for the SoCal Greenprint, in addition to verbal comments made during the Public Hearing on August 24th. The following is an overview of frequently cited concerns, with SCAG's response:

5a. Is the SoCal Greenprint a plan that will dictate local land use decisions?

The SoCal Greenprint will not be a policy document, plan, regulation, manual, or report. As with the region's adopted 2020 Sustainable Communities Strategy (contained within the Connect SoCal plan), it will be non-regulatory, optional resource providing convenient access to multiple datasets that can help inform local land use decisions. The tool will provide access to existing data to inform interactive maps and summary reports generated by user-derived priorities. It will not be a regulatory document that is intended to limit or restrict land use decisions made by local jurisdictions. Consistent with the Connect SoCal PEIR mitigation measures referenced previously, the SoCal Greenprint is being developed as an optional GIS-based mapping tool that permits users at their own discretion to view and summarize data

related to agriculture and working lands, the built environment, vulnerabilities and resilience, environmental justice and equity, habitat and biodiversity, and water resources in a user-defined area. Nothing requires a local agency or governmental jurisdiction to use the SoCal Greenprint for land use planning.

5b. Will local jurisdictions need to align data used in general plans and environmental assessments with the SoCal Greenprint?

Foremost, local jurisdictions have land use authority and are therefore best equipped to make decisions on what data is utilized for local planning initiatives, including general plans and environmental assessments. The SoCal Greenprint tool is not a regulatory program or plan, and local jurisdictions have no obligation whatsoever to use or consult the SoCal Greenprint tool as part of their planning process. The SoCal Greenprint tool will make it easy for users to view a range of publicly available, existing data sets that may or may not be the same as those datasets used by local jurisdictions in their environmental assessments. Further, the SoCal Greenprint will be utilizing datasets that have regional coverage, and local jurisdictions may be better suited to identify datasets with more precision at smaller scales (e.g. parcel, neighborhood, and community levels). SCAG will convey to users that local jurisdictions are the authority on land use decisions and data selected for local planning in the tool through inclusion of disclosure language that users must acknowledge when using the tool (as discussed further in section 6e). The SoCal Greenprint tool returns data results based on user inputs, which will vary based on user interest. As a result, local jurisdictions may use data sets of their choosing when completing environmental assessments. Users will be able to turn map layers on and off in the web map portion of the tool to better understand the overlap of different environmental resources in their area of interest. As previously noted, the SoCal Greenprint tool will not be a policy document, plan, regulation, manual, or report that establishes a course of action for local agencies and other stakeholders. It will be a resource that aggregates data that is already open, existing, and public information into a mapping tool. If a selected area of interest is too small for certain data to support, the data will deprecate and not be reported. In such cases, the summary report will include language saying that the area of interest is below the tool's acreage thresholds.

5c. There is concern that some of the data sources in SoCal Greenprint do not just identify data, but simply propose a best management practice, as a future course of action.

SCAG has solicited input from a number of stakeholders on the Proposed Data Layer List and will continue to work with strategic advisors, scientific advisors, and members of the Technical Working Group. One layer that has been flagged as a concern from these stakeholders is the "Tree Equity Score" data produced by American Forests, which calculates a score for all 150,000 neighborhoods and 486 municipalities in urban America. Each score indicates whether there are enough trees for everyone to experience the health, economic and climate benefits that trees provide. The scores are based on how much tree canopy and surface temperature align with income, employment, race, age and health factors. SCAG will be examining this layer for inclusion based on feedback provided, and will be seeking guidance on its potential exclusion from strategic advisors, scientific advisors, and members of the Technical Working Group in fall 2021.

5d. Why are non-governmental data layers generated by non-governmental organizations and universities included? Are layers from these non-governmental institutions vetted?

Consistent with the Connect SoCal PEIR mitigation measures, the SoCal Greenprint must utilize the best available scientific data. Best available science and data enables sound decisions based on current conditions, which is critical in a region that is continually changing. The majority of data sources used for the SoCal Greenprint are government sources. Other data sources include academic sources, many which are either peer reviewed, based on peer reviewed methods, or are used for official government purposes and thus have been vetted. Many datasets are the result of collaboration between government agencies, non-governmental organizations, and/or academic institutions. These datasets are often hosted by government agencies. Excluding non-governmental layers from the SoCal Greenprint would reduce the comprehensiveness of the tool and ignores general tenets of sound planning.

In several instances, non-governmental organizations were contracted by governmental agencies to develop datasets due to their expertise in a particular area of science and geographic information systems. Of the layers included in the Proposed Data Layer List, more than 80% are developed by government institutions. Nearly 10% of layers in the Proposed Data Layer List are funded by governmental agencies, but authored by non-governmental organizations. The remaining layers that are produced by non-profit organizations and universities.

In many instances, non-governmental institutions are better equipped to develop data layers due to their scientific expertise and/or ability to collaborate across political boundaries. One example is the South Coast Missing Linkages data, which was developed by the non-profit organization SC Wildlands in collaboration with National Park Service, U.S. Forest Service, California State Parks, The Wildlands Conservancy, The Resources Agency, California State Parks Foundation, The Nature Conservancy (TNC), Santa Monica Mountains Conservancy, Resources Legacy Foundation, Conservation Biology Institute, San Diego State University Field Stations Program, Environment Now, Mountain Lion Foundation, and the Zoological Society of San Diego's Conservation and Research for Endangered Species, among others. Cross-border alliances were also formed with Pronatura, Universidad Autonoma de Baja California, Terra Peninsular, and Conabio. This layer was used for modeling purposes by SCAG in Connect SoCal is widely used by local governments and other actors to support decision-making on strategic conservation investments, and builds from a highly collaborative inter-agency effort to identify and conserve the highest priority linkages in the South Coast Ecoregion. Origination of the data layer by a non-governmental organization helped facilitate this collaboration between public and private entities.

5e. Will SoCal Greenprint be used or referenced by SCAG as part of the Intergovernmental Review Program (IGR)?

SCAG's Intergovernmental Review (IGR) Program is responsible for providing informational resources to regionally significant plans, projects, and programs per CEQA Guidelines Section 15206 to facilitate the consistency of these projects with SCAG's adopted regional plans, to be determined by the lead agencies. Informational resources include regional goals and policies, jurisdictional-level growth forecast and mitigation measures contained in the Program Environmental Impact Report. This process helps lead agencies to identify the project's impact on a regional scale and how the proposed project contributes to our region's plan and vision as SCAG is also the designated Regional Transportation Planning Agency under state law and is responsible for preparation of the Regional Transportation Plan (RTP) including the

Sustainable Communities Strategy (SCS) pursuant to Senate Bill (SB) 375. Informational resources such as SCAG's Regional Transportation Plan/Sustainable Community Strategies (RTP/SCS) goals, strategies and mitigations measures referenced in SCAG's comment letters during the Notice of Preparation (NOP) stage are provided as guidance for lead agencies for consideration during project development. Since the SoCal Greenprint is not an adopted plan, it will not be utilized for Intergovernmental Review.

5f. Are locally-approved General Plans included in the SoCal Greenprint?

Every four years, SCAG engages one-on-one with the 197 local jurisdictions in the region to develop a regional snapshot of general plan land uses, specific plan land uses, zoning, and existing land uses at the parcel-level for all areas in the SCAG region. Importantly, these layers include both local general plan codes and regional general plan standardized codes, and were shared with local jurisdictions for review and refinement in 2017 and 2018. These datasets are included for each county in the Proposed Data Layer List as items number 52 to 57, as described:

"This is SCAG's 2016 land use dataset developed for the Final Connect SoCal, the 2020-2045 Regional Transportation Plan/Sustainable Communities Strategy (RTP/SCS), including general plan land use, specific plan land use, zoning code and existing land use."

5g. How will datasets be used in the tool?

Each dataset will be used in the same way on the SoCal Greenprint platform, to view data by one of several methods: (1) webmaps with individual/combined layers, (2) multi-benefit asset maps that combine data layers by theme, and (3) summary reports that explain data outputs for a user-generated area with more detail on each feature as follows:

- 1. An interactive webmap function will allow users to view any individual data layer on its own, or a combination of layers. Users turn on and turn off layers, or can adjust transparency based on what's important to them. These layers are already publicly available and downloadable from existing resources, either online or via request to the author or custodian of the data. The map merely permits users to aggregate these available data sets in a customizable and easy to use fashion. Layers will be shown in their native versions, and will not be altered;
- Multi-benefit asset maps combine data layers along a common theme, and are used for visualization purposes. The application of this data is flexible and priorities are user driven, as users can toggle transparencies to see how benefits within that data theme vary by area based on what's important to them. This enables users to view data based on their unique needs and perspectives; and
- 3. Users can access summary reports for an area by drawing boundaries in the application or adding a shapefile with boundaries. The tool will generate reports summarizing underlying data elements in the area, and users can compare two areas side-by-side if desired. Summary reports and the underlying data will be available for download.

Beyond sorting data sets into relevant themes (Agriculture_& Working Lands, Biodiversity & Habitat, Built Environment, Environmental Justice, Equity and Inclusion, Vulnerabilities and Ecological Resilience, and Water_Resources), there is no separate or special use for individual datasets and the "use" of the data to populate the maps or summary reports will be based on users' selections.

5h. Planned High Quality Transit Areas (HQTAs) for year 2045 should be removed and the 2016 base year data should be utilized in its place.

SCAG will take this feedback and consider excluding planned HQTAs, with consultation from the Strategic and Scientific Advisors for the SoCal Greenprint as well as SCAG's Technical Working Group (TWG).

5i. Links to datasets are not working on the proposed data list that was posted online.

There were a handful of hyperlinks that were not working due to a technical error in converting the original Excel file into Portable Document Format (.pdf). The majority of the inoperable links were replaced with working ones on September 9, 2021. A few more were spotted subsequently, and the remainder were resolved on September 14, 2021.

5j. Is this project being rushed? What is the project schedule and delivery timeline?

Developing the SoCal Greenprint is a multi-year process and has included numerous opportunities for public input and involvement. The contract with TNC was approved at a public meeting of SCAG's Regional Council in June 2019 and the project kicked off in January 2020, with a planned launch of the tool during the first half of 2022, reflecting a more than two-year development process.

The Greenprint was included as a project feature and mitigation measure of the Connect SoCal plan, which was approved following numerous meetings and opportunities for stakeholder input. Since engaging in the project, SCAG has delivered multiple presentations and reports to policymakers and working group members including the Regional Council; Energy and Environment Committee; Community, Economic and Human Development Committee; Emerging Technologies Committee; Natural and Farm Lands Conservation Working Group; Technical Working Group; and the Global Land Use and Economic (GLUE) Council. Additionally, SCAG has continued the pause on project implementation for over 70 days to get more stakeholder feedback, well past the minimum 30 days. Timely completion and launch of the SoCal Greenprint is important to align with implementation of mitigation measures contained in the 2020 Connect SoCal PEIR and sufficiently in advance of the 2024 Connect SoCal Plan.

5k. Why was The Nature Conservancy Chosen as a Consultant for this Project?

The TNC has extensive experience and expertise in developing Greenprints in California that serve as easy-to-use resources to promote conservation. TNC is the only entity to have developed a large-scale regional web-based Greenprint tool specifically for use by local and transportation agencies. As a non-profit public charity, TNC's actions are designed to benefit the public.

5l. What are the SoCal Greenprint related Connect SoCal PEIR Mitigation Measures and what are SCAG's required actions?

As a mitigation measure for the Connect SoCal plan, the SoCal Greenprint will provide the best available scientific data to help local jurisdictions and transportation agencies make better land use and transportation infrastructure decisions that can support conservation of natural and farm lands. Further, the SoCal Greenprint will help SCAG, municipalities, conservation groups, and developers to prioritize lands for future conservation to support advanced mitigation in established and forthcoming

transportation measures as well as the development of advanced mitigation programs.

Regarding the comment that the SoCal Greenprint should apply only where the respective local jurisdiction has identified areas as permanent open space/agricultural land, and should exclude lands where transportation projects have been included in Connect SoCal, it is important to understand the precise language of the PEIR, and its call for advanced mitigation. The specific PEIR mitigation measures referencing the need to establish the SoCal Greenprint are included here:

SMM AG-2: SCAG shall develop a Regional Greenprint, which is a strategic web-based conservation tool that provides the best available scientific data and scenario visualizations to help cities, counties and transportation agencies make better land use and transportation infrastructure decisions and conserve natural and farm lands. SCAG shall use the Greenprint to identify priority conservation areas and work with CTCs to develop advanced mitigation programs or include them in future transportation measures by (1) funding pilot programs that encourage advance mitigation including data and replicable processes, (2) participating in state-level efforts that would support regional advanced mitigation planning in the SCAG region, and (3) supporting the inclusion of advance mitigation programs at county level transportation measures.

SMM BIO-2: SCAG shall continue to develop a regional conservation strategy in coordination with local jurisdictions and other stakeholders, including the county transportation commissions. The conservation strategy will build upon existing efforts including those at the sub-regional and local levels to identify potential priority conservation areas. SCAG will also collaborate with stakeholders to establish a new Regional Advanced Mitigation Program (RAMP) initiative to preserve habitat. The RAMP would establish and/or supplement regional conservation and mitigation banks and/or other approaches to offset impacts of transportation and other development projects. To assist in defining the RAMP, SCAG shall lead a multi-year effort to SCAG shall develop new regional tools, like the Regional Data Platform and Regional Greenprint that will provide an easily accessible resource to help municipalities, conservation groups, developers and researchers prioritize lands for conservation based on best available scientific data. The Regional Greenprint effort shall also produce a whitepaper on the RAMP initiative, which includes approaches for the RAMP in the SCAG region, needed science and analysis, models, challenges and opportunities and recommendations.

Advanced mitigation is a "science-based approach to identify mitigation opportunities to support regional conservation priorities. By considering mitigation development early in the planning process prior to design and permitting phases, proponents can identify higher-quality mitigation opportunities" ⁵ Identifying mitigation opportunities early in the planning stages can reduce costs for projects, and can also reduce uncertainty in the CEQA process. Advanced mitigation involves identifying areas that are rich in habitat value that are not presently preserved for conservation. In supporting the future conservation of these lands elsewhere in the region, environmental impacts from a project in an immediate vicinity can be mitigated. In pursuing advanced mitigation, local stakeholders should use the best available scientific information to identify areas that are valuable for habitat value but are not presently conserved.

Limiting the utility of the SoCal Greenprint tool and/or narrowing its data accessibility or applicability to only select areas within the region (e.g. lands designated for open space or agricultural uses in local general plans, or excluding lands that cover Connect SoCal transportation projects) would effectively negate its utility for advanced mitigation purposes. Regional advanced mitigation opportunities would be hamstrung since users would not be able to identify areas apt for conservation using the tool – especially areas that would be in close proximity to transportation projects. Since the SoCal Greenprint could

⁵ California Department of Fish and Wildlife

connect stakeholders across political boundaries, it can also be a strong tool to identify areas apt for conservation in one county when a project falls in another.

5m. Pertinence of California Environmental Quality Act (CEQA)

Concerns have been raised about how the use of the SoCal Greenprint's data sets and tool may impact a project's CEQA analysis. Please see the attached correspondence from Margaret Sohagi, Esq., the principal of The Sohagi Law Group, who has been retained to render an opinion on this matter (ATTACHMENT F).

5n. Data Vetting Criteria

After many rounds of consultation with the SoCal Greenprint Scientific and Strategic Advisors, as well as other stakeholders, data will be selected for potential inclusion by SCAG staff through ongoing consultation with stakeholders and the consultant team and must meet all the following criteria:

- Data must be publicly available, meaning that existing datasets are available online or can be accessed if requested and/or licensed;
- Data was vetted for inclusion by the SoCal Greenprint Scientific Advisors; and
- Data would support decision-making from the five key user groups identified through the planning process (planners, infrastructure agencies, developers, community-based organizations, and conservation organizations) based on suggestions and feedback from Science and Strategic Advisors.

Importantly, stakeholder engagement helped match user needs with data availability. For example, developers and builders indicated that it would be useful to understand where existing infrastructure such as utility lines are located to make it easier to understand where it would be more efficient and affordable to build new development. Other data additions made by stakeholder input include data from CalEnviroScreen that helps local leaders understand the relationship between socioeconomic factors and environmental hazards. For additional information on the SoCal Greenprint's data vetting process, please refer to **ATTACHMENT G.**

5o. Data Citation Requirements

The SoCal Greenprint will include an extensive glossary that cites the data sources, explains the data, and offers guidance on how the information can be used.

Consistent with SCAG's past and current practice, all data layers included in the SoCal Greenprint will feature individual background information on methods, limitations, sourcing, as well as guidance on their proper use, including:

- A narrative glossary definition explaining what the measure is in user-friendly terms;
- A description of the methodology used to include the data. If any more complex formulas were used, those will be detailed;
- Names, URLs, and last-updated date for data source(s). Usually a single source, but in rare
 instances one measure might draw on two data sources. In all cases, URLs will link back to the
 original source of the data; and
- Minimum reporting size. Where data is accurate at larger areas but not smaller, we will display the minimum reporting size alongside the glossary entry. (Note that this reporting threshold will

be used in the tool to hide reporting for measures that are not precise enough for a given area of interest report).

Further, layers will be combined in a single database for external use through an Automated Programming Interface (API), and the database will include metadata consistent with the Geospatial Metadata Standards and Guidelines established by the Federal Geographic Data Committee (FGDC), as such:

- Identification Information (originator, publication date, title, abstract, purpose, time period for content, currentness, progress, maintenance, etc.);
- Data Quality Information (attribute accuracy, completeness, positional accuracy, etc.);
- Spatial Data Organization Information (indirect spatial reference for locating data without using coordinates);
- Spatial Reference Information (geographic coordinate system, latitude and longitude, etc.);
- Entity and Attribute Information (detailed description of dataset, overview description, attribute domain values, etc.);
- Distribution Information (contact information for the individual or organization that distributes the data, a statement of liability assumed by the distributing individual or organization); and
- Metadata Reference Information (date metadata was written, contact information for the metadata author, metadata standard, metadata access constraints, metadata use constraints).

6. PROPOSED NEXT STEPS TO ADDRESS STAKEHOLDER CONCERNS

SCAG recommends the following steps and actions in order to address stakeholder concerns:

6a. Removal and/or replacement of data layers

As previously noted, the complete list of proposed data layers has been made publicly available and SCAG collected feedback via survey on the inclusion of individual layers (ATTACHMENT C & D). The Proposed Data Layer List is not final, and SCAG staff is actively evaluating stakeholder comments and concerns about specific data sets. SCAG will consider removal or replacement of data layers with alternative datasets based on the recommendations and concerns raised by stakeholders. Ultimately, SCAG staff, in consultation with the SoCal Greenprint's Scientific and Strategic Advisory Committees, will determine which proposed data layers will be available in the Greenprint tool.

After hearing concerns from stakeholders and applying data vetting criteria, SCAG staff have decided to remove the Antelope Valley Regional Conservation Investment Strategy (AVRCIS) Cores and Linkages dataset from consideration for the final list of data layers. This decision was made since the AVRCIS has not received approval from the California Department of Fish and Wildlife.

It is important to emphasize that over 50 data sets were removed from consideration prior to the release of the Proposed Data Layer List for a number of reasons, including but not limited to:

- Datasets did not meet the criteria listed above;
- Advisors noted concerns about limitations or incompleteness of the data; and
- Data elements could be replaced with a similar, but superior dataset

The full list of data sets removed from consideration for the Proposed Data Layer list can be found in **ATTACHMENT E**.

6b. Consultation with SCAG's Technical Working Group

After revising the Proposed Data Layer List according to stakeholder feedback, SCAG staff will present the revised list to the Technical Working Group (TWG) for further consultation on revisions to data layers for inclusion in the tool. The Charter for the Technical Working Group can be found on SCAG's webpage at https://scag.ca.gov/technical-working-group.

6c. Advisory Committee Meeting for final Data Layer List Review

After receiving feedback from the TWG, SCAG will make recommendations for layer adjustments and subsequently seek feedback from project stakeholders and Scientific Advisors at an open project Advisory Committee meeting. From there, SCAG staff will determine the final list of data layers to include in the SoCal Greenprint.

6d. User Acceptance Testing

Should the pause be lifted, SCAG will conduct User Acceptance Testing (UAT), specifically live application beta testing, where at least 10 targeted stakeholders will test a draft version of the tool to identify any issues with functionality before it is completed and publicly launched. Included in the SoCal Greenprint's Scope of Work, User Acceptance Testing (UAT) is an important process necessary to draft the tool and engage with stakeholders on its refinement.

6e. Development and Inclusion of Disclosure and User Acknowledgment Language

To emphasize to users that the SoCal Greenprint is a non-regulatory tool with no bearing on land-use decisions made by local agencies or property owners, stakeholders requested that SCAG include disclosure language in the tool. The final, publicly available version of the tool will include a pop-up screen displaying disclosure language. Prior to using the tool, users will be required to click an "I understand/acknowledge" box.

6f. Regular updates to SCAG Energy and Environment Committee

Should the pause be lifted, during the development process and after its release, SCAG staff will provide quarterly updates to the Energy and Environment Committee.

6g. Staff Recommended Action

To ensure these activities can be completed, staff is recommending that Regional Council remove the pause on Greenprint implementation as directed on July 1, 2021, and direct staff to:

- 1. Proceed with developing the SoCal Greenprint as identified in Connect SoCal and its associated Program Environmental Impact Report (PEIR);
- 2. Include features in the SoCal Greenprint to convey limitations and foster its proper use, such as a disclosure statement and mandatory user acknowledgement feature;
- 3. Conduct an open advisory meeting for further review and revision of data layers;

- 4. Remove datasets for inclusion in the tool if they are not publicly available (i.e. layers are accessible for download online, or are downloadable via request and/or license to the author or custodian of the data);
- 5. Complete prospective user testing with at least ten stakeholders representing the diverse array of potential users to ensure that the tool is working and functional as developed with targeted audiences;
- 6. Engage in continued public outreach as described at the July 1, 2021 RC meeting; and
- 7. Return to the Regional Council and Energy & Environment Committee once prospective user testing is complete to demonstrate the tool and seek feedback prior to public launch.

Attachment B

Written Comments from the August 24, 2021 Public Hearing

List of Organizations that Submitted Comment Letters

Active SGV

American Institute of Architects

Belinda Faustinos, Nature for All

Bowman Change, Inc.

Building Industry Association of Southern California

California Department of Transportation (Caltrans)

California League of Conservation Voters

Center for Demographic Research

Central Coast Alliance United for a Sustainable Economy

City of Mission Viejo

Coalition A (Climate Resolve, Endangered Habitats League, California YIMBY, Everyone In, Natural Resources Defence Council, Abundant Housing LA, Center for Biological Diversity, The Climate Reality Project Los Angeles Chapter, League of Women Voters of Los Angeles County)

Coalition B (Amigos de Bolsa Chica, Amigos de los Rios, Ballona Wetlands Land Trust, Banning Ranch Conservancy, Bolsa Chica Land Trust, California Chaparral Institute, California Cultural Resource Preservation Alliance, California Native Plant Society - Orange County Chapter, California Wildlife Foundation/California Oaks, Center for Biological Diversity, Coachella Valley Waterkeeper Defenders of Wildlife, Diamond Bar-Pomona Valley Task Force of the Sierra Club, Endangered Habitats League, Fallbrook Land Conservancy, Friends of Coyote Hills, Friends of Harbors, Beaches and Parks, Hills For Everyone, Hobo Aliso Task Force of the Sierra Club, Huntington Beach Tree Society, Inc., Inland Empire Waterkeeper, Laguna Ocean Foundation, League of Women Voters of Orange Coast, Los Angeles, Santa Monica Chapters of the California Native Plant Society, Los Cerritos Wetlands Land Trust, Natural Resources Defense Council, Naturalist For You – Santa Ana Mountains Wild Heritage Project, Orange Coast River Park, Orange County Interfaith Coalition for the Environment, Orange County League of Conservation Voters, Orange County Coastkeeper, Pomona Valley Audubon Society, Puente-Chino Hills Task Force of the Sierra Club, Residents for Responsible Desalination, Responsible Land Use (Diamond Bar), Rio Hondo Group of the Sierra Club, Rural Canyons Conservation Fund, Saddleback Canyons Conservancy, Sea and Sage Audubon Society, Surfrider – Newport Beach Chapter, Surfrider - South Orange County Chapter, Surfrider LA, The Trust for Public Land, Tri-County Conservation League, Ventura Land Trust, Wild Heritage Planners, Women 4 Orange County)

Coalition C (Southern California Leadership Council, Los Angeles County Business Federation (BizFed), Orange County Business Council, Inland Empire Economic Partnership, Los Angeles Area Chamber of Commerce, Rebuild SoCal Partnership, Engineering Contractors' Association Southern California, Contractors Association, San Gabriel Valley Economic Partnership, Santa Clarita Valley Chamber of Commerce, Hispanic 100, Long Beach Area Chamber of Commerce, Torrance Area Chamber of Commerce, Southern Orange County Economic Coalition, Ventura County Coalition of Labor, Agriculture and Business (Colab), Construction Industry Air Quality Coalition / Construction Industry Coalition on Water Quality, NAIOP SoCAL Chapter, North Orange County Chamber of Commerce)

Coalition for Clean Air	
Communities for a Better Environment	
Construction Industry Air Quality Coalition	
Council of Mexican Federations	
Diamond Bar - Pomona Valley Sierra Club, Angeles Chapter	
Endangered Habitats League	
Friends of Harbors, Beaches, and Parks	
Inland Empire Resource Conservation District	
LA Conservation Corps	
Los Angeles Alliance for a New Economy	
Maria del Carmen Lamadrid	
Mojave Desert Land Trust	
Orange County Transportation Authority	
Orange County Business Council	
Peoples Collective for Environmental Justice	
Pitzer College - Robert Redford Conservancy	
Puvungna Wetlands Protectors; Sierra Club's Los Cerritos Wetlands Task Force	
Santa Clara Valley Transportation Authority	
Stephanie Pincetl, UCLA Institute of the Environment and Sustainability	
Tejon Ranch Company	
US Green Building Council Los Angeles	
Warehouse Workers Resource Center	



ADVISORY BOARD

Vincent Chang

Rafael Gonzalez

Yvette Martinez

Stephanie Ramirez

Wesley Reutimann

Chris Tran

David Diaz

August 19, 2021

Clint Lorimore Regional Council President Southern California Association of Governments 900 Wilshire Blvd., Suite 1700 Los Angeles, CA 90017

RE: SUPPORT | SoCal Greenprint

Dear SCAG President Lorimore.

As a place-based community organization dedicated to realizing a more sustainable, equitable, and livable San Gabriel Valley, ActiveSGV supports the SoCal Greenprint to create a free, easy-to-use resource for community stakeholders like our organization.

California is in the midst of unprecedented wildfires, extreme drought conditions, worsening air quality, and other serious health and safety challenges. Faced with these crises it is imperative that we advance efforts to accelerate sustainable development and environmental best practices. SoCal Greenprint has the potential to help Southern California along this path. By compiling more than 100 sources of publicly-available data into a tool that helps stakeholders visualize how to build healthier communities, the project can help us make smarter, more cost-effective decisions at the local, regional, and state level.

Given the time-sensitive nature of the challenges facing us, ActiveSGV urges SCAG to keep the SoCal Greenprint on track for a Fall 2021 launch. Time is of the essence. The impacts of the climate crisis are already being felt more severely than forecasted across the state. Improving access to data and information is a simple step SCAG can take to help key stakeholders across southern California make better decisions in the months and years ahead. As a place-based organization focused on some of the most pollution-burdened communities in California, which deals with the outcomes of discriminatory land-use and transportation planning on a daily basis, ActiveSGV finds special value in the inclusion of an equity section that focuses on the unique challenges and needs of these communities. This is especially important as these very communities are also the most susceptible to the impacts of global warming and the least prepared to mitigate its effects at the local level.

We encourage SCAG to advance the SoCal Greenprint project and support cities in making sustainable, equitable development the new norm in southern California.

Thank you,

David Diaz, MPH **Executive Director**

David

From: Will Wright

Sent: Tuesday, August 24, 2021 2:04 PM

To: SCAG Green Region

Subject: Support for SoCal Greenprint Initiative

Follow Up Flag: Follow up Flag Status: Completed

Honorable Clint Lorimore President, Regional Council Southern California Association of Governments 900 Wilshire Blvd., Suite 1700 Los Angeles, CA 90017

Re: SUPPORT for SoCal Greenprint Initiative

Dear Hon. Clint Lorimore and the Board of Directors,

As the Director of Government & Public Affairs for the Los Angeles Chapter of the American Institute of Architects, I am writing to share strong support for the SoCal Greenprint Initiative.

With investment and implementation from SCAG, the <u>SoCal Greenprint</u> will serve as an important tool for policymakers and civic officials to gain insight into specific information about the land-sue strategies.

The SoCal Greenprint provides the information and resources we need for the region to make smarter and more reliable decisions that will improve the sustainability of our environment and economic systems while planning for growth. Given the challenges that lie ahead, we know that our planning has to be smarter and focused on protecting our treasured natural resources.

Data can help us make better decisions and Southern California has no time to waste in proactively building for a better future. Heat waves, wildfires and chronic poor air quality have made it clear that climate change is a challenge that requires data, action, and visionary leadership.

I encourage you to support this initiative and to invest in additional strategies and tools that will allow all of us to have greater access to information about our region.

Very truly yours,

Will Wright, Hon. AIA LA
Director, Government & Public Affairs
American Institute of Architects, Los Angeles Chapter
Architecture for Communities Los Angeles
3780 Wilshire Blvd, Suite 701, Los Angeles (Yaangna), CA 90010

www.aialosangeles.org

instagram: <u>@aia la</u> twitter: <u>@</u>AIALosAngeles August 19, 2021

Honorable Clint Lorimore President, Regional Council Southern California Association of Governments 900 Wilshire Blvd., Suite 1700 Los Angeles, CA 90017

Re: SoCal Greenprint

Dear SCAG President Lorimore,

I have been honored to serve on the SoCal Greenprint Advisory Committee and applaud the efforts of SCAG in undertaking this effort which will substantively benefit regional planning for all stakeholders. The advisory committee represents a broad range of interest groups who have been actively engaged in providing input on development of this GIS tool.

Therefore I am deeply concerned about the July 1 discussion about the future of the SoCal Greenprint, I urge the SCAG Regional Council to keep the project on track and ensure that the free, interactive, easy-to-use resource is completed in time to make it possible to plan for the sustainable growth needed to build a healthy and vibrant Southern California.

The SCAG Regional Council's efforts to ensure that there is rigorous debate and substantive public input for the launch of the informational resource tool welcomed, clearly this needs to be a tansparent process. However, it is essential that the plan move forward in order to make more than 100 publicly available data sources available via interactive maps to make it easier to integrate nature into the future growth and development of the region.

The data layers chosen were selected based on feedback provided on what information is essential to the five primary stakeholders that will be building the future of the region: developers, planners, government agencies, community organizations and conservation professionals. Data such as the location of essential infrastructure like sewage lines, where wildfires have historically occurred, groundwater sources and where tree canopies are located are among the maps that will make it clear what the most efficient locations are for building new housing, what natural resources need to be protected and the climate change impacts that need to be considered to build resilient communities.

Access to information will make it easier to build the housing needs required to sustain an economically dynamic region, and that is what the SoCal Greenprint offers. It does not establish new rules, create new regulations or alter existing data, as some opponents have claimed. It was built by experts on environmental stewardship and data, with transparent input from a diverse number of stakeholders, including the building industry, to make it a free, useful and optional resource to protect the environmental assets of the region.

I enthusiastically support the project and agree that it is important to listen to other stakeholders who may have additional feedback to strengthen the usefulness of the tool. However, I hope that the Aug. 24 public hearing and subsequent action serve as a way to improve the tool and process and not derail it. At a time when the threats of climate change – including drought, wildfire, environmental degradation and air quality – are clearer than ever, now is not the time to ignore the information that will empower us to make smarter decisions.

Thank you,

Belinda Faustinos

Retired Executive Director

Nature for All

bowman.change

August 20, 2021

Honorable Clint Lorimore President, Regional Council Southern California Association of Governments 900 Wilshire Blvd., Suite 1700 Los Angeles, CA 90017

Re: SoCal Greenprint Initiative

Dear SCAG President Lorimore,

As a local business, we are reaching out to thank the Southern California Association of Governments for its visionary move to sponsor the development of the SoCal Greenprint project. We strongly urge the organization to keep the project on track for a Fall 2021 launch.

There is no question that Southern California as a region will continue to expand and develop in the years to come. Southern California needs additional housing and transportation services to help it continue to be an economically vibrant region. Bowman Change, Inc. is a supporter of the SoCal Greenprint because it elevates existing data to help decision makers and stakeholders like ourselves understand how to best integrate nature into the future growth and development of the region.

The SoCal Greenprint is a tool that is in line with SCAG and the region's leadership in ensuring that our continued growth is done so in a sustainable way that prepares our communities for the climate challenges that lie ahead. As a region, Southern California is connected by watersheds, wildlife corridors, air quality issues and economic activity that is not constrained by jurisdictional boundaries. The SoCal Greenprint will help our organization and others overcome those boundaries to promote smart regional planning that also makes sense locally. We appreciate the opportunity to leverage the SoCal Greenprint's data to understand how to better plan and prepare for a collective future of growth and environmental leadership.

We appreciate the opportunity to express our support for the continued development of the SoCal Greenprint as part of the August 24 public hearing. We urge you to take the feedback collected to strengthen the tool and develop the resource we need for sustainable growth in Southern California.

Thank you,

Tom Bowman President

283 Argonne Avenue Long Beach, California 90803 562-572-3317 bowmanchange.com



Building Industry Association of Southern California, Inc.

Greenprint Survey Response Southern California Association of Governments 900 Wilshire Blvd., Suite 1700 Los Angeles, CA 90017

Re: SoCal Greenprint Themes and Data Survey

On behalf of the Building Industry Association of Southern California (BIASC), thank you for the opportunity to continue our conversation on the SoCal Greenprint. Our concerns with the Themes and Data proposed for the SoCal Greenprint span generally across all data sets and in an effort to reduce repetitive survey submissions, we submit the following comment:

- 1. Require Transparency. The planned content of Greenprint must be fully disclosed, inclusive of all "factors" chosen to "map" what SCAG's Greenprint team has concluded is a "constraint" on development in the region, along with the agency, academic, NGO, or other "open source" which developed either the factor, the mapping criteria to measure the factor, or the actual maps that apply each factor. On July 28, 2021 an email was sent that offered the first disclosure of the proposed data list that will be used to create the SoCal Greenprint's interactive maps. This was an important first step that must be continued, in real time, as changes are made to data points proposed for inclusion within the SoCal Greenprint.
- 2. Require Accountability. As stated on the SoCal Greenprint website, once developed, the SoCal Greenprint will be an "online mapping tool to help stakeholders prioritize lands for growth and conservation based on the best available scientific data." The July 28th Proposed Data Layer List includes multiple sources that offer data from private organizations and/or data that has not been peer reviewed or credibly vetted, preventing it from being called scientific data. Inclusion of such data sets in the SoCal Greenprint impart the credibility of the SCAG organization to it and as such, create significant new information that can be used in CEQA challenges. To avoid this concern, all data points included in the SoCal Greenprint must, at a minimum, be from official Government sources.
- 3. Right-Size Scope. Unless otherwise directed by Regional Council Resolution, "Greenprint" shall be applied only to lands designated for open space or agricultural uses in local General Plans, excluding such lands for which transportation projects have been included in the SCAG Regional Transportation Plan (2020). The proposed boundaries of "Greenprint" mapping shall be disclosed within 30 days of the Regional Council direction, and the full draft content of Greenprint shall be disclosed no later than 60 days prior to Regional Council action to approve the final version of Greenprint for its use, as required by Connect SoCal's Program EIR Agricultural and Biological Resource Mitigation Measures, to identify which of the open space and agricultural lands designated in locally-approved General Plans can also provide agricultural and biological resource mitigation for implementation of the Regional Transportation Plan, and local General Plans.

From: Appiah, Francis O@DOT

Sent: Tuesday, August 24, 2021 4:40 PM

To:SCAG Green RegionSubject:Supporting the Greenprint

Hello.

My name is Francis Appiah, Senior Environmental Planner and Mitigation Specialist with Caltrans. I am here to express my support for the SoCal Greenprint project and underscore the importance of data in planning for the future transportation needs of the state and region.

As Connect SoCal made clear, the future of the region's vitality and continued economic prowess depends on building enough homes and ensuring that the transportation network supports the region's mobility needs. That will mean increasing transportation options, continuing to expand the region's transit network and ensuring that roads and highways are safe and maintained.

Transportation projects and smart environmental planning go hand-in-hand. At Caltrans, we understand that any transportation project must consider how to best integrate nature and protect essential natural resources. A tool like the SoCal Greenprint will provide essential information to give us a baseline view of how projects can impact the natural environment and how to be efficient in our planning and development.

Access to information will make it easier for us to identify early challenges, proactively work with community members to build awareness and support, and better understand how to make our projects sustainable. We currently rely on many of the data sources that will be available in the SoCal Greenprint and making them publicly available in one easy-to-navigate location will be an invaluable resource to any planner, transportation agency or developer building any development project in the region.

We urge you to complete the SoCal Greenprint and make the resource widely available to all stakeholders.

Thank you,

Francis Appiah
Mitigation Specialist
Department of Transportation
Division of Environmental Planning
100 S. Main Street, Los Angeles, CA 90012

From: Appiah, Francis O@DOT

Sent: Tuesday, August 24, 2021 5:08 PM

To:SCAG Green RegionSubject:Greenprint Support

Hello,

As a Senior Environmental Planner and Mitigation Specialist with Caltrans; I am here to express my support for the SoCal Greenprint project and underscore the importance of data in planning for the future transportation needs of the state and region.

- 1. As a State Transportation Agency in a busy SCAG Region, having a Greenprint in this region will assist us to plan future projects within the region by considering resources available within the region either to improve the resources or protect them using our best management practice that will bring benefits to these highlighted by this Greenprint.
- 2. Future Caltrans projects must consider the current issues such sea level rise, adaptation, and resiliency within the SCAG's Region. Having Greenprint in the region will help us to prioritize and address these issues during project planning stages before implementation.
- 3. Greenprints will allow Caltrans to plan for multiple benefits projects within the region, and as a result, we can create partnerships among practitioners, unlock different funding sources, inform smart growth, and lead to durable and lasting results at many levels and in many sectors.
- 4. A transportation agency within a data driven Region like ours, A tool like the SoCal Greenprint will provide essential information to give us a baseline view of how projects can impact the natural environment and how to be efficient in our planning and development.

Therefore, we urge you to complete the SoCal Greenprint and make the resource widely available to all stakeholders.

Francis Appiah
Mitigation Specialist
Department of Transportation
Division of Environmental Planning
100 S. Main Street, Los Angeles, CA 90012

From: Appiah, Francis O@DOT

Sent: Tuesday, August 24, 2021 5:59 PM

To: SCAG Green Region

Subject: Favor the SoCal Greenprint

Hello,

After listening to many people talk with my coworker, I heard Housing shortage, but no affordable housing. They did not mention capacity increase on roads and highways when these expensive houses are built. As a staff to transportation agency, I am worry about our infrastructure network such Highways, freeways, bridges and more. Also, water crisis: The Developers and their associations who have concerns did not see water crisis in the SCAG region. One person was bold enough to say there is no shortage of open spaces, but we have seen wildlife such as mountain lions, bobcats, coyotes, to name few coming to residential areas. This means there is a shortage in open spaces, so we need to preserve the existing ones and make that information available for all SCAG citizens and our visitors. Think about future for all. We support the SoCal Greenprint. It has not new laws and it does not against development.

Lastly should SCAG tagged UCLA, or USC or UCSB or UCI or any of the institution in the SCAG Region, would the Developers accept or favor the Greenprint? Thank you,

Francis Appiah Mitigation Specialist **Department of Transportation** Division of Environmental Planning 100 S. Main Street, Los Angeles, CA 90012

Mobile:



August 20, 2021

Honorable Clint Lorimore President, Regional Council Southern California Association of Governments 900 Wilshire Blvd., Suite 1700 Los Angeles, CA 90017

Re: SoCal Greenprint Initiative

Dear SCAG President Lorimore,

As an environmental organization, the California League of Conservation Voters writes to express our thanks to the Southern California Association of Governments for its visionary move to sponsor the development of the SoCal Greenprint project. We strongly urge the organization to keep the project on track for a Fall 2021 launch.

The California League of Conservation Voters represents over 130,000 members, with a mission to protect and enhance the environment and the health of all California communities by electing environmental champions, advancing critical priorities, and holding policymakers accountable.

There is no question that Southern California as a region will continue to expand and develop in the years to come. Southern California needs additional housing and transportation services to help it continue to be an economically vibrant region. The California League of Conservation Voters is a supporter of the SoCal Greenprint because it elevates existing data to help decision makers and stakeholders like ourselves understand how to best integrate nature into the future growth and development of the region.

The SoCal Greenprint is a tool that is in line with SCAG and the region's leadership in ensuring that our continued growth is done so in a sustainable way that prepares our communities for the climate challenges that lie ahead. The tool also ensures the legacy of development in Southern California is about advancing science and data in ways that will guide the development of healthy cities and places for all. As a region, Southern California is connected by watersheds, wildlife corridors, air quality issues and economic activity that is not constrained by jurisdictional boundaries. The SoCal Greenprint will help our organization and others overcome those boundaries to promote smart regional planning that also makes sense locally. We appreciate the opportunity to leverage the SoCal Greenprint's data to understand how to better plan and prepare for a collective future of growth and environmental leadership.

We appreciate the opportunity to express our support for the continued development of

california league of conservation voters / www.ecovote.org

□ 350 Frank H. Ogawa Plaza, Suite 1100, Oakland, California 94612 / phone: 510.271.0900 / fax: 510.271.0901 □ 6310 San Vicente Boulevard, Suite 425, Los Angeles, California 90048 / phone: 323.939.6790 / fax: 323.939.6791

Printed with soy-based inks on processed chlorine-free, 100% post-consumer waste recycled paper





the SoCal Greenprint as part of the August 24 public hearing. We urge you to take the feedback collected to strengthen the tool and develop the resource we need for sustainable growth in Southern California.

Thank you,

Melissa Romero

Legislative Affairs Manager

California League of Conservation Voters

From: Diep, Deborah

Sent: Monday, August 9, 2021 1:04 PM **To:** Kimberly S. Clark < Clark@scag.ca.gov>

Cc:

Subject: Greenprint feedback

Hi Kim.

As follow up to my phone message, I haven't been able to dedicate much time to the Greenprint, but I did notice in the attached document something that I've commented on in regard to other data elements.

The document attached lists SCAG as the source for multiple data points but doesn't differentiate between what the original source data was and how SCAG modified/aggregated/manipulated the data. An example is the land use data. These layers may be the land use categories that SCAG aggregated and standardized from the original source data from the jurisdictions, but the source or description should indicate that. The "SCAG Open Data Portal" isn't actually a source; it is the location of where the data can be found.

Original categories in attached document:

Source: SCAG Open Data Portal

Description: This is SCAG's 2016 landuse dataset developed for the Final Connect SoCal, the 2020-2045 Regional Transportation Plan/Sustainable Communities Strategy (RTP/SCS), including general plan landuse, specific plan landuse, zoning code and existing landuse.

Additional Information: ...website link...

Recommended:

Source: 197 SCAG local jurisdictions' General Plan, specific plan, zoning and existing land use databases from ~2016-2017.

Description: This land use dataset was aggregated and standardized by SCAG from local jurisdiction land use information developed for SCAG's Final 2020 Connect SoCal, the 2020-2045 Regional Transportation Plan/Sustainable Communities Strategy (RTP/SCS), which includes general plan land use, specific plan land use, zoning code and existing land use (year 2016).

Additional Information/Location: SCAG Open Data Portal ...website link...

BTW- the whole document needs to be proofed, e.g., land use is not one word, but is used as "landuse" throughout.

Let me know if you have any questions.

Thanks for the consideration.

Deborah



Deborah S. Diep Director Center for Demographic Research 1121 N. State College Blvd., Suite 238 Fullerton, CA 92831-3014



CONFIDENTIALITY NOTICE: This e-mail and any attachments, including documents, files, or previous e-mail messages, may contain confidential information that is legally privileged intended for the sole use of the designated recipient(s). If you are not the intended recipient, or a person responsible for delivering it, you are hereby notified that any disclosure, copying, distribution, or use of any of the information contained in or attached to this transmission is STRICTLY PROHIBITED. If you have received this transmission in error please destroy the original transmission and its attachments without reading or saving in any manner and immediately notify the sender by return e-mail. Thank you.

regional power in action

August 24, 2021

BOARD OF DIRECTORS

President
Jeremy Meyer MPH
Child Development Resources

Treasurer **Maria Thayer MBA** Moorpark College

Secretary

Jamshid Damooei PhD

CA Lutheran University

Members
Kate Adams
Professor, Hancock College
Julie Peña
Ret. Realtor
David Pollock MBA
Moorpark City Council

STAFF
Maricela Morales, M.A.
Executive Director
Cameron Yee
Operations & Research Director
Hazel Davalos
Organizing Director
Ocil Yuleima Herrejón
Assoc. Organizing Director
Lucas Zucker
Policy & Communications
Director

Stanley Tzankov
Donor Relations Manager
Vicky Curtis
Finance Administrator

Community Organizers
Zulema Aleman
Daniel Segura
Nidia Bello
Odette Moran Lopez
Alex Garcia
Aime Cano-Ramirez
Wendy Santamaria
Zuleth Lucero

Policy Advocates
Lucia Marquez
Frank Rodriguez
Rebeca Garcia
Maria Navarro

Honorable Clint Lorimore President, Regional Council Southern California Association of Governments 900 Wilshire Blvd., Suite 1700 Los Angeles, CA 90017

Re: SoCal Greenprint

Dear SCAG President Lorimore,

CAUSE is an organization that works to support environmental restoration efforts to enhance equitable access to green space in "park-poor" communities like Oxnard and Santa Paula facing severe health and environmental disparities. Accessing data about existing green space access in our communities is vital to our work. Furthermore, as a community in Ventura County which has been hard-hit by wildfires in recent years, engaging our residents to understand risk and build resilience to natural disasters is more important than ever.

Following the July 1 discussion about the future of the SoCal Greenprint, we urge the SCAG Regional Council to keep the project on track and ensure that the free, interactive, easy-to-use resource is completed in time to make it possible to plan for the sustainable growth needed to build a healthy and vibrant Southern California.

We appreciate the SCAG Regional Council's efforts to ensure that there is rigorous debate and substantive public input for the launch of the informational resource tool that will make more than 100 publicly available data sources available via interactive maps to make it easier to integrate nature into the future growth and development of the region. We represent one of the more than 60 organizations from across the six counties that have provided feedback and input to get the SoCal Greenprint to where it is today.

The data layers chosen were selected based on feedback provided on what information is essential to the five primary stakeholders that will be building the future of the region: developers, planners, government agencies, community organizations and conservation professionals. Data such as the location of essential infrastructure like sewage lines, where wildfires have historically occurred, groundwater sources and

where tree canopies are located are among the maps that will make it clear what the most efficient locations are for building new housing, what natural resources need to be protected and the climate change impacts that need to be considered to build resilient communities.

Access to information will make it easier to build the housing needs required to sustain an economically dynamic region, and that is what the SoCal Greenprint offers. It does not establish new rules, create new regulations or alter existing data, as some opponents have claimed. It was built by experts on environmental stewardship and data, with transparent input from a diverse number of stakeholders, including the building industry, to make it a free, useful and optional resource to protect the environmental assets of the region.

We are eager for the opportunity to reiterate our support for the project and listen to other stakeholders who may have additional feedback to strengthen the usefulness of the tool. However, we hope that the Aug. 24 public hearing and subsequent action serve as a way to improve the tool and process and not derail it. At a time when the threats of climate change – including drought, wildfire, environmental degradation and air quality – are clearer than ever, now is not the time to ignore the information that will empower us to make smarter decisions.

Thank you,

Maricela Morales, Executive Director

CAUSE (Central Coast Alliance United for a Sustainable Economy)



City of Mission Viejo

Community Development Department

Trish Kelley Mayor

Wendy Bucknum
Mayor Pro Tem

Brian Goodell Council Member

Greg RathsCouncil Member

Ed Sachs Council Member

Electronic Transmittal:

scaggreenregion@scag.ca.gov

August 13, 2021

Ms. Sarah Jepson Planning Director Southern California Association of Governments 900 Wilshire Blvd., Suite 1700 Los Angeles, California 90017

Subject:

City of Mission Viejo Comments: SoCal Greenprint

The City of Mission Viejo appreciates the opportunity to review and provide initial comments on the proposed data layers for SCAG's SoCal Greenprint project, and our key comments are enclosed. We sincerely hope that SCAG's exploration and SCAG's responses to the provided questions and comments, will help the targeted stakeholders – including local jurisdictions and the building community – better understand the proposed scope and application of SoCal Greenprint.

We also appreciate the assistance that SCAG staffmembers Kimberly Clark and India Brookover have provided to us on requested background information on SoCal Greenprint.

Should you have any questions on the City's comments, please do not hesitate to contact our consultant, Gail Shiomoto-Lohr.

Respectfully,

Elaine Lister,

Director of Community Development

City of Mssion Viejo

5. Wiler

Attachment: City of Mission Viejo Comments: SoCal Greenprint

cc: Mayor Pro Tem Wendy Bucknum, SCAG Regional Council District 13

Representative

Mayor Trish Kelley, SCAG Transportation Committee Representative

Councilmember Greg Raths, SCAG Energy & Environment Committee

Representative

Dennis Wilberg, City Manager

Mark Chagnon, Public Works Director

Larry Longenecker, Planning Manager

Rich Schlesinger, City Engineer

Jason Greenspan, SCAG, greenspan@scag.ca.gov

India Brookover, SCAG, brookover@scag.ca.gov

Kimberly Clark, SCAG, clark@scag.ca.gov

Marnie O'Brien Primmer, OCCOG Executive Director, marnie@occog.com

Nate Farnsworth, OCCOG TAC Chair, City of Yorba Linda,

nfarnsworth@vorbalindaca.gov

Justin Equina, OCCOG TAC Vice-Chair, City of Irvine, jequina@cityofirvine.org

Warren Whiteaker, OCTA, wwhiteaker@octa.net

Attachment City of Mission Viejo Comments: SCAG SoCal Project Greenprint

<u>Technical Accuracy of Data Layer; Appropriateness of Including Additional Non-Resource Data Points in Any Proposed Data Layer</u>

Question/Comment:

Does SoCal Greenprint consist of published data alone, or does it also apply published data to suggest a best management practice or mitigation action? If a SoCal Greenprint data layer proposes recommendations that result from the application of a published data layer, it is critical that the origin data be vetted for accuracy, to avoid incorrect or misrepresented conclusions. Further, the City of Mission Viejo questions the appropriateness of including non-resource data points in any proposed data layer. These topics are illustrated in the discussion of the proposed Tree Equity Score Data Layer (Data Layer #166), as outlined below:

Tree Equity Score Data Layer: #166 and Application to the City of Mission Viejo: SoCal Greenprint includes Data Layer #166: Tree Equity Score, developed by American Forests (see Exhibit A). The SCAG data layer description says "The Tree Equity Score tool calculates a score for all 150,000 neighborhoods and 486 municipalities in urban America. Each score indicates whether there are enough trees for everyone to experience the health, economic and climate benefits that trees provide. The scores are based on how much tree canopy and surface temperature align with *income*, *employment*, *race*, *age and health factors*." [emphasis added].

The website for the Tree Equity Score explains its use of a 0 to 100 point system to identify how a community fares on the number of trees in the geographic census block group area, with a score of 100 representing tree equity. The first release of scores was conducted in June 2021, and includes cities and towns that have at least 50,000 people.

The City of Mission Viejo is included in the Tree Equity database. There is not a citywide tree score. The City's Tree Equity Score is based on a specific census block designation. The City's tree score ranges from a high of 94 for Census Tract 320.27 that also includes the City of Lake Forest, to a low of 36 for Census Block Group 320.223 that includes Saddleback Community College and the Arroyo Trabuco Golf Club. As illustrated in Exhibit B – a print out of the Tree Equity tool – for Census Block Group 320.223, the surface temperature is identified to be 100 degrees, with a current canopy cover of 14% and a recommended canopy cover goal of 48%. In addition, other indicators besides surface temperature have been factored into the development of the tree equity score. These additional indicators include Unemployment, a Health Index, a People in Poverty percentage, a Seniors (65+) percentage, a Children (0-17) percentage, and a People of Color percentage, as illustrated in Exhibit B.

City of Mission Viejo Comments:

1) Socioeconomic Data Points Used in Developing the Tree Equity Score: One of the stated objectives of SoCal Greenprint is to map and identify natural resources from already published data. Such a tool allows stakeholders, such as local jurisdictions and project applicants, to understand and achieve an early identification of the location of natural resources in the project study area, and from this inventory, to better plan a project with such natural resources in mind.

The City of Mission Viejo expresses several concerns with the SoCal Greenprint Tree Equity Score data layer, as detailed below:

- a) In developing a Tree Equity Score for a census area, the data layer goes beyond just the identification of natural resources data (i.e., how much tree canopy cover is in the area and what is the reported surface temperature of that area), to also include additional, non-resource data points such as Unemployment, a Health Index, a People in Poverty percentage, a Seniors (65+) percentage, a Children (0-17) percentage, and a People of Color percentage. This tool appears to reach beyond the factual presentation of resource data, to include an application of non-resource related, socioeconomic data points that are weighted and used in the calculation of a community's Tree Equity Score. The City of Mission Viejo expresses concern that this approach seems to delve into a grey, policy area where there has not been any evaluation or acceptance of the approach that uses socioeconomic data points such as unemployment or age cohort data, to not only calculate a community's tree score, but also suggest a proposed percentage of how much more the tree canopy should be increased. The City would suggest that there needs to be a robust vetting and determination to accept any approach that uses more than just natural resource data to compile a community index, in SoCal Greenprint.
- b) Regarding the socioeconomic data points used in the Tree Equity Score Tool, the City of Mission Viejo consulted with the Center for Demographic Research at CSU Fullerton on the non-resource, socioeconomic score indicators that were used. The data points of Unemployment, a People in Poverty percentage, a Seniors (65+) percentage, a Children (0-17) percentage, and a People of Color percentage, largely mirror data points in the U.S. Census American Community Survey (ACS) data. However, in further examining some of the ACS data points, two issues surface:
 - (1) Frequency of Data Layer Updates: The socioeconomic data points in the Tree Equity Score Tool seem to be derived from the 2014 2018 ACS, but there is also a more recent and published 2015 2019 ACS dataset. Aside from the larger issue of whether non-resource, socioeconomic data should be used in the calculation of a community's tree score, there is the technical question of why the more current 2015 2019 ACS dataset is not used, especially when this tool was released in June 2021. How often should we expect any of the data layers to be updated in SoCal Greenprint?

- (2) Accuracy of data points: One of the data points used in the Tree Equity Score Tool, is the percentage of People In Poverty. In looking at the two census block groups in Mission Viejo that have the lowest tree equity scores, there seems to be a disconnect with the percentages reported in the Tree Equity Tool versus what is reported in the ACS. For example, as illustrated in Exhibit B, the Tree Equity Score Tool identifies that Census Block Group 320.223 is reported to have 32% of said census group's population in poverty. However, the 2014 2018 ACS data, which is the year of ACS data used for the other socioeconomic data points, identifies that 15% of the population is reported to be in poverty, versus 32%. The current 2015 2019 ACS data reports that 17% of the population is reported to be in poverty. Is the Tree Equity Score data point on poverty accurate, or does it use other considerations besides the ACS poverty data information to arrive at the percentage of population in poverty?
- c) Reported Surface Temperatures: Surface temperature represents the heat energy given off by land, buildings and other surfaces. According to the Tree Equity Score Tool methodology, the reported surface temperature is based on USGS Earth Explorer Landsat 8 imagery and thermal bands. However, CalEPA has also been assessing Urban Heat Island Impacts, as a result of AB 296 adopted in 2012. CalEPA's efforts is summarized at:

https://calepa.ca.gov/climate/urban-heat-island-index-for-california/understanding-the-urban-heat-island-index/

Of particular interest is the identification that CalEPA is defining and examining the characteristics of the urban heat island for each census tract in and around most urban areas in the State of California. The City of Mission Viejo suggests that the CalEPA effort be examined by SCAG staff, to better understand the status of this effort and if there has been any public outreach on this effort, especially if any of the CalEPA data is planned to be incorporated or applied to other statewide efforts. It would be helpful to know if the CalEPA effort is comparable or compatible with the approach used in the national Tree Equity Tool, especially since CalEPA also identifies that its urban heat index could be used for prioritizing urban greening.

Compatibility of SoCal Greenprint Data Layers with Local General Plan and Project CEQA Analyses

Question/Comment:

How is the information in SoCal Greenprint, envisioned to be used or not used, for project mitigation assessment and mitigation? How do the SoCal Greenprint data layers align with data used by local jurisdictions in their environmental assessments? Are there definitive, recognized data sources for certain subject areas, such as Noise?

City of Mission Viejo Comments:

SoCal Greenprint proposes to include data on noise levels for Aviation, Passenger Rail, and Road Noise, using 2018 Noise data from the U.S. Bureau of Transportation Statistics (BTS). This is identified in Proposed Data Layer #13: 2018 Noise Data (See Exhibit C).

From a project analysis perspective, conducting a Noise assessment and mitigating Noise impacts is a requirement of both the California Environmental Quality Act (CEQA) and the National Environmental Policy Act (NEPA). From a General Plan perspective, noise analyses and assessment are conducted to develop a jurisdiction's required General Plan Noise Element, to ensure that the noise contours are used as a guide to establish a pattern of land uses in the Land Use Element to minimize exposure to excessive noise.

The City of Mission Viejo did not know if the use of the U.S. Bureau of Transportation Statistics (BTS) is the definitive data source to measure noise data, and sought the counsel of environmental consultants for their input on this issue. There was consensus that there is no one, individual data source for noise. Further, there was recognition that the BTS data source may have been used because of the large scale of the SCAG region, and the difficulty to consolidate the individual noise contour maps from local jurisdiction General Plans into one map. However, one key concern that was raised, is the level of detail in the BTS source data, and whether it is too generalized to be useful for the SCAG region.

One of the environmental consultants contacted the BTS to better understand what populates the BTS map and the detail level of the data. The U.S. Department of Transportation responded to this inquiry with the following caveat:

"Please note that the National Transportation Noise Map and associated data were developed for national level analysis and includes simplified noise modeling. It is intended for the tracking of trends and should not be used to evaluate noise levels in individual locations and/or at specific times. There are potential differences in the data sources and the complexity of the models used for noise modeling depending on type of analysis. The term "potential to be exposed" is used because there are several conservative assumptions that go into the analysis. If any one of those assumptions were to change, the noise exposure numbers could also change. For example, the documentation states "Shielding is not considered (i.e. attenuation due to barriers and terrain are not considered)"; for areas that have shielding, the noise levels may be overestimated. The average implies that sound levels could be both higher and lower, depending upon time of day, season of the year, etc. Additionally, sounds from transportation sources other than aviation and road (e.g. rail and maritime) as well as non-transportation sources are not considered. Sounds from things such as construction sites, rock quarries, power plants, etc., could dampen some of the transportation noise."

The consultant further noted that there could be conflict or inconsistency between local noise assessment data and the BTS noise data. It is recommended that one area that should be further examined, is the BTS's use of a 24-hour $L_{\rm eq}$ noise measurement. The consultant noted that $L_{\rm eq}$ data might not provide any nighttime noise weighting that is used for the $L_{\rm dn}$ measurement in California or the evening weighting for the CNEL metric, which would be important for land use siting decisions in the SCAG region.

The City of Mission Viejo respectfully requests that the use of the 2018 Noise data from the U.S. Bureau of Transportation Statistics be further examined with the input provided by the U.S. Department of Transportation and local environmental consultants consulted.

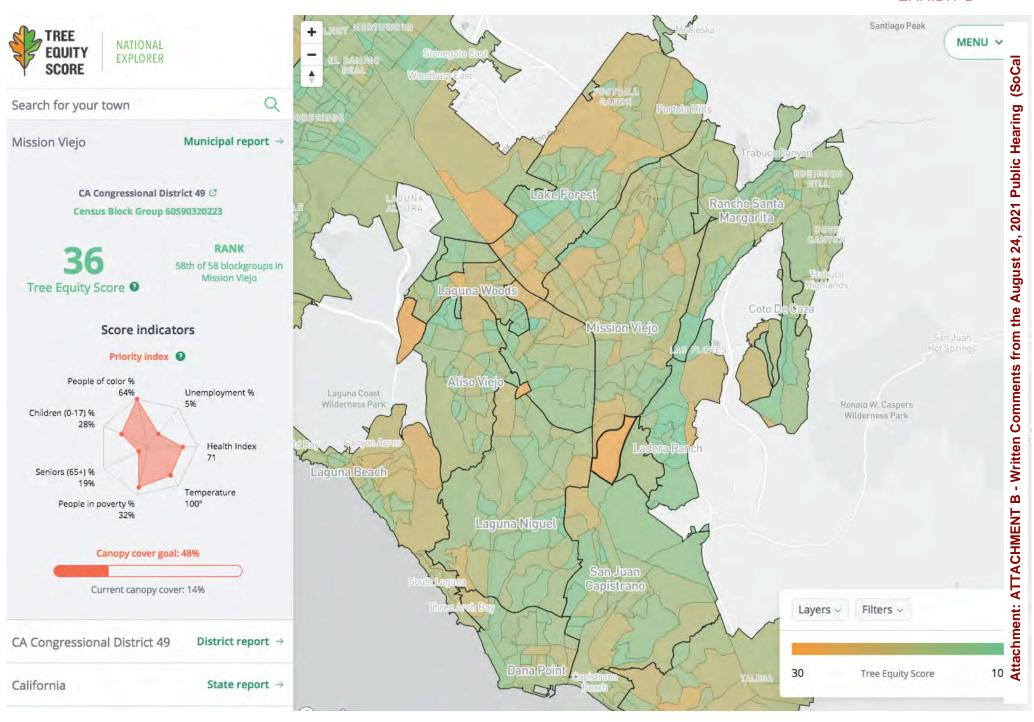
Related to SoCal Greenprint, the larger key issue is to clearly understand and explain how any data in SoCal Greenprint is to be used for local planning efforts, including environmental assessment and mitigation, and to address the potential that data in SoCal Greenprint may conflict with local planning data, adopted policies and adopted plans.

(SoCal Greenprint Update)	
Attachment: ATTACHMENT B - Written Comments from the August 24, 2021 Public Hearing	



#	Theme	Data Name	Source	Description	Additional Information
<mark>166</mark>	Environmental	Tree Equity Score	American Forests	The Tree Equity Score tool calculates a score for all	https://www.americanforests.org/our-work/tree-equity-score/
	Justice, Equity, and			150,000 neighborhoods and 486 municipalities in urban	
	Inclusion			America. Each score indicates whether there are	
				enough trees for everyone to experience the health,	
				economic and climate benefits that trees provide. The	
				scores are based on how much tree canopy and	
				surface temperature align with income, employment,	
				race, age and health factors.	

EXHIBIT B



July 2021 Version

#	Theme	Data Name	Source	Description	Additional Information
11	Built Environment	Light pollution	1) Falchi, Fabio; Cinzano, Pierantonio; Duriscoe, Dan; Kyba, Christopher C. M.; Elvidge, Christopher D.; Baugh, Kimberly; Portnov, Boris; Rybnikova, Nataliya A.; Furgoni, Riccardo (2016): Supplement to: The	www.lightpollutionmap.info is a mapping application that displays light pollution related content over Microsoft Bing base layers (road and hybrid Bing maps). The primary use was to show VIIRS/DMSP data in a friendly manner, but over the many years it received also some other interesting light pollution related content like SQM/SQC measurements, World Atlas 2015 zenith brigtness, almost realtime clouds, aurora prediction and IAU observatories features.	https://www.lightpollutionmap.info/
12	Built Environment	Desert Renewable Energy Conservation Plan (DRECP) Development Focus Areas & Variance Lands	Bureau of Land Management	Zones where renewable energy development is permitted.	https://www.blm.gov/programs/planning-and-nepa/plans-in-development/california/desert-renewable-energy-conservation-plan#:~:text=The%20Desert%20Renewable%20Energy%20Conservation,San%20Bernardino%2C%20and%20San%20Diego; https://navigator.blm.gov/data?keyword=DRECP
(13)	Built Environment	2018 Noise Data	Bureau of Transportation Statistics	Data within the National Transportation Noise Map represent potential noise levels across the nation for an average annual day for the specified year. This dataset is developed using a 24-hr equivalent A-weighted sound level (denoted by LAeq) noise metric. The results represent the approximate average noise energy due to transportation noise sources over a 24-hour period at the receptor locations where noise is computed. Layers include Aviation, Passenger Rail (prototype), and Road Noise for the Lower 48 States as well as Alaska and Hawaii.	
14	Built Environment	Local Area Transportation (vehicle miles traveled)	Bureau of Transportation Statistics	Average weekday household Vehicle Miles Traveled (VMT) is the estimated miles traveled by a household. The estimate is derived using data from the National Household Transportation Survey and the American Community Survey. Data is available at the census tract level.	https://www.bts.gov/latch/latch-data
15	Built Environment	Sewer network - LA county	LA County	Los Angeles Public Works Sanitary Sewer System includes sewer lines, manholes, pump stations, treatment plants and SMD Operations grid.	https://egis-lacounty.hub.arcgis.com/datasets/lacpw-sanitary- sewer-network



COALITION A LETTER – COALITION MEMBERS

Climate Resolve
Endangered Habitats League
CA YIMBY
Abundant Housing LA
Natural Resources Defense Council
Everyone In
Center for Biological Diversity
The Climate Realty Project, Los Angeles Chapter
League of Women Voters of Los Angeles County



















Southern California Association of Governments (SCAG) Regional Council 900 Wilshire Blvd., Ste. 1700 Los Angeles, CA 90017

August 23, 2021

RE: The SoCal Greenprint Tool - Support

Dear SCAG Regional Councilmembers,

The SoCal Greenprint will compile more than one hundred existing data sources into interactive maps that help stakeholders visualize how to better integrate nature into future growth and development. The Greenprint will be an immense help for local jurisdictions, transportation agencies, developers, non-profits and other stakeholders in advancing the policies adopted in Connect SoCal.

This project is not only crucial in implementing various SCAG policies, but will also be of monumental benefit to organizations across the region as we work on a broad range of projects, issues, and goals. The layers with information on agriculture and working lands, built environment, vulnerabilities and resilience, environmental justice, equity and inclusion, habitat and biodiversity, and water resources will be elucidating for many organizations that don't have access to this information. Providing a centralized hub for this data will help greatly to expedite important work in the interest of the public good.

As such, we, the below signed organizations, would like to express our strong support of the SoCal Greenprint tool's implementation.

Sincerely,

Bryn Lindblad Dan Silver Louis Mirante Leonora Camner

Deputy Director Executive Director Legislative Director Endangered Habitats League CA YIMBY Leonora Camner

Climate Resolve CA YIMBY Abundant Housing, LA

Carter Rubin Tommy Newman Mobility & Climate Advocate Vice President,

NRDC Engagement & Activation

Everyone In

Elizabeth Reid-Waistcoat Tara Barauskas and Andy Hattala

Urban Wildlands Campaigner Chapter Co-Chairs

Center for Biological Diversity The Climate Reality Project, Los Angeles Chapter

Fatima Malik President

League of Women Voters of Los Angeles County

COALITION B LETTER – COALITION MEMBERS

Amigos de Bolsa Chica

Amigos de los Rios

Ballona Wetlands Land Trust

Banning Ranch Conservancy

Bolsa Chica Land Trust

California Chaparral Institute

California Cultural Resource Preservation Alliance

California Native Plant Society – Orange County Chapter

California Wildlife Foundation/California Oaks

Center for Biological Diversity

Coachella Valley Waterkeeper

Defenders of Wildlife

Diamond Bar-Pomona Valley Task Force of the Sierra Club

Endangered Habitats League

Fallbrook Land Conservancy

Friends of Coyote Hills

Friends of Harbors, Beaches and Parks

Hills For Everyone

Hobo Aliso Task Force of the Sierra Club

Huntington Beach Tree Society, Inc.

Inland Empire Waterkeeper

Laguna Ocean Foundation

League of Women Voters of Orange Coast

Los Angeles, Santa Monica Chapters of the California Native Plant Society

Los Cerritos Wetlands Land Trust

Natural Resources Defense Council

Naturalist For You – Santa Ana Mountains Wild Heritage Project

Orange Coast River Park

Orange County Interfaith Coalition for the Environment

Orange County League of Conservation Voters

Orange County Coastkeeper

Pomona Valley Audubon Society

Puente-Chino Hills Task Force of the Sierra Club

Residents for Responsible Desalination

Responsible Land Use (Diamond Bar)

Rio Hondo Group of the Sierra Club

Rural Canyons Conservation Fund

Saddleback Canyons Conservancy

Sea and Sage Audubon Society

Surfrider – Newport Beach Chapter

Surfrider – South Orange County Chapter

Surfrider LA

The Trust for Public Land

Tri-County Conservation League

Ventura Land Trust

Wild Heritage Planners

Women 4 Orange County



August 23, 2021

Submitted via email to: SCAGGreenRegion@scag.ca.gov

Attn: SoCal Greenprint Team Southern California Association of Governments (SCAG) 900 Wilshire Blvd., Ste. 1700 Los Angeles, CA 90017

RE: Comments on the SoCal Greenprint

Dear SCAG Greenprint Team:

Thank you for the opportunity to comment on the SCAG SoCal Greenprint. In 2020, a coalition of nearly 50 organizations that spanned the six-countywide region supported the 2020 Regional Transportation Plan (RTP) and Sustainable Communities Strategy (SCS) called Connect SoCal because of its inclusive vision to find the "and" between housing, transportation, and conservation. We are writing to support this vision *once again*—even as others can only see value in their interests.

By way of background, this coalition has grown in size, geography, and interest since it first formed in 2012. In the 2012 RTP/SCS, the coalition focused on the inclusion of natural lands mitigation and associated policies within the SCAG plans. Later, in January 2020, we were pleased to see SCAG advancing the preservation of natural and farmlands by including it as one of the 10 goals for the plan. This was the *first time in your organization's then 55-year history* that conservation was a plan goal.

We believed at that time, as we do now, that including conservation of natural and farmlands was a step in the right direction. Because of the very public process around the adoption of the RTP/SCS at that time, we were not aware that SCAG's goals would be challenged a year later in such a way that SCAG would even consider rescinding on its promise to develop the SoCal Greenprint. If this occurred, SCAG would be in breach of its promises made in environmental documents since it is a twice listed mitigation measure. **Consequently, we support completing the Greenprint and launching it this in Fall 2021—as promised.**

To be quite direct, SCAG and the conservation community had not had a robustly positive relationship until Friends of Harbors, Beaches and Parks began following and participating in the RTP/SCS process in 2012. Through its leadership, our organizations were brought along and actively engaged in the process. It would be a terrible shame if, after three RTP/SCS cycles, SCAG ignores the voices of regional conservation partners because one very loud voice, the Building Industry Association (BIA) and its members, delayed its engagement on this topic and is suddenly not happy.

PUBLIC PROCESS HAS BEEN TRANSPARENT & INCLUSIVE

For the last five years, SCAG staff has shepherded a Natural and Farmlands Working Group in quarterly meetings—all of which are appropriately noticed and open to the public. Numerous presentations on the SoCal Greenprint and Conservation Module were given in the Working Group meetings. The Greenprint has been discussed at workshops and the Natural Lands Working Group a minimum of nine times (3/9/17, 9/28/17, 4/19/18, 7/19/18, 12/11/19, 5/28/20, 10/15/20, 2/25/21, and 5/27/21).

Further, the Greenprint was regularly highlighted multiple times at the Energy and Environment Committee; the Community, Economic, and Human Development Committee; and Regional Council meetings. This is why it comes as such a shock to see such fierce opposition stemming from one constituent-base toward the Greenprint now. What happened? We've been engaged in this process for five years—the Greenprint has been an ongoing, sustained project of SCAG's for years. It was also highlighted in the SCAG Work Plans as well.

MULTIPLE DOCUMENT REVIEWS/APPROVALS OCCURRED

Not only did the SCAG Regional Council approve the RTP/SCS and all other mitigation measures in the Program Environmental Impact Report/Statement (PEIR/S) at its May 2020 meeting, but it reaffirmed that approval at its September 2020 meeting after a tightening up and refinement of the mitigation measures. Two reviews of the documents and its mitigation measures occurred and were approved by majority vote of the Regional Council.

Members from the conservation community commented *at every single meeting* where the Natural and Farmlands Appendix was or could be discussed during this review. Why didn't the BIA raise concerns then? This is the third Natural and Farmlands Appendix created in an RTP/SCS by SCAG, so it shouldn't come as any surprise that it was again included in the 2020 documents. The Greenprint was a natural progression from the 2016 commitments.

GREENPRINT INCLUDED IN NATURAL AND FARM LANDS APPENDIX

Contrary to the letter submitted by the BIA on May 12, 2021, the Greenprint is, in fact, listed in the Natural and Farmlands Appendix as something SCAG is developing (page 22). It is described as:

"SCAG is developing a Regional Greenprint, which is a strategic web-based conservation tool that provides the best available scientific data and scenario visualizations to help cities, counties and transportation agencies make better land use and transportation infrastructure decisions and conserve natural and farm lands. Specifically, the Regional Greenprint will serve as an online mapping platform illuminating the multiple benefits of natural and agricultural lands through data related to key topics such as habitat

connectivity, biodiversity, clean water, agriculture, and greenhouse gas sequestration."

This tool was included in the Appendix. The Appendix is part of Connect SoCal. Therefore, the tool is part of the RTP/SCS.

Further, language incorporated in the 2016 Plan states:

"[SCAG will] Continue to gather spatial and other data to better inform regional policies regarding natural/farm lands, such as the 2014 data gathering efforts to provide coarse and fine scale habitat assessment data for the SCAG region." (Data Sharing header, page 6)

And,

"Expanding on the Natural Resource Inventory Database and Conservation Framework & Assessment by incorporating strategic mapping layers to build the database and further refine the priority conservation areas." (Strategies and Next Step Recommendations, page 7)

THE GREENPRINT IS A MITIGATION MEASURE

SCAG is fully aware that not only is the Greenprint a goal within the Natural and Farmlands Appendix, but it is also a twice-listed mitigation measure in the PEIR/S. Specifically, SCAG Mitigation Measure Agricultural Resources AG-2 (SMM AG-2) expressly requires development of a Greenprint, and SCAG Mitigation Measure Biological Resources BIO-2 (SMM BIO-2) also expressly requires the development of new regional tools, like the Greenprint.

Eliminating a mitigation measure in an approved document will simply mean that SCAG will be required to start the mitigation measure over again from scratch, and the last 18 months will have been a complete waste of time and taxpayer dollars to fund the work a second time, especially when the existing Greenprint is nearly completed.

TRANSPORTATION CONFORMITY AT RISK

Further, the Connect SoCal document received its transportation conformity determination on June 5, 2020 from the Federal Highway Administration and the Federal Transit Administration. Stopping the Greenprint, and functionally eliminating a mitigation measure, would unnecessarily risk approvals and the determination.

THE GREENPRINT IS WELL SUPPORTED

As noted in our letter from January 2020, which was conveniently not referenced in the BIA letter, the Coalition believes this Greenprint "is a great next step to the 2016 Plan and we support this policy as is." Part of the reason this Coalition supported the Natural and Farmlands Appendix and associated environmental documents for Connect SoCal is because it included this and other ways to meet the regional greenhouse gas emission and vehicle miles traveled reduction goals *set by the State*. Conservation is one tool to reduce both. We cannot build our way to a better climate. We can conserve our way to it. We are facing immediate and dire consequences from the climate crisis—right now. Any lands protected would be through a willing seller acquisition—land is never taken through eminent domain for conservation purposes.

Further, did we not just learn the value of open space close to neighborhoods during the pandemic? Natural lands and access to them was a saving grace for many families and individuals that had no other safe space to visit.

As indicated in the PowerPoint from July 2021 to the Regional Council, the Greenprint integrates nature into the built environment.

GREENPRINT SURVEY COMPLETED

While many of us completed the online survey to support the Greenprint layers, we'd like to acknowledge the thoughtful nature, inclusion, and separation by topic of the data layers into relevant categories. All of the layers have our full support. Each and every master category sheds light onto an important topic that is relevant to both the natural *and* built environment. We hope the BIA paid particular attention to this commenting opportunity so that SCAG can appropriately respond to its concerns.

Further, these layers are already publicly available. No new information was created for this Greenprint. Consequently, the Greenprint is simply synthesizing what already exists. This type of tool can, for example, benefit the development community in that they can find mitigation locations and understand site constraints or future impacts related to climate change. Planning in a vacuum is never a good idea. The inclusivity of this information makes the tool valuable to many types of stakeholders.

Thank you for the opportunity to comment and provide substantive input. We hope that SCAG leaders, and even the BIA, recognize the value of collaboration, tools that cross multiple sectors, and that an all-or-nothing approach does more harm than good.

Should you have any questions, please reach out to this coalition coordinator, Melanie Schlotterbeck of Friends of Harbors, Beaches and Parks at 714-779-7561.

Sincerely,

Amigos de Bolsa Chica · Amigos de los Rios · Ballona Wetlands Land Trust · Banning Ranch Conservancy · Bolsa Chica Land Trust California Chaparral Institute California Cultural Resource Preservation Alliance California Native Plant Society - Orange County Chapter California Wildlife Foundation/California Oaks Center for Biological Diversity · Coachella Valley Waterkeeper · Defenders of Wildlife · Diamond Bar-Pomona Valley Task Force of the Sierra Club ' Endangered Habitats League ' Fallbrook Land Conservancy ' Friends of Coyote Hills ' Friends of Harbors, Beaches and Parks ' Hills For Everyone ' Hobo Aliso Task Force of the Sierra Club ' Huntington Beach Tree Society, Inc. ' Inland Empire Waterkeeper ' Laguna Ocean Foundation ' League of Women Voters of Orange Coast 'Los Angeles, Santa Monica Chapters of the California Native Plant Society 'Los Cerritos Wetlands Land Trust 'Natural Resources Defense Council 'Naturalist For You - Santa Ana Mountains Wild Heritage Project 'Orange Coast River Park 'Orange County Interfaith Coalition for the Environment 'Orange County League of Conservation Voters 'Orange County Coastkeeper 'Pomona Valley Audubon Society * Puente-Chino Hills Task Force of the Sierra Club * Residents for Responsible Desalination · Responsible Land Use (Diamond Bar) · Rio Hondo Group of the Sierra Club · Rural Canyons Conservation Fund 'Saddleback Canyons Conservancy 'Sea and Sage Audubon Society 'Surfrider - Newport Beach Chapter 'Surfrider - South Orange County Chapter 'Surfrider LA' The Trust for Public Land 'Tri-County Conservation League 'Ventura Land Trust 'Wild Heritage Planners 'Women 4 Orange County

COALITION C LETTER – COALITION MEMBERS

Southern California Leadership Council

Los Angeles County Business Federation (BizFed)

Orange County Business Council

Inland Empire Economic Partnership

Los Angeles Area Chamber of Commerce

Rebuild SoCal Partnership

Engineering Contractors' Association

Southern California Contractors Association

San Gabriel Valley Economic Partnership

Santa Clarita Valley Chamber of Commerce

Hispanic 100

Long Beach Area Chamber of Commerce

Torrance Area Chamber of Commerce

Southern Orange County Economic Coalition

Ventura County Coalition of Labor, Agriculture and Business (CoLAB)

Construction Industry Air Quality Coalition / Construction Industry Coalition on Water Quality

NAIOP SoCAL Chapter

North Orange County Chamber of Commerce







































August 24, 2021

President Clint Lorimore and Regional Council Members Southern California Association of Governments 900 Wilshire Blvd., Suite 1700 Los Angeles, CA 90017

RE: Comments on the SoCal Greenprint and Request that the SCAG Regional Council Redirect the Development of Greenprint to be Consistent with Local Control and the Authorizing Language in Connect SoCal

Dear President Lorimore and Regional Council Members:

On behalf of the business, industry and community organizations subscribing to this letter, we write today as a Business Coalition to express our further concerns about SCAG staff's thus far very problematic development of the SoCal Greenprint. On April 30, 2021, a diverse coalition of business and community interests submitted a letter to then-President Rex Richardson outlining several serious concerns with the early stages of the development of the Greenprint. On June 29, 2021, a similar group of signatories wrote to ask the Regional Council to undertake a special hearing to discuss, better oversee, and steer the Greenprint effort. Soon afterward, the Regional Council voted to pause work on the Greenprint so that the Regional Council could grasp and debate the concerns about the path on which the Greenprint development was headed.

As we indicated previously, we do not oppose – and instead support – SCAG's determination to develop a Greenprint. We recognize, in light of two mitigation measures that SCAG formally adopted in connection with last year's Connect SoCal (SMM BIO-2 and SMM AG-2), that SCAG is committed to developing a Greenprint following an appropriate amount of research, investigation, and consideration. What we oppose is any hasty and poorly-managed Greenprint development process like the one that is presently underway, which seems sure to result in a problematic Greenprint. Importantly, a problematic Greenprint would undercut our collective efforts to provide sufficiently robust job, infrastructure, and housing opportunities in the years and decades ahead. The Regional Council should not stand by and permit such a result. Especially in light of our region's great need for more housing production and the present demand on our 197 local governments to accommodate over 1.3 million housing units under the Regional Housing Needs Assessment (RHNA) process. A wrongheaded approach to the Greenprint will make our local governments' challenges even more daunting, and could inadvertently hand housing opponents the ammunition to delay and prevent greatly needed housing projects.

When SCAG adopted Connect SoCal last year, it concurrently approved an addendum to the accompanying program environmental impact report (PEIR) which included the adoption of two mitigation measures specifically pertaining to the development of the Greenprint.¹ One of the two mitigation measures, denominated SMM BIO-2, reads as follows (with emphasis added below):

SCAG shall continue to develop a regional conservation strategy in coordination with local jurisdictions and other stakeholders, including the county transportation commissions. The conservation strategy will build upon existing efforts including

¹ When SCAG's Regional Council approved the programmatic environmental impact report (PEIR) that pertains to the later-approved Connect SoCal, it approved an accompanying addendum containing both (i) final alterations to promised Connect SoCal mitigation measures, and (ii) an appendix containing SCAG's responses to public comments. SCAG is legally bound by the contents of the former (i.e., SCAG is legally obligated to adhere to the terms of the promised mitigation measures *per se*).

those at the sub-regional and local levels to identify potential priority conservation areas. SCAG will also collaborate with stakeholders to establish a new Regional Advanced Mitigation Program (RAMP) initiative to preserve habitat. The RAMP would establish and/or supplement regional conservation and mitigation banks and/or other approaches to offset the impacts of transportation and other development projects.

To assist in defining the RAMP, <u>SCAG</u> shall lead a *multi-year effort* to develop new regional tools, like the Regional Data Platform and Regional Greenprint that will provide an easily accessible resource to help municipalities, conservation groups, developers and researchers <u>prioritize land for conservation based on best available scientific data</u>. The Regional Greenprint effort shall also produce a white paper on the RAMP initiative, which includes approaches for the RAMP in the SCAG region, needed science and analysis, models, challenges and opportunities and recommendations.

The other mitigation measure concerning the Greenprint, which is denominated SMM AG-2, reads as follows (with emphasis added below):

SCAG shall develop a Regional Greenprint, which is a strategic web-based conservation tool that provides the best available scientific data and scenario visualizations to help cities, counties and transportation agencies make better land use and transportation infrastructure decisions and conserve natural and farm lands. SCAG shall use the Greenprint to identify priority conservation areas and work with CTCs to develop advanced mitigation programs or include them in future transportation measures by (1) funding pilot programs that encourage advance mitigation including data and replicable processes, (2) participating in state-level efforts that would support regional advanced mitigation planning in the SCAG region, and (3) supporting the inclusion of advance mitigation programs at county level transportation measures.

We have many concerns about the missteps that SCAG's staff has already taken in deviation from the mitigation measures set forth above. Briefly, our concerns are as follows:

 Although SCAG tasked itself with undertaking a "multi-year effort" to develop a Regional Greenprint "to help prioritize land conservation <u>based on best available scientific data[,]</u>" SCAG's staff then delegated the developmental responsibilities to The Nature Conservancy, which is an organization whose sole mission and business model is the management of lands placed in conservancies and trusts. Thus, they are the beneficiaries of dedicated open spaces and are naturally inclined to limit and preclude land development. SCAG's staff thus chose as the leader of the Greenprint effort an entity that is inherently biased when it comes to marshalling and balancing the many competing factors that must be carefully weighed in any sound land use decision-making. SCAG's choice of the The Nature Conservancy to lead the Greenprint effort is impolitic and has the appearance of prejudicing the Greenprint process. SCAG's staff must now employ a higher standard of care to assure that all other interests and stakeholders are heard and respected, that land use data sets in Greenprint are balanced, and that data is properly vetted, especially for scientific valididty and acceptance, before proceeding to a final Greenprint.

Although the mitigation measure denominated SMM BIO-2 calls for a "multi-year effort" to marshal "best available scientific data," four weeks ago, SCAG's staff reported out to stakeholders interested in the Greenprint process that it and The Nature Conservancy have already gathered 166 different data sets which they propose should all potentially overlie land use planning in the SCAG region. Generally (ignoring specifics at this point), the sources and qualities of many of these data sets are problematic by degree. Many of them are products of neither meaningful public processes nor the careful balancing that realistically must adhere to sound land use decision-making. Concerning the 166 data sets, a quick review indicates that 21 were compiled by non-governmental organizations (having their own agendas and biases), 14 were compiled by academics (potentially the same), and 38 reflect various constraints and data sets compiled over time by SCAG's staff. Concerning the latter, some are the products of SCAG's ad hoc working groups, which are typically populated through self-selection and often by single-issue advocates having different levels of real-world land use policy expertise. Such products cannot serve as substitutes for the kind of informed factual analysis and careful balancing that takes place within the respective local jurisdictions when they undertake land use decisionmaking. That is why it is particularly troubling that the 166 different data sets currently proposed to populate the Greenprint do not include locally-approved general plans and land use designations, which are perhaps the most important and relevant data of all. This cannot be regarded as consistent with SCAG's often-repeated pledge to respect and adhere to local control in land use planning.

Therefore, we urge SCAG to consider several options that should be pursued concerning the further development and ultimate use of the Greenprint, as follows:

- o First, Greenprint can and should be appropriately limited in terms of its spatial applicability. Specifically, within the SCAG region, *Greenprint should apply only where the respective local jurisdiction has identified areas as open space/agricultural land*. Such a spatial limitation in terms of the Greenprint's applicability is consistent with the evolution of the relevant mitigation measures (SMM BIO-2 and SMM AG-2) which led to its formal adoption in connection with Connect SoCal last year.²
- O Stating the same solution differently, the Greenprint should have no applicability to areas where the relevant local jurisdiction has identified land as suitable for development. Specifying such a limitation on the applicability of the Greenprint is needed so that local governments will be free to redesignate developable land for housing, infrastructure, and other appropriate uses. Such latitude is needed, given that local governments must work to meet RHNA allocation mandates, and otherwise take ongoing steps to address the housing shortage crisis in the region. Similarly, Greenprint should have no applicability where further land use approvals can and should be readily anticipated, such as within spheres of influence, where local governments may have dormant, but foreseeable, land use discretion.
- o If the above-stated option (limiting the spatial applicability of the Greenprint) is not adopted, then the Greenprint foreseeably can and will be abused by the opponents of growth, infrastructure, and housing to attack general plans and projects under the California Environmental Quality Act (CEQA), which requires consideration and discussion (rationalization) of the consistency of approvals with regional plans.³ In other words, SCAG should not elevate each of the 166 potential data sets thus far identified by SCAG's staff to constitute 166 separate points of contention for vexatious litigants to grasp upon and advance. Nor should local governments be forced to marshal substantial evidence to counter each of the potentially 166 or more data sets, or their countless respective underpinnings in order to amend or even to maintain and reconfirm or effectuate their existing land

² Prior to being finalized and approved by the Regional Council, the penultimate draft of SMM BIO-2, in particular, expressly discussed using the Greenprint to identify infill and redevelopment opportunities, thus implying that the Greenprint might overlie developable areas and even already developed areas other than areas theretofore identified by the local jurisdiction as open space and agricultural lands. The implication was removed from SMM BIO-2 as ultimately expressed.

³ CEQA Guidelines section 15125(d) generally requires local jurisdictions acting as lead agencies to discuss and rationalize "any inconsistencies between the project and regional plans."

use plans and designations. Unless an appropriate spatial limitation on the Greenprint's applicability is put in place to protect local jurisdictions' existing, approved plans and visions, the Greenprint will be used by foes of land uses to undermine and negate plans and approvals based on an endless kitchen sink of considerations, some of which by degree are dubious or merely arguable.

o If the development and applicability of Greenprint is properly constrained and its underlying data is limited to that which is appropriate for its purpose, then additional data sets that were not appropriate for inclusion in Greenprint may still be made available by SCAG for strictly informational purposes through its online mapping and data sets. In this way, additional data could be made available, but without any prejudicial effect under CEQA. The data sets that are being proferred by various non-governmental organizations and academics for potential inclusion should be excluded, however, if and to the extent they were compiled and published without undergoing the kinds of public participation processes that governmental agencies must administer.

If SCAG were ultimately to refuse to qualify and limit the Greenprint as recommended above, then the Greenprint will constitute a radical expansion of SCAG's level of detailed prescription over local land use decisions, undertaken under the guise of conserving habitat and agricultural lands. This is easily understood when one considers SCAG's 2016 RTP/SCS, and particularly Appendix 10 thereto, entitled "Natural and Farm Lands." In that 2016 technical appendix, SCAG adopted a delineation of the SCAG region wherein they designated all privately owned, undeveloped land as one of three types: low, medium, or high value habitat. Importantly, even where SCAG labeled land as "high value habitat" back in 2016, any such labeling could be dealt with very easily and locally by undertaking or having in hand a local or project-specific habitat study, whereby superior local knowledge based on presence would speedily prevail. Therefore, SCAG's 2016 RTP/SCS delineations and the labeling of natural lands by their supposed habitat value did not create any Herculean CEQA challenges that might undermine, hamstring, or reverse local land use decision-making. For the reasons discussed above, however, if our concerns stated above were to fall on deaf ears, then the Greenprint as it is now unfolding, with its 166 potential data sets (so far), and with SCAG's staff seemingly intent upon applying these many data sets to every speck of land in the region, will create an infinite number of potential CEQA challenges to development, infrastructure, and housing.

⁴ SCAG's 2016 Natural and Farm Lands technical appendix, at page 3, explained that SCAG's habitat delineation was based on its own, internal analysis of "more than 70 GIS databases." The discussion and context suggest that these were mostly data sets published by the California Department of Fish and Wildlife and the United States Fish and Wildlife Service – which constitute data that are routinely applied to local land use decisions.

In light of the concerns stated above, we respectfully request that SCAG Leadership and the Regional Council take charge of the Greenprint process. In doing so, we ask the Regional Council to move the Greenprint forward in a manner and scope that is consistent with SCAG's mitigation measures (SMM BIO-2 and SMM AG-2) that call for its establishment. Through the Regional Council's involvement, SCAG must assure that the Greenprint will not conflict with local governments' existing land use plans and prerogatives. The result should be a Greenprint that is focused appropriately on the natural and agricultural lands most suitable for conservation and preservation.

We greatly appreciate SCAG's attention to the issues raised in this letter. We look forward to working with you over the weeks and months ahead to ensure that the SoCal Greenprint is appropriately crafted.

Sincerely,

Richard Lambros, Managing Director Southern California Leadership Council



Tracy Hernandez, Chief Executive Officer
Los Angeles County Business Federation (BizFed)



Strengthening the Voice of Business Since 2008

Lucy Dunn, President & CEO
Orange County Business Council (OCBC)



Maria Salinas, President & CEO Los Angeles Area Chamber of Commerce



Paul Granillo, President & CEO
Inland Empire Economic Partnership (IEEP)



Jon Switalski
Jon Switalski, Executive Director
Rebuild SoCal Partnership



Ray Baca, Executive Director Engineering Contractors' Association (ECA)



Willi R. mai

William R. Manis, President & CEO San Gabriel Valley Economic Partnership



Mario Rodriguez, Chairman Hispanic 100



Donna Duperron, President & CEO
Torrance Area Chamber of Commerce



Bradley Kimball

Bradley Kimball, Executive Vice President Southern California Contractors Association (SCCA)



Ivan Volschenk, President & CEO Santa Clarita Valley Chamber of Commerce



Jeremy Harris, President & CEO Long Beach Area Chamber of Commerce



Barbara Thomas, Executive Director
South Orange County Economic Coalition





Louise Lampara, Executive Director Ventura County Coalition of Labor, Agriculture and Business (CoLAB)



Timothy Jemal, Chief Executive Officer

NAIOP SoCal





Mike Lewis, Senior Vice President Construction Industry Air Quality Coalition (CIAQC) and Construction Industry Coalition on Water Quality (CICWQ)



Andrew W. Gregson, President & CEO North Orange County Chamber of Commerce





August 23, 2021

The Honorable Clint Lorimore President, Regional Council Southern California Association of Governments (SCAG) 900 Wilshire Blvd., Suite 1700 Los Angeles, CA 90017

Re: SoCal Greenprint Initiative

Dear SCAG President Lorimore,

On August 9th, the International Panel on Climate Change announced new findings that climate disruptions are widespread, rapid, and intensifying. While the report's findings were dire, the message was clear: immediate proactive action is needed to mitigate the increasing threats of the climate crisis. Meanwhile, disadvantaged communities – which consist primarily of low-income earners and people of color, continue to suffer disparate impacts from health-harming pollutants. The twin threats of climate and dirty air puts the quality of life, health and lives of California's most vulnerable residents in peril.

We urge you to keep the SoCal Greenprint project on track as it is an important asset in the effort to build an economically vibrant and sustainable region. The SoCal Greenprint provides the information and resources needed to make smarter and more equitable decisions, improving the sustainability of our environment and economic systems while planning for growth. Given the challenges that lie ahead, planning has to be smarter and focused on protecting community health and our treasured natural resources.

The SoCal Greenprint does not create new data or regulations. Instead, it makes it easier to understand how to best integrate the environment and into future growth and development. By understanding where existing infrastructure, such as sewage lines, are located, developers can see where it is cheaper and more efficient to build new projects. Knowing where groundwater sources are located can help developers understand how to incorporate water quality features into project designs, resulting in community support for projects and ensuring vital natural resources are protected. City officials can use the data on tree canopies and the urban heat island effect to better understand where more trees are needed.

Many of the disproportionate impacts facing disadvantaged communities are rooted in both poor land use decisions and historical discrimination. As local governments and developers design the future of our communities, data can help us make better and more equitable decisions. Southern California has no time to waste in proactively building for a better future. Heat waves, wildfires and chronic poor air quality have made it clear the climate crisis is a challenge that requires data, action, and visionary leadership.

We urge you to continue moving the SoCal Greenprint along and make this invaluable resource available for all who are responsible for building a vibrant, healthier future for our region.

Thank you,

Chris Chavez

Deputy Policy Director

August 20, 2021



Honorable Clint Lorimore President, Regional Council Southern California Association of Governments 900 Wilshire Blvd., Suite 1700 Los Angeles, CA 90017

Re: SoCal Greenprint Initiative

Dear SCAG President Lorimore,

Communities for a Better Environment (CBE) is pleased to submit this letter of support for the completion of the SoCal Greenprint. CBE is a nationally recognized environmental justice (EJ) organization that works to defend the rights of low-income communities of color most impacted by environmental contamination and pollution in California. For more than three decades CBE has organized families from the Harbor Area, South East Los Angeles, East Oakland and Richmond communities to ensure that local and state agencies address efforts in pollution prevention-reduction and building green sustainable communities. CBE provides technical, legal, storytelling, civic engagement, and organizing resources to fully equip community members to create policy and long-lasting change.

We support the SoCal Greenprint and applaud the Southern California Association of Governments for developing a free, interactive, and easy-to-use resource for constituents like ourselves. The SoCal Greenprint is an important project that will help Southern California continue to be a leader and develop a vision for the future of the region that is committed to both economic vibrancy and environmental stewardship. We strongly urge SCAG to keep the project on track for a Fall 2021 launch.

Access to data and information is essential in making smart decisions about the future of our communities. As potential users of the SoCal Greenprint, we applaud SCAG's leadership for taking more than 100 sources of already publicly-available data and converting them into a useful tool that helps stakeholders visualize how to build healthier communities. As extreme weather, air quality, wildfires and drought become increasingly daily challenges, we expect our local leaders to seek the best tools to ensure that Southern California is prepared and resilient for the challenges that we know lie ahead. The SoCal Greenprint can be one of those crucial tools to help us prepare for these challenges.

We especially find value in the addition of an equity section that will allow us to understand how to best plan for growth that addresses the environmental injustices certain communities have disproportionately faced for far too long, such as challenges that threaten health and safety. A vibrant future for these communities is coupled with our ability to prepare for the effects of climate change. The SoCal Greenprint can help us do so in a way that makes it possible for every Southern Californian to thrive.

We want to reiterate our support for the completion of the SoCal Greenprint. We encourage SCAG to continue its leadership in demonstrating that growth and sustainability are not incompatible, but essential for a vibrant future.

Thank you,

80

Milton Nimatuj Southern California Program Director

Construction Industry Air Quality Coalition Comments on SCAG GreenPrint Program Michael Lewis August 24, 2021

I want to express our serious concerns about the construction of the GreenPrint data and its ultimate use.

A great deal of land is held in this region as AG land. It is not used for that purpose, but it becomes a holding zone for land until it is acquired for other uses designated and consistent with community and general plans.

Applying layer, upon layer, upon layer of limitations is not going to help us meet our housing, employment, transportation, or open space goals.

Trying to apply it to some properties and not others is not a realistic application of the data and that is not how it will ultimately be used despite SCAG's disclaimers.

These layers of data are weaponizing the land use process to impede any alternative use of these lands. That will be the real effect of this exercise and it is the goal of some of the advocates.

Shouldn't this data have to meet some minimal test for accuracy or veracity?

Shouldn't there have been some peer review?

Shouldn't it have been subjected to some public review and vetting process?

Accepting raw data from a reasonably biased source is not a sustainable planning process.

Applying these limitations and burdens, and that is what they are—not one of these layers represents an opportunity—to private property without the owner's knowledge or opportunity to refute the accuracy seems entirely unfair and well beyond the scope of SCAG's authority and responsibility.

It also tramples all over the rights of property owners.

Everyone of these layers was created by someone for a specific purpose. Not one of those purposes was more housing, more jobs, more mobility or more recreation.

Where are the priorities in this effort?

Shouldn't all this data be weighted and counterbalanced with the needs of the region?

Elevating the wants of a few special interests without considering the needs of the region and its residents is not providing a useful service or tool for policy makers.

I hope you'll pause this effort and let's step back to the purpose for this effort and craft some objectives that will help the region meet all its goals; not just the narrow objectives of a small group of advocacy organizations looking for a hammer to use in their pursuit of limiting development throughout the region.



Affiliated Federations

ANÁHUAK Youth Soccer Association

Federación de Clubes y Asociaciones de Michoacán (FEDECAMIN)

Federaciones Colima USA (FEDECOL)

Federación Duranguense USA

Federación de Guanajuatenses

Federación de Hidalguenses en California

Federación de Nayaritas en Estados Unidos (FENAY-USA)

Federación Sonora USA

Fraternidad Sinaloense de California, INC (FSC)

Mujeres Unidas Sirviendo Activamente (MUSA)

Organización Regional de Oaxaca (ORO)

Los Ángeles Main Office

125 Paseo de la Plaza Suite 101 Los Ángeles, CA. 90012 T: 213.417.8390

Coachella Office

1515 Sixth St. Coachella, CA 92236 T: 760.464.8015

www.cofem.org

Educating today's Latino Families to be Tomorrow's Leaders

August 24, 2021

Honorable Clint Lorimore President, Regional Council Southern California Association of Governments 900 Wilshire Blvd., Suite 1700 Los Angeles, CA 90017

Re: SoCal Greenprint Initiative

SCAG President Lorimore,

We support the SoCal Greenprint and applaud the Southern California Association of Governments for developing a free, interactive, and easy-to-use resource for constituents like ourselves. The SoCal Greenprint is an important project that will help Southern California continue to be a leader and develop a vision for the future of the region that is committed to both economic vibrancy and environmental stewardship. We strongly urge SCAG to keep the project on track for a Fall 2021 launch.

Access to data and information is essential in making smart decisions about the future of our communities. As potential users of the SoCal Greenprint, we applaud SCAG's leadership for taking more than 100 sources of already publicly-available data and converting them into a useful tool that helps stakeholders visualize how to build healthier communities. As extreme weather, air quality, wildfires and drought become increasingly daily challenges, we expect our local leaders to seek the best tools to ensure that Southern California is prepared and resilient for the challenges that we know lie ahead. The SoCal Greenprint can be one of those crucial tools to help us prepare for these challenges.

We especially find value in the addition of an equity section that will allow us to understand how to best plan for growth that addresses the environmental injustices certain communities have disproportionately faced for far too long, such as challenges that threaten health and safety. A vibrant future for these communities is coupled with our ability to prepare for the effects of climate

change. The SoCal Greenprint can help us do so in a way that makes it possible for every Southern Californian to thrive.

We want to reiterate our support for the completion of the SoCal Greenprint. We encourage SCAG to continue its leadership in demonstrating that growth and sustainability are not incompatible, but essential for a vibrant future.

Best,

Sendy Barrows Conservation Program Assistant 1515 Sixth St. Coachella, CA 92236

sbarrows@cofem.org

(760) 984-2724

From: Diamond Bar-Pomona Valley Sierra Club Task Force

Sent: Tuesday, August 24, 2021 5:40 PM

To: SCAG Green Region

Subject: Public Comment Aug. 24, 2021 Greenprint Hearing

TO: Southern California Association of Governments

RE: Receive Written Public Comments for Public Hearing: Greenprint

To Whom It May Concern ---

My name is Cynthia Robin Artish Smith. I am the chair of the Diamond Bar - Pomona Valley Sierra Club, Angeles Chapter. We are part of the Natural and Farmlands Coalition that supported SCAG's Connect SoCal.

Our support occurred, in part, because of *your* prioritization of conservation in the solutions to achieving sustainable communities. I am here today to support the SoCal Greenprint because of the many benefits it offers the public, decision makers, developers, and planners.

The geography we work with in our area, straddles the Los Angeles and San Bernardino County line. Unfortunately, planners typically only look at the geography they are in and not the entire picture. For example, Diamond Bar's planning stays in Diamond Bar and Los Angeles County—even though some of the connected natural lands here are in Chino Hills, in San Bernardino County.

The regional context of this tool will provide immeasurable value to those of us working in geographies that span multiple jurisdictions.

It is also critically important to provide the entire picture for the SCAG region—not just what's already been conserved or the "what's left" picture.

Even if lands are entitled for a land use other than conservation, the decision to build can *change*. For example, look no further than Orange County, where The Irvine Company chose to donate 20,000 acres of its land, some of which was entitled in Anaheim for housing. This land became the Irvine Ranch Open Space owned and managed by OC Parks.

This is why it is important to keep the entire suite of lands (developed/undeveloped, natural and not) on the map. The context of preserved lands, development, transportation corridors, and possible opportunities for infill or conservation is critically important for the regional view.

Many of us completed the online survey to support the Greenprint layers, and again I offer my full support. Each and every master category sheds light onto an important topic that is relevant to both the natural *and* built environments. We hope the Building Industry Association paid particular attention to this commenting opportunity, which was offered because of its concerns.

In conclusion, planning in a vacuum is *never* a good idea. The inclusivity, accessibility, and regional nature of this information makes the tool valuable to many types of stakeholders.

Thank you for your time and for listening to the many stakeholders that have been engaged in this project for years.

Respectfully Submitted,



C. Robin Smith, Chair 324 S. Diamond Bar Blvd. #230 Diamond Bar, CA 91765

https://angeles.sierraclub.org/conservation

Find Us on Facebook

Endangered Habitats League DEDICATED TO ECOSYSTEM PROTECTION AND SUSTAINABLE LAND USE



August 20, 2021

Honorable Clint Lorimore President, Regional Council Southern California Association of Governments 900 Wilshire Blvd., Suite 1700 Los Angeles, CA 90017

RE: SoCal Greenprint Initiative - Support

Dear President Lorimore and Members of the Regional Council:

Endangered Habitats League (EHL) supports the Greenprint. We are a Southern California regional conservation group dedicated to ecosystem protection, sustainable land use, and collaborative conflict resolution.

Over 30 years, we have been part of many endeavors to reconcile environmental and economic interests, particularly housing. Examples are the General Plan in Riverside and Los Angeles Counties, multiple species conservation plans in Orange, Riverside, and Los Angeles Counties, and advanced mitigation for the Orange County Transportation Authority. Currently, we co-chair the San Bernardino County Environment Element, along with the BIA.

In all efforts, stakeholders have reached remarkable consensus on accommodating housing and infrastructure and protecting the environment. The foundation for this consensus has always been in mutually accepted, good information, whether that be biological information or housing projections. The Greenprint is such a source of information. It can provide input for decision-making so that better planning results.

The Greenprint will serve all interests well, and will help identify the best locations for needed housing development. Thank you for your consideration.

Yours truly,

Dan Silver

Executive Director



August 23, 2021

Submitted via email to: <u>SCAGGreenRegion@scag.ca.gov</u>

Attn: SoCal Greenprint Team Southern California Association of Governments (SCAG) 900 Wilshire Blvd., Ste. 1700 Los Angeles, CA 90017

RE: Comments on the SoCal Greenprint

Dear SCAG Greenprint Team:

Friends of Harbors, Beaches and Parks (FHBP) has been engaged with SCAG for many years. In 2012, we formed a coalition that promoted natural lands policies and regional advance mitigation programs (RAMPs) at the SCAG level. These policies were ultimately adopted by SCAG leadership in the 2012 Regional Transportation Plan and Sustainable Communities Strategy (RTP/SCS). We advanced support of the RTP/SCS again in 2016 with a bigger coalition. In 2020, we were able to gain a broader, more inclusive, and geographically diverse coalition for Connect SoCal. The Coalition is submitting its own Greenprint support letter. This letter serves to communicate FHBP's concerns about delaying the development of this web-based tool.

We are deeply concerned about the recent attempts to end the development and release of the SCAG Greenprint for the following reasons:

- 1. The Greenprint is included in the Program Environmental Impact Report and Environmental Impact Statement. This is a legally binding commitment made by SCAG to reduce the impacts of the RTP/SCS.
- 2. The Greenprint has been envisioned since the 2016 RTP/SCS and has broad support. The concerns of the Building Industry Association (BIA) should have been raised in 2016 or in 2020 when this document was being considered and/or during any of the nine meetings held by the Natural and Farmlands Working Group.
- 3. Conservation of natural lands (parks/open space) is a designated land use and zone. Housing and infrastructure are also designated land uses and zones. These are not conflicting positions; they are all included on the map and belong there *together*.
- 4. The existing SCAG HELPR tool looks for potential infill or refill sites for the 6th cycle of the Regional Housing Needs Assessment. The conservation community didn't attempt to end this tool when it was released. We recognize housing and natural land preservation must co-exist. Why can't the BIA understand this?
- 5. We cannot build our way to a better climate, smarter cities, and more transit friendly neighborhoods. Natural lands and farmland preservation *can* help achieve a more sustainable future. Habitat and soil both sequester carbon and protect the land from future

- conversion to urban uses that increase greenhouse gas emissions and vehicle miles traveled.
- 6. All of Southern California's landscapes (developed/undeveloped and preserved/unpreserved) must be included in the map. The context of preserved lands, development, transportation corridors, and possible opportunities for infill or conservation is critically important for the comprehensive view. Ensuring the entirety of the region is included *is the regional context necessary for cross jurisdictional evaluation*. Without it, you are simply back to siloed planning with cities and counties.

For these reasons and more, we again support the SoCal Greenprint.

Further, having a representative on the Greenprint Steering Committee has been extremely beneficial for Orange County, our Green Vision Coalition, and the broader region. We thank you for the opportunity to serve.

To conclude, we urge SCAG to continue the commitments made and finish the Greenprint this fall.

Thank you,

Michael Wellborn

President



August 23, 2021

Honorable Clint Lorimore President, Regional Council Southern California Association of Governments 900 Wilshire Blvd., Suite 1700 Los Angeles, CA 90017

Re: SoCal Greenprint Initiative

Dear SCAG President Lorimore,

As a natural resources conservation organization, we are reaching out to thank the Southern California Association of Governments for its visionary move to sponsor the development of the SoCal Greenprint project. We strongly urge the organization to keep the project on track for a Fall 2021 launch.

There is no question that Southern California as a region will continue to expand and develop in the years to come. Southern California needs additional housing and transportation services to help it continue to be an economically vibrant region. The Inland Empire Resource Conservation District (IERCD) is a supporter of the SoCal Greenprint because it elevates existing data to help decision makers and stakeholders like ourselves understand how to best integrate nature into the future growth and development of the region. As a public agency that works to promote conservation of natural resources in partnership with residents, municipalities, and other organizations, this tool would be a great asset in our efforts to identify projects that would increase our region's fire resiliency, food security, habitat connectivity, and opportunities to access open space.

The SoCal Greenprint is a tool that is in line with SCAG and the region's leadership in ensuring that our continued growth is done so in a sustainable way that prepares our communities for the climate challenges that lie ahead. As a region, Southern California is connected by watersheds, wildlife corridors, air quality issues and economic activity that is not constrained by jurisdictional boundaries. The SoCal Greenprint will help our organization and others overcome those boundaries to promote smart regional planning that also makes sense locally. We appreciate the opportunity to leverage the SoCal Greenprint's data to understand how to better plan and prepare for a collective future of growth and environmental leadership.

We appreciate the opportunity to express our support for the continued development of the SoCal Greenprint as part of the August 24 public hearing. We urge you to take the feedback collected to strengthen the tool and develop the resource we need for sustainable growth in Southern California.

Sincerely,

Susie Kirschner, Conservation Programs Manager Inland Empire Resource Conservation District

skirschner@iercd.org

(909) 307-4934

LA CONSERVATION CORPS

Mailing Address P.O. Box 861658, Los Angeles, CA 90086-1658

Transforming Youth. Enhancing Communities.

August 20, 2021

Honorable Clint Lorimore President, Regional Council Southern California Association of Governments 900 Wilshire Blvd., Suite 1700 Los Angeles, CA 90017

Re: SoCal Greenprint Initiative

Dear SCAG President Lorimore,

We support the SoCal Greenprint and applaud the Southern California Association of Governments for developing a free, interactive, and easy-to-use resource for constituents like ourselves. The SoCal Greenprint is an important project that will help Southern California continue to be a leader and develop a vision for the future of the region that is committed to both economic vibrancy and environmental stewardship. We strongly urge SCAG to keep the project on track for a Fall 2021 launch.

Access to data and information is essential in making smart decisions about the future of our communities. As potential users of the SoCal Greenprint, we applaud SCAG's leadership for taking more than 100 sources of already publicly-available data and converting them into a useful tool that helps stakeholders visualize how to build healthier communities. As extreme weather, air quality, wildfires and drought become increasingly daily challenges, we expect our local leaders to seek the best tools to ensure that Southern California is prepared and resilient for the challenges that we know lie ahead. The SoCal Greenprint can be one of those crucial tools to help us prepare for these challenges.

We especially find value in the addition of an equity section that will allow us to understand how to best plan for growth that addresses the environmental injustices certain communities have disproportionately faced for far too long, such as challenges that threaten health and safety. A vibrant future for these communities is coupled with our ability to prepare for the effects of climate change. The SoCal Greenprint can help us do so in a way that makes it possible for every Southern Californian to thrive.

We want to reiterate our support for the completion of the SoCal Greenprint. We encourage SCAG to continue its leadership in demonstrating that growth and sustainability are not incompatible, but essential for a vibrant future.

Thank you,

DocuSigned by:

Wundy Butts
3430E70CC0CD419...

Wendy Butts
Chief Executive Officer

SCAG Board/Committee,

Thank you to SCAG for the opportunity to provide feedback and voice support for the continuation of the SoCal Greenprint project. My name is Brittany Rivas, Community Organizer with the Los Angeles Alliance for a New Economy.

At LAANE, we believe that data is the foundation of smart decision making that makes the stakes, opportunities and benefits clear. Access to information is especially important as we embark on the important effort to shape the future of a six-county region. We need to make decisions about where housing growth will occur, where we will place parks and green space so that people have the resources they need for healthy living, and amid a drought, how we will protect valuable resources like clean water. The SoCal Greenprint will be an invaluable asset in getting a baseline understanding of the issues that need to be considered as the region grows and develops amid what we know will be increasingly concerning climate change challenges.

For our campaigns, we use data to understand how to maximize the public good and ensure that underserved communities get a fair chance to succeed and thrive. That is why we are especially eager to see the completion of the equity section that puts an important lens on how our most impacted residents are experiencing environmental injustices and threats from climate change.

We encourage SCAG to finalize the SoCal Greenprint and make this important resource available to the stakeholders who will be shaping the intertwined future of our region.

From: Maria del C Lamadrid

Sent: Tuesday, August 24, 2021 5:09 PM

To: SCAG Green Region

Subject: Public comment in support of the SoCal Greenprint

Hello,

Thank you for giving the public the opportunity to provide comments on the SoCal Greenprint. My name is María Lamadrid, a concerned citizen who previously had the pleasure and joy of supporting community members along the LA River as the area developed in the City of Los Angeles.

During my time working to understand the impact of urban renewal as part of the Northeast Los Angeles Riverfront Collaborative Visioning Plan team, I can attest that the SoCal Greenprint is the kind of tool that would have truly helped promote access to affordable housing, increase transportation options while also protecting the natural ecosystem of our community.

We had the resources, time and interest to drive an effective holistic process. Yet a tool like the SoCal Greenprint would have really lower the threshold of participation for many in the community to advocate for and participate in the urban planning process. Do not leave other small community groups without the resources to steer effective urban growth.

We must take immediate action to continue the vital work of releasing the SoCal Greenprint. Thinking that development and conservation are mutually exclusive is an antiquated idea that will bring harm now and to future generations. If the Covid-19 crisis has made even more clear is that we live in a period of constant change where not inaction has grave consequences.

Housing, transportation, public health, and climate are intersectional issues that, when not addressed holistically, impact those at the margins. Not continuing forward with the commitment to complete the SoCal Greenprint as envision is truly an equity and self-realization injustice.

I urge the council to publicly back the SoCal Greenprint.

Maria del Carmen Lamadrid

August 24, 2021

Honorable Clint Lorimore President, Regional Council Southern California Association of Governments 900 Wilshire Blvd., Suite 1700 Los Angeles, CA 90017

Re: SoCal Greenprint Initiative

Dear SCAG President Lorimore,

As a 5013c desert conservation organization which has to date conserved over 100,000 acres of fragile and unique desert lands within the California Desert Conservation Area, we are reaching out to thank the Southern California Association of Governments for development of the SoCal Greenprint project.

As potential users of the SoCal Greenprint, we applaud SCAG's leadership for taking more than 100 sources of already publicly-available data and converting them into a useful tool that helps stakeholders visualize how to conserve and protect our invaluable desert ecosystems and landscapes. As development pressures, wildfires and climate change become increasingly greater threats, we expect our local leaders to seek the best tools to ensure that Southern California is prepared and resilient for the challenges that we know lie ahead. The SoCal Greenprint can be one of those crucial tools to help us prepare for these challenges. Specifically, we would request map layers to include boundaries for the California Desert Conservation Area; wildlife corridors and habitat; and desert landscapes that have been identified as having high biological diversity and importance for conservation.

As a region, Southern California is connected by National Parks and wilderness areas, wildlife corridors, conservation areas and economic activity. The SoCal Greenprint will help to promote smart regional planning that also makes sense to promote environmental conservation.

We urge you to take the feedback collected to strengthen the tool and develop the resources we need for sustainable growth in Southern California.

Thank you,

Susy Boyd Public Policy Coordinator Mojave Desert Land Trust



August 13, 2021

Mr. Kome Ajise Executive Director Southern California Association of Governments 900 Wilshire Blvd., Suite 1700 Los Angeles, CA 90017

RE: SoCal Greenprint Comments

Dear Executive Director Ajise,

Orange County Business Council (OCBC), the leading voice of business in Orange County, appreciates the opportunity to comment on the development of the SoCal Greenprint. OCBC thanks the Regional Council for responding to feedback from experts in the business and development community and other key stakeholders in Southern California and allowing for additional time to review the Greenprint and provide feedback to SCAG. Amendments are needed to ensure the Greenprint is a successful land use tool without hindering housing production.

As you know, Southern California is suffering from a housing crisis. OCBC's "2019-20 Workforce Housing Scorecard" found that Orange County has an existing shortfall of 58,000 units. This shortfall will likely grow to over 114,000 units unless housing production can meet new job growth and population growth. Given the severity of the region's housing needs, it is crucial that new obstacles to housing production are not introduced—whether intentional or unintentional.

The Greenprint is described as a "strategic conservation mapping tool" to "protect, restore, and enhance natural lands, public greenspace, working lands, and water resources." While OCBC supports this goal, it must be balanced with the SCAG region's dire housing needs. As currently drafted, Greenprint's Proposed Data Layer List includes multiple data sources that lack the credibility to be considered scientific, yet by adding them to Greenprint, they could be seen as more legitimate than they are. As expressed from multiple speakers who are experts in this field during SCAG's Regional Council meeting on July 1, 2021, this data could be used in California Environmental Quality Act (CEQA) litigation resulting in detrimental, unintended consequences for housing or transportation projects. CEQA litigation abuse is already significant roadblocks for developers; adding another way for housing opponents to bolster CEQA lawsuits by citing the Greenprint's data as scientific would be counterproductive to SCAG's Regional Housing Needs Assessment (RHNA) and the region's holistic housing efforts. Instead, OCBC recommends SCAG only include data from official government sources in the Greenprint. OCBC also urges SCAG to continue notifying all stakeholders of all changes to data, maps and constraints within the Greenprint and their sources in real time. OCBC supports these and other recommendations provided by the building industry and encourages SCAG to continue working with Orange County stakeholders to ensure our shared goals for housing, transportation, and sustainability are mutually achievable.

Thank you for your consideration and we look forward to revising the Greenprint further to create a tool that has the support of housing, business, transportation, conservation and local government stakeholders.

Sincerely,

Jonnifor Word

Senior Vice President of Advocacy and Government Affairs

From: Warren Whiteaker

Sent: Friday, August 13, 2021 11:12 AM

To: SCAG Green Region < scaggreenregion@scag.ca.gov>

Subject: Comments on Proposed Data Layer List

Please see comments below on data layers. Most comments note a broken link.

#	Theme	Data Name	Comment
1	Agriculture and Working Lands	Farmland Mapping and Monitoring Program	Both URLs listed in "Additional Information" are broken links
5	Agriculture and Working Lands	Community Gardens	Consider additional instructions on how to access community gardens layer. Unclear if the layer is available from provided link
6	Agriculture and Working Lands	Agritourism Locations	Only cheese and wine links work
19	Built Environment	Riverside County eRED	Second URL is broken link
20	Built Environment	Imperial Overlay	URL is broken link
21	Built Environment	San Bernardino Renewable Energy Element	URL requires access; returns 403 error
31	Vulnerabilities and Resilience	Fire Hazard Severity Zone	URL is broken link
36	Vulnerabilities and Resilience	Alquist-Priolo Faults	Requires ArcGIS login to access site
49	Context/Water Resources	Water Service Districts	URL is broken link
70	Context	County Boundaries	URL is broken link
80	Environmental Justice, Equity, and Inclusion	Trails - CA State Parks	Link returns a runtime error; potential broken link
91	Environmental Justice, Equity, and Inclusion	National Historic Trails	Second and third URLs are broken links
92	Environmental Justice, Equity, and Inclusion	Trails - Orange County	URL is broken link
94	Environmental Justice, Equity, and Inclusion	Priority growth areas	First URL requires ArcGIS login to access site
104	Environmental Justice, Equity, and Inclusion	Urban Displacement	URL is broken link
106	Environmental Justice, Equity, and Inclusion	Trails - Ventura County	Requires ArcGIS login to access site
125	Habitat and Biodiversity	Resilient Connected Network (All)	Middle URL is broken link

Thanks, Warren

Warren Whiteaker | he/him Principal Transportation Analyst Long-Range Planning & Corridor Studies Orange County Transportation Authority

Together, We Move Orange County Forward

The information in this e-mail and any attachments are for the sole use of the intended recipient and may contain privileged and confidential information. If you are not the intended recipient, any use, disclosure, copying or distribution of this message or attachment is strictly prohibited. If you believe that you have received this e-mail in error, please contact the sender immediately and delete the e-mail and all of its attachments.

August 23, 2021

Honorable Clint Lorimore President, Regional Council Southern California Association of Governments 900 Wilshire Blvd., Suite 1700 Los Angeles, CA 90017



Re: SoCal Greenprint Initiative

Dear SCAG President Lorimore,

We support the SoCal Greenprint and applaud the Southern California Association of Governments for developing a free, interactive, and easy-to-use resource for constituents like ourselves. The SoCal Greenprint is an important project that will help Southern California continue to be a leader and develop a vision for the future of the region that is committed to both economic vibrancy and environmental stewardship. We strongly urge SCAG to keep the project on track for a Fall 2021 launch.

Access to data and information is essential in making smart decisions about the future of our communities. As potential users of the SoCal Greenprint, we applaud SCAG's leadership for taking more than 100 sources of already publicly-available data and converting them into a useful tool that helps stakeholders visualize how to build healthier communities. As extreme weather, air quality, wildfires and drought become increasingly daily challenges, we expect our local leaders to seek the best tools to ensure that Southern California is prepared and resilient for the challenges that we know lie ahead. The SoCal Greenprint can be one of those crucial tools to help us prepare for these challenges.

We especially find value in the addition of an equity section that will allow us to understand how to best plan for growth that addresses the environmental injustices certain communities have disproportionately faced for far too long, such as challenges that threaten health and safety. A vibrant future for these communities is coupled with our ability to prepare for the effects of climate change. The SoCal Greenprint can help us do so in a way that makes it possible for every Southern Californian to thrive.

We want to reiterate our support for the completion of the SoCal Greenprint. We encourage SCAG to continue its leadership in demonstrating that growth and sustainability are not incompatible, but essential for a vibrant future.

Thank you,

Andrea Vidaurre
Peoples Collective for Environmental Justice



August 23, 2021

Honorable Clint Lorimore President, Regional Council Southern California Association of Governments 900 Wilshire Blvd., Suite 1700 Los Angeles, CA 90017

Re: SoCal Greenprint Initiative

Dear SCAG President Lorimore,

As a climate justice and sustainability organization, the <u>Robert Redford Conservancy for Southern</u> <u>California Sustainability</u> (RRC) would like to thank the Southern California Association of Governments for its visionary move to sponsor the development of the SoCal Greenprint project. We strongly urge the organization to keep the project on track for a Fall 2021 launch.

We support the SoCal Greenprint and applaud the Southern California Association of Governments for developing a free, interactive, and easy-to-use resource for constituents like ourselves. The SoCal Greenprint is an important project that will help Southern California continue to be a leader and develop a vision for the future of the region that is committed to both economic vibrancy and environmental stewardship. We strongly urge SCAG to keep the project on track for a Fall 2021 launch.

Access to data and information is essential in making smart decisions about the future of our communities. Access to a resource like this is indispensable for our students who are researching and innovating on sustainable and balanced approaches to solve complex problems. As potential users of the SoCal Greenprint, we applaud SCAG's leadership for taking more than 100 sources of already publicly-available data and converting them into a useful tool that helps stakeholders visualize how to build healthier communities. As extreme weather, air quality, wildfires and drought become increasingly daily challenges, we expect our local leaders to seek the best tools to ensure that Southern California is prepared and resilient for the challenges that we know lie ahead. The SoCal Greenprint can be one of those crucial tools to help us prepare for these challenges.

We especially find value in the addition of an equity section that will allow us to understand how to best plan for growth that addresses the environmental injustices certain communities have disproportionately faced for far too long, such as challenges that threaten health and safety. A vibrant future for these communities is coupled with our ability to prepare for the effects of climate change. The SoCal Greenprint can help us do so in a way that makes it possible for every Southern Californian to thrive.

We want to reiterate our support for the completion of the SoCal Greenprint. We encourage SCAG to continue its leadership in demonstrating that growth and sustainability are not incompatible, but essential for a vibrant future.

Sincerely,

Susan A. Phillips, Ph.D.
Professor of Environmental Analysis
Interim Director, Robert Redford Conservancy
susan_phillips@pitzer.edu

From: Anna Christensen

Sent: Tuesday, August 24, 2021 4:37 PM

To: SCAG Green Region

Subject: SO CAL Greenprint comment

To: SCAG

Re: So Cal Greenprint

From: Puvungna Wetlands Protectors, Sierra Club's Los Cerritos Wetlands Task Force

SCAG needs to:

1. Include significant tribal sites on the SoCal Greenprint

Tribal reservations

Sacred sites - consult Native American Heritage Commission(NAHC)

Tribal Traditional Properties, Tribal Traditional Landscapes

Names of major original tribal community/village sites

Examples:

- 1. Puvungna Village National Register Site on the campus of CSULB and at Rancho Los Cerritos, also registered as a Sacred Site with the NAHC
- 2. The Los Cerritos Wetlands (part of the Traditional Tribal Landscape of Puvungna)
- 3. The Ballona Wetlands
- 4. Bolsa Chica Mesa and Wetlands
- 5. Kuruvungna spring on the campus of University High School, Los Angeles
- 2. Ensure California Native American representation, input, and outreach

In creating, reviewing, promoting, and implementing SC Greenprint, SCAG must ensure California Native American representation on staff, on Steering, Advisory, and Scientific committees, and in partnerships and rapid assessments. Outreach to tribal communities through governmental agencies and other organizations representing tribal peoples, especially those indigenous to Southern California. Taking direction from indigenous peoples is also far more intelligent and respectful than simply allowing comment ("consultation") on plans designed by, and primarily for, non-natives.

3. Prioritize preservation of natural open spaces and tribal sites over development, including erase and replace "restoration" projects

The preservation of existing natural open spaces is aligned with the protection of California Native American culture, Sacred Sites, tribal lands, and indigenous plants and animals. Prioritizing preservation over restoration may seem counter intuitive until one realizes that restoration projects are increasingly likely to include remove and replace strategies that erase both existing ecosystems and California Native American history.

4.Decolonize

Implement measures ensure that SCAG representatives and staff embrace their responsibilities as caretakers and unlearn mainstream assumptions about land as property, ownership of land/mineral and water rights, right to exploit/pollute air, water, land, and prioritizing expanding the human footprint at the expense of other species and the natural world.



August 19, 2021

Honorable Clint Lorimore President, Regional Council Southern California Association of Governments 900 Wilshire Blvd., Suite 1700 Los Angeles, CA 90017

Dear Mr. Lorimore,

I am writing to confirm my positive experience with and practical utility of the Pajaro Compass framework, its resources, and online tools, which are similar to what is being developed for the SoCal Greenprint Project, when planning transportation infrastructure projects.

I oversee the environmental clearance of two major transportation projects in the Pajaro River Watershed, which includes an area of approximately 1,300 square miles in Southern Santa Clara County and San Benito County. These projects are the U.S.101 Improvement Project (Monterey Road to State Route 129) and State Route 152 Trade Corridor Project. The US 101 Improvement Project consists of widening US 101 from Gilroy to State Route 129, a distance of approximately 7 miles, and reconstructing the U.S. 101/State Route 25 Interchange. The State Route 152 Trade Corridor Project consists of constructing a new 4-lane freeway between U.S. 101 and State Route 156 and providing eastbound truck climbing lanes over Pacheco Pass. Both these projects are located in rural areas with considerable environmental resources including sensitive habitats, special status species, agricultural lands, floodplains, cultural resources, and so on.

When planning such large projects, notable resources such as the Pajaro Compass Network and Pajaro Compass Webmap have proven to be extremely valuable tools. The Network itself provides access to key stakeholders in order to understand public concerns and design constraints during the project planning and engineering phases. I appreciate this engagement as it helps VTA develop the best project possible while considering the concerns of those for whom a project directly or indirectly affects. The Pajaro Compass Webmap includes multiple layers to identify sensitive resources, other environmental concerns, and potential mitigation opportunities. While ground-truthing in formal technical analysis is required during project development, the Webmap provides an excellent overview and starting point to identify these resources at both the local and regional scale.

VTA is an independent special district that provides sustainable, accessible, community-focused transportation options that are innovative, environmentally responsible, and promote the vitality of our region. VTA fully supports the Pajaro Compass Network and use of the Webmap and other resources developed as part of the overall framework. The development and implementation of the SoCal Greenprint Project should provide equivalent benefits to planners, designers, and decision-makers of public and private projects in the region for which the Greenprint serves.

Sincerely,

Ann Calnan (electronically signed)

Ann Calnan Manager, VTA Environmental Programs (408) 321-5976 Honorable Clint Lorimore
President, Regional Council
Southern California Association of Governments
900 Wilshire Blvd., Suite 1700
Los Angeles, CA 90017

Re: SoCal Greenprint Initiative August 17, 2021

Dear SCAG President Lorimore,

Southern California is a region that needs additional housing and public transportation services. The SoCal Greenprint is an additional tool that enables understanding the region's resources and their importance to human well-being and thus an important planning guide. Southern California will likely add population growth, the SoCal Greenprint provides the resources necessary to ensure this development happens in a way that is more socially, environmentally, and economically sustainable. The tool helps to assist the Southern California Association of Governments and California to guide the development of healthy cities and places for all.

The SoCal Greenprint can help provide the analysis such that proposed projects are built to mitigate some of the environmental challenges we know lie ahead and protect the region's many resources. To date, development has occurred largely with little forethought of impacts. The development, for example, on the region's alluvial fans, has exposed people to fire and flood, as well as having reduced ground water infiltration. Extensive development in the wildland/urban interface has unnecessarily exposed people to danger and fire fighting has cost all of us an enormous amount of money and stress. There is plenty of land remaining in the urbanized areas for further housing, ensuring the region can meet its AB 32 goals and enable people to commute effectively and less expensively. Intelligent development policy is a matter of political will and foresight by our elected officials. To continue to permit sprawl as usual is increasingly socially, environmentally, and economically. The Greenprint can point out such impacts of proposed developments such that policy makers can make more thoughtful decisions.

At a time when environmental conditions related to drought, wildfire, earthquakes, and pollution in Southern California are apparent, I urge SCAG to continue to move the Greenprint project along, it is benign enough, a map. In the end, its simply another tool that the region can use to build better into the future.

Sincerely,

Stephanie Pincetl,

Professor, UCLA Institute of the Environment and Sustainability.

Author: Transforming California, a Political History of Land Use in the State; Energy Use in Cities, a Roadmap for Urban Transformation and over 100 additional articles on land use development, habitat conservation planning, water and energy management.



August 18, 2021

Via Electronic Mail

(scaggreenregion@scag.ca.gov.)
Southern California Association of Government
900 Wilshire Blvd., Ste. 1700
Los Angeles, CA 90017

RE: Comments to SoCal Greenprint

Dear Members of Board, Committee Members, and Staff:

Tejon Ranch Company, on behalf of itself and its subsidiary/affiliated entities Tejon Ranchcorp and Centennial Founders, LLC (collectively, the "Tejon Ranch"), submit this comment letter objecting to the inclusion of the Antelope Valley Regional Conservation Investment Strategy (AVRCIS) as a data source in the SoCal Greenprint. The October 2019 Public Draft AVRCIS is fatally flawed both substantively and procedurally, and as such SCAG must take no further action to incorporate the AVRCIS into the Greenprint.

Beginning as far back as the AVRCIS's Steering Committee's comment period in the fall of 2017, Tejon Ranch has consistently and repeatedly requested to both the Desert and Mountain Conservation Authority ("DMCA"), the nominal public agency sponsor of the AVRCIS, and the California Department of Fish and Wildlife ("DFW"), the approving government agency, to not be included in the study or modeling on which the AVRCIS is based. This position is based on the fact that Tejon Ranch lands do not promote the primary stated purposes of the AVRCIS and the modeling used in the AVRCIS is not based upon the best available science.

The AVRCIS's primary purpose to aid in identifying "areas for compensatory mitigation for impacts to species and natural resources" and to "support mitigation needs" for various large-scale infrastructure, energy and development projects. To that end, Tejon Ranch has already availed itself of, and is presently implementing the statutory purpose behind the AVRCIS legislation as (1) Tejon Ranch had already agreed to conserve 90% of its 270,000 acres in exchange for the ability to engage in development on the remaining 10%, pursuant to the landmark 2008 Tejon Ranch Conservation and Land Use Agreement and (2) the 2008 agreement, which was entered with various environmental groups and with the endorsement of California governmental resource agencies, identified land for development based on scientific analysis demonstrating the areas for development would occur in less environmentally sensitive parts of Tejon Ranch.

As to the second point, Tejon Ranch has submitted to both DMCA and DFW that recent project level environmental analysis conducted for Tejon Ranch lands is more specific than the modeling used for the AVRCIS. Specifically, project level environmental documents, which are publicly available, provide more sophisticated, higher accuracy localized ecological mapping and analysis which represents better

P.O. Box 1000 | 4436 Lebec Road Tejon Ranch, CA 93243 661 248 3000 O | 661 248 3100 F available scientific information than relied on by the AVRCIS's modeling. In fact, the AVRCIS itself recognizes there are deficiencies and gaps in its modeling.

Notwithstanding Tejon Ranch's request to be removed, and the compelling basis for this request, the AVRCIS Steering Committee nonetheless opted to include Tejon Ranch lands within the study area — without even notifying Tejon Ranch Company that its property was so included. Only after continuous and repeated requests that the Tejon Ranch lands be excluded from the AVRCIS study area and modeling did Tejon Ranch finally receive written representation from DMCA representatives stating that after consulting with the AVRCIS Steering committee that Tejon Ranch lands would be removed from the AVRCIS study area as well as the AVRCIS would be removing any references to Tejon Ranch lands, including narrative analysis, mapping overlay and other modeling. However, upon publication of a later AVRCIS draft, Tejon Ranch learned that notwithstanding Tejon Ranch lands being removed from the AVRCIS study area, Tejon Ranch lands still remain within the modeling used for the AVRCIS. Since this discovery of this intentional omission, Tejon Ranch has strongly urged DFW, DMCA and those preparing the AVRCIS to consider taking immediate steps to remove all mapping, depiction, visualization and other analysis or narrative from Tejon Ranch lands during its deliberation of its Final approval process. As of the date of this letter, DFW has not approved the final form of the AVRCIS, but instead continues to deliberate its completeness and substance.

Inclusion of the October 2019 draft AVRCIS as a data source in creation of the SoCal Greenprint would be both premature and potentially misleading to the public, as the final version of AVRCIS, once approved by DFW, has the potential to materially deviate from the October 2019 draft version which is now proposed to be made part of the Greenprint.

Additionally, it is Tejon Ranch's belief that the draft AVRCIS (and its inaccurate conclusions) are now being used by certain members of the environmental community, including Center for Biological Diversity, Natural Resources Defense Council, Endangered Habitats League, California Native Plant Society and others to name a few (all members of the AVRICS Advisory Committee), to challenge approvals of Tejon Ranch's Centennial master plan community in Los Angeles County, specifically, and Tejon Ranch development of its lands at large, as evidence by several lawsuits against Tejon Ranch which remain in various stages of litigation. It is of significant concern from a conflict of interest standpoint that these environmental groups have played central roles in the AVRCIS process that has been managed by DMCA and have been and continue to use the AVRCIS process to block the Centennial project and Tejon Ranch land use development in general, on the other hand. It is a grave concern how current litigants such as CBD and the other environmental groups mentioned in this paragraph can serve in an independent, non-biased capacity to craft a resource conservation program, where the program covers the very area where they have filed suit and continue to try and challenge Tejon Ranch projects. These blatant conflicts of interest do not appear to have been disclosed to DMCA or DFW. Governmental decisions, such as DMCA's decision to act as the "public agency" submitting the AVRCIS or its decision to approve a draft AVRCIS, or such as DFW's decision to approve an RCIS should not involve the participation of such heavily self-interested individuals or groups. It is apparent to Tejon Ranch that the same conflicted environmental groups now are engaged in weaponizing and hijacking SCAG's Greenprint program for its own purposes, by championing as part of Greenprint's underlying data source, a known unsanctioned and controversial resource conservation program, the AVRCIS, which will be utilized by municipalities, planners, infrastructure agencies, community based organizes and other to guide and shape regional development and land use decisions for the foreseeable future.

As an additional point of interest to you, The Nature Conservancy, who SCAG has engaged to consult on Greenprint was also a member of the AVRCIS team. This fact raises yet another conflict of interest with the submission of the AVRCIS for inclusion in the Greenprint effort. This appears to be a coordinated effort by several conflicted participants in the AVRCIS process to give legitimacy to this self-serving and deeply flawed draft document by having it adopted by SCAG as best available science. Further, submittal of the draft AVRCIS is inappropriate as it is still under review and not approved by CDFW. These facts should give rise for grave concern to SCAG in considering the inclusion of the AVRCIS data in its Greenprint process.

To assist SCAG on our historic involvement with this effort, I am attaching two of several letters reflective of our constant ongoing objections to this process and the draft document, one of which includes correspondences authored by LA County as to their objections at the time.

Given that the AVRCIS is flawed for the reasons described above, SCAG must remove the AVRCIS for the data source of its Greenprint program. Inclusion of the draft AVRCIS is highly problematic and unjustly favors the self-serving interest of environmental groups, who are active insider participants in the AVRCIS and Greenprint process.

Very Truly Yours

Marc W. Hardy

Senior Vice President, General Counsel

Attachments



February 6, 2020

Via Overnight Courier & Electronic Mail (diane.sacks@mrca.ca.gov)

Desert & Mountain Conservation Authority

Attn.: Diane Sacks

44811 N. Date Ave., Suite G

Lancaster, CA 93534

<u>Via Overnight Courier & Electronic Mail</u> (rcis@wildlife.ca.gov)

California Department of Fish and Wildlife Habitat Conservation Planning Branch Attn.: Antelope Valley RCIS Comments 1010 Riverside Parkway

West Sacramento, CA 95605

Re: Antelope Valley Regional Conservation Investment Strategy ("AVRCIS")
October 2019 Public Draft

To Whom It May Concern:

Tejon Ranch Co., on behalf of itself and its subsidiary/affiliated entities Tejon Ranchcorp and Centennial Founders, LLC (collectively, the "Tejon Ranch"), submits the comments contained in this letter pursuant to California Fish & Game Code section 1854(c)(2). The comments contained in this letter pertain to the October 2019 Public Draft AVRCIS. We understand that the Desert & Mountain Conservation Authority ("DMCA") is statutorily obligated to respond to the comments contained in this letter. However, this letter should be independently considered and responded to by the California Department of Fish & Wildlife ("DFW") as part of any determination to issue a final approval of the AVRCIS because the concerns expressed herein relate to the DMCA's compliance with several statutory requirements contained in Sections 1850–1861 (hereafter, the "RCIS Statute") and DMCA's compliance with the Regional Conservation Investment Strategies Program Guidelines (September 2018) (hereafter, the "2018 Guidelines"), all of which are applicable to the AVRCIS.

I. Background and Summary of Comments

Tejon Ranch is proud of the continuing role it plays in conserving land with ecological value. In 2008, Tejon Ranch voluntarily entered the Tejon Ranch Conservation and Land Use Agreement (the "Ranchwide Agreement"), which to date is the largest private land conservation commitment in California history.² At the time, DFW expressed strong policy level support for

P.O. Box 1000 | 4436 Lebec Road Tejon Ranch, CA 93243 661 248 3000 O | 661 248 3100 F

¹ All references to code sections in this letter are to the California Fish & Game Code unless otherwise noted.

² The Ranchwide Agreement is available at:

https://www.sec.gov/Archives/edgar/data/96869/000119312508138009/dex1028.htm. Signatories to the Ranchwide Agreement include the Tejon Ranch Conservancy, along with the Natural Resources Defense Council, the National Audubon Society, the Sierra Club, the Endangered Habitats League and the Planning and Conservation League (collectively, "resource groups"). Most of the resource groups participated in preparing the AVRCIS, with representatives serving on the Steering Committee and/or Advisory Committee. Also, several of AVRCIS's leaders (such as Terry Watt, Graham Chisholm, Dan Silver and Gary George) are either current or past board members of the Tejon Ranch Conservancy. These facts, which raise serious conflict of interest concerns, are addressed below.

Tejon Ranch's commitment, as evidenced in a May 1, 2008 letter signed by the California Department of Fish and Wildlife. (See Attachment 1.) Pursuant to the Ranchwide Agreement, Tejon Ranch agreed to conserve 240,000 of its 270,000 acres (almost 90% of its landholdings) in perpetuity. To date, over 110,000 acres have been conserved through the recordation of conservation easements (including approximately 61,000 acres that were conserved with funding from the Wildlife Conservation Board). While Tejon Ranch is highly concerned with how the AVRCIS has been developed, and with the scientific modeling used to create it (especially in light, as discussed below, of the extensive ecological studies that underly the Ranchwide Agreement), Tejon Ranch's commitment to voluntarily conserve its land in perpetuity is consistent with some of the aspirational goals DFW seeks to achieve with the RCIS program.

Throughout the entirety of the AVRCIS process, Tejon Ranch has repeatedly requested that its lands not be included in the study area or in the scientific modeling on which the AVRCIS is based. Our request is based on well-reasoned (and previously articulated) justifications. Foremost among these reasons is that the inclusion of Tejon Ranch lands does not promote the primary stated purpose of the AVRCIS. This rationale is further discussed in Heading II.A below. Second, as explained in Heading II.B below, the scientific modeling underlying the AVRCIS is not even the best available science (insofar as AVRCIS modeling overlaps Tejon Ranch lands and other areas where project-level or planning-level ecological analysis have been conducted). On this point, as detailed further below, the RCIS Statute requires that the DMCA and DFW recognize recent project-level environmental analysis conducted for Tejon Ranch lands, and project-level and planning level analysis for other areas, is far more reliable than the scientific modeling used for the AVRCIS.

Separate from the rationale summarized in the previous paragraph, it is also appropriate to remove Tejon Ranch lands entirely from the scientific modeling because those preparing the AVRCIS previously committed on numerous occasions that this would occur, and doing so is consistent with the fact that Tejon Ranch lands are not located in the AVRCIS study area. Notwithstanding Teion Ranch's numerous requests (which began in 2016 and have been re-made as recently as October 10, 2019), and notwithstanding promises by those preparing the AVRCIS,³ Teion Ranch lands were included in an early June 2017 "Administrative Draft" version of the AVRCIS. It was only after additional communication with the AVRCIS's preparers that Tejon Ranch lands were removed from the study area, consistent with the reasons expressed below in Section II. (See Attachment 2, email exchanges with AVRCIS preparers.) However, on October 11, 2019 Tejon Ranch representatives learned that those preparing the AVRCIS decided not to remove Tejon Ranch lands from the scientific modeling used for the AVRCIS because re-running the modeling would be "costly." The failure of those preparing the AVRCIS to re-run the scientific modeling contradicts express assurances made to Tejon Ranch that the AVRCIS would be revised so that "modeling results are not extended beyond the RCIS boundary." (See Attachment 2, quoting June 30, 2019 email response from Mr. Chisholm.) Therefore, Tejon Ranch lands should be removed entirely from the scientific modeling because assurances were made by those preparing the AVRCIS, and Tejon has relied on those assurances to its detriment. (See HPT IHG-2 Properties Trust v. City of Anaheim (2015) 243 Cal. App. 4th 188.)

³ In a July 17, 2016 email, Ms. Terry Watt stated that "Tejon Ranch ownership has been taken out of the RCF [Regional Conservation Framework, the precursor to the AVRCIS] plan area"

Finally, as explained in Heading III below, the AVRCIS's preparers have ignored several statutory requirements. These deficiencies were previously brought to the attention of both the AVRCIS preparers and DFW. Furthermore, because AVRCIS preparers are operating under the incorrect assumption that the AVRCIS process was initiated by DMCA prior to January 1, 2017 (a point that is analyzed in more detail below and clearly refuted by documentary evidence), the AVRCIS does not conform to recommendations contained in the 2018 Guidelines. With respect to the comments made in Heading III, it seems clear that the AVRCIS process must start over and that DFW is not even able to approve the AVRCIS without the process beginning anew.

II. <u>Tejon Ranch Lands Were Properly Excluded from the Study Area and Should</u> Be Removed from the Scientific Modeling

The AVRCIS study area appropriately does not include Tejon Ranch lands. To be consistent with that determination, to comply with requirements in the RCIS Statute and to honor the promises made by preparers of the AVRCIS that the AVRCIS would be revised so that "modeling results are not extended beyond the RCIS boundary," the AVRCIS's scientific modeling should not include Tejon Ranch lands.

A. <u>Including Tejon Ranch Lands in the AVRCIS's Modeling is Contrary to Both the RCIS Statute and AVRCIS's Stated Purpose Because Tejon Ranch Lands are Already Subject to a Comprehensive Conservation Plan.</u>

The RCIS Statute identifies the legislative intent of the RCIS program: To "identify species and habitat conservation initiatives at a regional scale . . . in order to guide voluntary investments in conservation, and compensatory mitigation for impacts to ecological resources" (§ 1850(a) (emph. supp.), see also subdiv. (b).) The AVRCIS is supposedly drafted to implement this statutory purpose and is intended to "guide voluntary conservation actions and mitigation actions . . . in conjunction with public infrastructure and forest management." (AVRCIS at p. 1-1.) In this regard, the AVRCIS's stated primary purpose is to aid in identifying "areas for compensatory mitigation for impacts to species and natural resources" and to "support mitigation needs" for various large-scale infrastructure, energy and development projects. (AVRCIS at p. 1-3; see also p. 4-1.) Said another way, the purpose of the AVRCIS is to provide a basis for voluntary investments in conservation and to encourage mitigation agreements in furtherance of development projects.

Notwithstanding the primary purpose for which the AVRCIS is being developed (and the legislative purpose identified in Section 1850), Tejon Ranch <u>already</u> has availed itself of, and is <u>presently implementing</u>, a comprehensive and binding mitigation and conservation strategy for its land. To this point and as mentioned above, the Ranchwide Agreement obligates Tejon Ranch to preserve approximately 240,000 acres of <u>specifically identified land</u> through the phased dedication of conservation easements. Identifying the location of the easements was subject to significant and detailed biological analysis and negotiation between Tejon Ranch and the resource groups during preparation of the Ranchwide Agreement.⁴ Further, as noted in Section I above, of the total 240,000 acres that will be conserved, approximately 110,000 acres is already subject to recorded

⁴ Several of the AVRCIS's primary preparers and leaders (most notably Terry Watt and Graham Chisholm) were directly involved in the process of reviewing biological analysis and identifying the exact locations of land to be conserved at Tejon Ranch as part of developing the Ranchwide Agreement.

conservation easements (including approximately 61,000 acres preserved with funding from the Wildlife Conservation Board). Specific to the reasoned explanation for why Tejon Ranch lands should be entirely excluded from both the study area and the scientific modeling, the Ranchwide Agreement expressly states that the "commercial operation of a mitigation bank, or the sale or other transfer of mitigation 'credits'" within conservation easements is prohibited. (See Ranchwide Agreement, Exh. M, § 2(a)(11).) As a result of this prohibition in the Ranchwide Agreement, there is no land on Tejon Ranch within which the primary purpose of the RCIS Statute or the AVRCIS can be achieved. Importantly, as reflected elsewhere in this letter, the unavailability of Tejon Ranch for commercial operation of mitigation banking is known to a primary preparer of the AVRCIS – Graham Chisholm was a signatory to the Ranchwide Agreement and a former director of the Tejon Ranch Conservancy.

Simply put, the Ranchwide Agreement (i) already establishes a binding and comprehensive framework on Tejon Ranch for mitigating impacts of development,⁵ (ii) creates the funding mechanism by which such preservation will be maintained in perpetuity and (iii) prohibits operation of commercial mitigation banks or sale of mitigation credits. For these reasons, Tejon Ranch's land was properly excluded from the AVRCIS study area and must be removed from the scientific modeling.

B. The AVRCIS's Scientific Modeling Fails to Include Best Available Science for Land Within the Modeling Area.

The RCIS Statute requires that the AVRCIS incorporate and rely on "the best available scientific information regarding the <u>strategy area</u> <u>and</u> <u>the surrounding ecoregion</u>..." § 1852(b)(14) (emph. supp.). The AVRCIS does not reflect best available science for Tejon Ranch lands. On this basis, the AVRCIS's modeling must either entirely exclude Tejon Ranch lands or be re-run to include best available scientific information.

The AVRCIS states that it is "based on the best available biological land use planning information." (See AVRCIS at p. 1-4.) This is <u>not</u> accurate. In fact, there is no demonstrable proof provided in the AVRCIS that this claim is correct. The AVRCIS also asserts it was "developed in concert with other key planning efforts that overlap in the RCIS area. Primarily it builds on existing information provided in the State Wildlife Action Plan (SWAP), DRECP, California Desert Biological Conservation Framework, and the Significant Ecological Areas identified in the Los Angeles County 2035 General Plan." (Ibid.) This is also inaccurate. Several facts contradict these statements and demonstrate the scientific modeling's deficiency:

• The AVRCIS's scientific modeling includes Tejon Ranch lands, but the modeling fails to utilize project-level habitat data from documents that were prepared pursuant to the California Environmental Quality Act ("CEQA") for the Centennial Specific Plan. The Centennial Specific Plan was approved by the Los Angeles County Board of Supervisors in April of 2019, following certification of a Final

⁵ The DFW's 2008 letter supporting the Ranchwide Agreement (see <u>Attachment 1</u>) acknowledges that Tejon Ranch's commitment to conserve the vast majority of Tejon Ranch's property was done for the purpose and with the intent to "meet the land conservation and corresponding natural resource mitigation requirements for the planned development and other activities within the Developed Areas," including development in the Los Angeles portion of Tejon Ranch known as the Centennial Specific Plan that is adjacent to the AVRCIS study area.

- Environmental Impact Report (SCH No. 2004031072), which documentation had been released for public comment in 2017.
- The AVRCIS modeling and study area includes lands within the State Route 138 right of way, but neglects to utilize project-level habitat data from publicly-available documents that were prepared pursuant to CEQA for the California Department of Transportation ("CalTrans") project to widen State Route 138 (SCH No. 2013111016).
- The AVRCIS modeling and study area includes lands that were subject to the Antelope Valley Area Plan ("AVAP"), but does not utilize planning-level habitat data from CEQA documents that were prepared for the AVAP, including a certified Final Environmental Impact Report (SCH No. 2014061043).

These three environmental documents – two of which are project-level and all of which are publicly available – provide the best available science for those projects. They are more refined, have higher accuracy and (as to the project level documents) offer localized ecological mapping and analysis. These documents, therefore, collectively provide better available scientific information than the information relied on for the AVRCIS's modeling. As a result, not only are statements contained in the AVRCIS that its modeling represents "best available science" inaccurate, but such statements impact other characterizations and conclusions made in the AVRCIS. For instance:

- Statements made on AVRCIS page 1-5 in Items 3, 5 and 7 relating to the comprehensiveness and quality of AVRCIS analysis inaccurately suggest the AVRCIS's modeling is the most reliable. In fact, the analysis and mapping contained in the environmental documents for Centennial, AVAP and the State Route 138 widening are more specific and more accurate.
- AVRCIS Section 2.1.4.3 (at p. 2-32) states that notwithstanding limitations inherent in species modeling, "[s]pecies habitat distribution modeling improves the RCIS planning process in the following ways [¶] Extrapolates habitat distribution across areas lacking adequate data from field surveys." However, in the project-level cases noted above there are field surveys that provide data and these studies are publicly available. The AVRCIS proponent, DMCA, must justify why such data is not being used given the statutory requirement that an RCIS rely on best available science.
- AVRCIS Section 2.1.4.3 (at p. 2-34) states that "We created an additional dataset called *species focal areas* to emphasize modeled species habitat that overlaps with known occupied habitat. . . . Species focal areas were created by buffering known point occurrences (since 2000) by distances that estimated the species' primary activity areas (Table 2-5)." (Emph. supp.) However, there is no explanation in the AVRCIS of how occurrence data was vetted for species that can be observed in habitat that is not considered suitable (i.e., migration versus breeding habitat). Examples of species requiring explanation include the willow flycatcher and Swainsons hawk.
- AVRCIS Section 3, which describes the methodology and depicts areas of high
 conservation value, is not based on best available scientific information because the
 analysis does not include project-level data that is publicly available, including the

- data identified above for Centennial and the State Route 138 expansion, nor does it include data derived from the planning-level analysis of the AVAP.
- AVRCIS Appendices F (Focal Species Habitat Models) and G (Modeling Methodology) suffer from similar infirmity as a result of the AVRCIS failing to use data from project-level environmental documents for Centennial and the State Route 138 widening and the planning-level analysis from the AVAP.

To its credit, the AVRCIS recognizes there are deficiencies and gaps in the modeling. (See AVRCIS at p. 2-36.) However, in the case of the data for the Centennial Specific Plan, the State Route 138 project and the AVAP, noted above, the omission of this information appears to be intentional. For example, at the June 15, 2016 meeting of the DMCA governing board (which is the public agency sponsor of the AVRCIS), a staff report notes that a privately funded "regional conservation framework" known as the Antelope Valley Conservation Framework (or "AVRCF", which appears to be an early version of the AVRCIS) was in the process of being planned and prepared by Conservation Strategy Group, ICF, Conservation Biology Institute and Terry Watt Consulting. (Attachment 3, June 15, 2016 DMCA Staff Reports.) With respect to this early version of the AVRCIS, the DMCA staff report notes "very little new data will need to be collected or generated, with perhaps the exception of a number of additional species models." (Id. at p 3.) This statement made by DMCA staff is alarming. At the time, several of the entities preparing this early version of the AVRCIS had specific knowledge of the project-level approvals identified above, either because some of the preparers were <u>litigants</u> against the projects described above⁶ or because some of the preparers owed fiduciary duties to parties that would benefit from the projects. Thus, it would be expected that information related to the Centennial Specific Plan, the State Route 138 widening and the AVAP would be used instead of the less-specific modeling data described in the June 15, 2016 staff report. Yet, project-level data was not considered in the draft modeling.

⁶ The Center for Biological Diversity participated in preparing the AVRCIS (see AVRCIS at pp. 6-2 – 6-3) and unsuccessfully sued Los Angeles County to challenge its approval of the AVAP. Presently CBD and the California Native Plant Society (also a participant in preparing the AVRCIS, see AVRCIS at p. 6-3 and see also June 2017 Administrative Draft AVRCIS at p. 6-4) are challenging Los Angeles County's approval of the Centennial Specific Plan. CBD and CNPS also misused the June 2017 Administrative Draft AVRCIS to negatively comment on the Centennial Specific Plan's EIR. The Endangered Habitats League participated in preparing the AVRCIS (see June 2017 Administrative Draft AVRCIS at p. 6-3) and challenged the State Route 183 widening. The involvement of litigants of projects within the AVRCIS study in the AVRCIS process is just one example of a process tinged with conflicts of interest. As reflected above, that is especially the case where these litigant/AVRCIS participants then use the AVRCIS in the litigation they file.

⁷ The Sierra Club, Audubon California, the Natural Resources Defense Council and the Endangered Habitats League are parties to the Ranchwide Agreement, and each had representatives that participated in preparing the AVRCIS. See June 2017 Administrative Draft AVRCIS at pp. 6-2 – 6-4. Several of the individuals representing these organizations were, or are currently, Board members of the Tejon Ranch Conservancy and owe fiduciary duties to that organization. Several of the primary leaders of the AVRCIS process are either current or past board members of the Tejon Ranch Conservancy. For instance, Terry Watt, who was a primary author and consultant of the AVRCIS until she "resigned" from the process (due to the objection by Tejon Ranch that she had conflicts of interest and her involvement was contrary to her fiduciary duties as a Conservancy director), is identified in the June 2017 Administrative Draft AVRCIS as a lead consultant and member of the Steering Committee. See June 2017 Administrative Draft AVRCIS at pp. 6-1 and 6-2. Likewise, Graham Chisholm, who is a signatory to the Ranchwide Agreement and a former Tejon Ranch Conservancy director, is leading preparation of the AVRCIS and its processing through DFW. See AVRCIS at p. 6-2.

Failure to use more recent, more refined and publicly available project-level data (and planning-level data as to the AVAP) is not excusable given the statutory mandate contained in Section 1852(b)(14) that an RCIS "shall include . . . best available scientific information regarding the strategy area and the surrounding ecoregion." Inclusion of such data is not discretionary, it is mandatory. Here, not only is use of the project level data for the Centennial Specific Plan and the CalTrans State Route 138 expansion required (as is the planning level data for the AVAP), but failure to do so renders DFW unable to approve the AVRCIS. Doing so would be contrary to law and an abuse of discretion by DFW.

The simplest solution, therefore, is for Tejon Ranch lands to be removed from the AVRCIS's scientific modeling. Removal from both the study area and the scientific modeling is what Tejon Ranch representatives were led to believe would occur and would be consistent with express promises made by those preparing the AVRCIS. See Attachment 2. Removal would also be consistent with the reasoning for omitting Tejon Ranch lands from the AVRCIS study area (which reasoning is explained above). Statements by those preparing the AVRCIS that doing so is too "costly" is, frankly, irrelevant given the statutory mandate requiring inclusion of project-level data as "best available scientific information." Removal from the modeling to match the study area is likely less costly than revising the AVRCIS to account for this project-level and/or planning-level data.

III. Those Preparing the AVRCIS Failed to Comply with Applicable Law and the 2018 Guidelines

To date, the AVRCIS process has been run almost entirely by private entities and conflicted individuals, not by a public agency that maintains responsibility for and control of the study. (See AVRCIS, Appendix C, at pp. C-2-C-4.) Yet, Section 1852(a) only identifies two types of entities that are authorized to prepare and propose an RCIS – DFW or a public agency.

A. The RCIS Statute Only Authorizes Public Agencies to Prepare an RCIS.

Only the DFW or a public agency has statutory authority to "propose", "develop", "create" or "submit" an RCIS for DFW's consideration. (§§ 1852(a), 1854(c).) The statute does not authorize a private party to prepare an RCIS (at least not without a public agency being "in control" of or "responsible" for the process). Nor does the RCIS Statute contemplate, let alone authorize, the preparation of an RCIS by private parties who, at some later date and time, then "forum shop" an RCIS to a public agency that then enters the process to merely serve as the titular public agency

The 2018 Guidelines provide some elaboration on who may be an "RCA or RCIS proponent", which these guidelines define to include a "public agency or group of public agencies developing an RCA or RICS for review and approval by CDFW and who is responsible for the technical and administrative updates of an RCA or RCIS." 2018 Guidelines at p. 2-11, emph. supp. Additionally, the 2018 Guidelines acknowledge that and RCIS proponent (i.e., a public agency) can "prepare an RCIS collaboratively with other public agencies or other stakeholders, including non-profit organizations or other interested parties." See 2018 Guidelines at 4-43. While this language does permit third parties to participate in the development of an RCIS, to comply with and not violate the RCIS Statute, such participation must be (as the 2018 Guidelines state) "collaborative" and maintain the public agencies ultimate responsibility for the process and documentation prepared. As reflected in this comment letter (which provides DMCA documents as support), the AVRCIS process not only started prior to DMCA's involvement, but was well underway as to planning and preparation of a draft document prior to that time. The record fails to show that DMCA "initiated" the process, "led" the process or "prepared" the AVRCIS.

sponsor. Such a charade not only contradicts the RCIS Statute, but such dishonest maneuvering runs afoul of, if not is a blatant affront to, basic principles of governmental transparency, open record keeping, conflicts of interest and due process that apply to public agency operations.

As discussed below, the AVRCIS process did not involve the required public agency sponsorship until September 13, 2017 – at which time DMCA's governing body acted, for the first time, to officially become the "public agency" proponent of the AVRCIS. (See Attachment 4, September 13, 2017 Staff Report.) Prior to this September 13, 2017 meeting, the DMCA governing board only received two briefings on the AVRCF, the early version of the AVRCIS. At no time did the DMCA governing board, prior to September 13, 2017, take any action that could remotely be viewed as authorizing the initiation, sponsorship, creation or preparation of the AVRCIS. As reflected below, prior to September 13, 2017, the DMCA was "invited" to participate in an already formed "Steering Committee" that, with authorship of private individuals and entities, and with funding from private sources, was already well underway in planning and preparing an early version of the AVRCIS. As quoted below, one of the two DMCA staff reports from June 15, 2016 makes it clear that DMCA's role would have little influence, given major work and conclusions regarding the study's modeling were already complete. (See Attachment 3.) The September 13, 2017 DMCA staff report is even more clear as to the timing and nature of DMCA's involvement: (i) private consultants without any governmental oversight "produced all of the draft documentation and mapping to date and has run Steering Committee and Advisory Committee meetings" and (ii) prior DMCA discussion in June of 2016 was not to take action to be the proponent of the AVRCIS, rather it was "a discussion item about the evolving Antelope Valley Regional Conservation Investment Framework." (See Attachment 4, emph. supp.)

1. The AVRCIS Process Has Been Led Almost Entirely by Private Entities and Conflicted Individuals, Not a Public Agency.

Prior to a September 13, 2017 meeting of DMCA's governing board, there was no official action by DMCA to authorize preparation or initiation of the AVRCIS process. This is evident from the staff report for the September 13, 2017 DMCA meeting. Additionally, records from DMCA meetings prior to that date demonstrate that the AVRCIS process began well before DMCA's involvement. One of the staff reports prepared in conjunction with the June 15, 2016 DMCA governing board meeting indicates that DMCA did not "initiate" the process but, rather, was "invited to be on the AVRCF steering committee" preparing the AVRCF, a precursor and early version of the AVRCIS. (See Attachment 3.)

The "Steering Committee" mentioned in the two June 15, 2016 staff reports was comprised of numerous entities and individuals that used the AVRCIS process for their own individual interests, not the public's interest (which is the statutory rational for having a public agency initiate and prepare an RCIS). The conflicts of interest of the AVRCIS Steering Committee, Advisory Committee and Technical Subcommittee membership was previously communicated to DMCA and DFW. These concerns are now reiterated by attachment of Tejon Ranch's May 21, 2019 letter (which letter is incorporated by this reference for DMCA's response and DFW's consideration). (See Attachment 5, May 21, 2019 Tejon Ranch letter to DFW re conflicts.) At the very least, and to prevent further violation of public ethics and conflict of interest laws, those individuals with conflicts of interest in the outcome of the AVRCIS (including, without limitation, those individuals identified in footnotes 6 and 7) must not participate further in the AVRCIS process in any manner,

including as members of the Steering Committee, Advisory Committee or Technical Subcommittee.⁹

Since September 13, 2017, when the DMCA officially determined it would prepare and sponsor the AVRCIS, there has been virtually no official action or public process undertaken by DMCA in furtherance of the AVRCIS process. Records demonstrate the AVRCIS process was – and continues to be – run almost entirely by private consultants and entities (with funding from private entities) that have no contractual obligation to DMCA. This means that DMCA cannot really be deemed to be the entity preparing or initiating the AVRCIS. These facts are evidenced by the public agenda and agenda material from the DMCA meetings between 2016 and 2019¹⁰ and the audio recording of the September 13, 2017 DMCA governing board meeting.

Preparation of the AVRCIS by private entities and individuals without the meaningful oversight or control of a public agency is not what the RCIS Statute contemplates (or allows). Yet, as reflected in statements by Mr. Edelman, an executive officer of DMCA (who himself was involved in the AVRCIS process), that is <u>exactly</u> what the private entities and conflicted individuals who prepared the AVRCIS desired. The result was a process that lacked transparency, accountability and the real opportunity for the public, property owners and other stakeholders to have input, contrary to the intent of the RCIS Statute.

During the September 13, 2017 governing board meeting, staff for DMCA stated that (a) the AVRCIS process to that date had been purely private in nature and (b) it was the intention of those actually preparing the AVRCIS to avoid public scrutiny of their work product until it was submitted to DFW. A copy of the audio recording of the September 13, 2017 DMCA governing board meeting, which was provided by DMCA to Tejon Ranch in response to a Public Records Act request, is included as <u>Attachment 6</u> to this letter. Statements made at the September 13, 2017 meeting demonstrate an intentional desire to sugarcoat a public process and maintain secrecy:

Mr. Edelman: "It's really a decision of . . . Well, I guess it's ultimately . . . <u>If the DMCA sponsors the regional conservation investment strategy</u>, the DMCA will have some say in that. <u>But right now</u>, it's a private document that's moving forward through this planning team hired by Bechtel and the Windward Foundation." (Minute 21:58, emph. supp.)

⁹ Tejon Ranch presumes that several of the individuals or entities listed in Chapter 6 of the AVRCIS will comment on the AVRCIS. This will only serve to highlight Tejon Ranch's concern that conflicts of interest have and continue to permeate the AVRCIS process. Insofar as Steering Committee, Advisory Committee or Technical Advisory Committee members or their organizations comment on the AVRCIS, it is wholly inappropriate for these individuals and entities to provide input into any "response" to their own comments. It is also inappropriate for such individuals or entities to assist in responding to the comments contained in this letter.

¹⁰ The DMCA governing board did not meet at all in 2015 and only met twice in 2016 — on June 15, 2016 and on September 9, 2016. (See http://dmca.ca.gov/agenda_archive.asp [agenda and agenda material hyperlinks].) Furthermore, neither of the meetings held in 2016 by the DMCA governing board created a "DMCA Steering Committee" or took any action to authorize or "initiate" preparation of the AVRCIS. In fact, the two staff reports for the June 15, 2016 meeting are both admissions that an early version of the AVRCIS was already in the process of being planned and prepared by private individuals and entities. See https://dmca.ca.gov/agenda_archive.asp [agenda and agenda material hyperlinks].)

⁽http://dmca.ca.gov/agenda_archive.asp). At some point one must question whether the private individuals and entities preparing the AVRCIS (including those with conflicts of interest) intentionally chose to use a nominal government agency that hardly ever meets. Doing so certainly makes public input with decisionmakers virtually impossible.

Unknown Speaker: "And part of the process around the work that we're doing is having a team of advisors from different nonprofits and conservation entities, and to take it entirely out of their hands by letting every landowner opt in or opt out I think would be difficult to do without including these nonprofits and organizations to weigh in on how we exclude or include land, when the main goal is to the conservation priorities not landowner priorities. (Minute 22:22, emph. supp.)

Mr. Edelman: "And this process has been going on for a year and a half, and the staff has been involved in it, and <u>Chair Olesh is involved in it through the Transition Habitat Conservancy... It [the AVRCIS] even got going before the legislation occurred."</u> (Minute 32:08, emph. supp.)¹¹

Mr. Edelman: "So, our recommendation is after this discussion is to take that role [to become the proponent], and go with the momentum of the program, and show the flag, and become authorized, becoming a sponsor, and potentially one thing we talked about internally was that if . . . Since you haven't seen the final draft of it, and that the people who are preparing it don't want that final draft to go public until it goes to the Department of Fish and Wildlife, that you could make it so that the chair could get final approval of it, potentially to... Before it gets submitted to Fish and Wildlife. But that the planning team really thought it would be better, and move the process along farther, if it could go to that stage without being widely distributed public wide." (Minute 34:40, emph. supp.)

What is evident from the AVRCIS process, as reflected above in statements of DMCA's own executive staff, is the <u>intentional</u> failure of those preparing the AVRCIS to comply with several requirements in the RCIS Statute that are intended to provide a transparent process. What is also obvious is (i) that September 13, 2017 was the first time that the DMCA's governing body actually considered and discussed its formal involvement in the AVRCIS process and (ii) prior to that time, private entities and conflicted individuals, and not DMCA as the "public agency" proponent, had been conducting all work and making all decisions relative to the AVRCIS.

Further, it is evident (as demonstrated by the quotations above) that DMCA staff urged the DMCA governing board to <u>continue</u> shielding the AVRCIS from public light by (i) not reviewing a final draft before submittal to DFW and (ii) authorizing the DMCA Chair, who himself had personal conflicts as a director of one of the private entities preparing the AVRCIS, to give final approval of any submittal to DFW. This suggestion was ultimately what the DMCA governing board approved, thus carrying on its legacy of inaction and inattention to the AVRCIS, which continues to this day to be controlled by private individuals and entities.

¹¹ This is yet another example of conflicts of interest that are inherent in the AVRCIS process. Mr. Olesh is a public official (and is the Chair of DMCA's governing board). Yet in this case, DMCA's staff admits that Mr. Olesh has participated in the AVRCIS process in his private capacity as a director of the Transition Habitats Conservancy. "Wearing two hats" is a classic conflict of interest. While Mr. Olesh is unable to correct any past actions, going forward it is inappropriate for him to continue participating in the AVRCIS process.

2. The AVRCIS Was Not "Initiated" by DMCA and DMCA Was Not Involved Until Long After the AVRCIS Was Drafted.

The AVRCIS makes several factual statements that would lead DFW to believe that the document has been initiated, prepared and proposed by a public agency in compliance with Sections 1852(a) and 1854(c). For example, the AVRCIS states:

- "The Antelope Valley RCIS development process began in March 2016. The process was initiated by the Desert and Mountain Conservation Authority (DMCA) in collaboration with the California Energy Commission." (See AVRCIS at p. 1-6, emph. supp.)
- "As the RCIS applicant, DMCA <u>led preparation</u> of this RCIS with generous funding from the Stephen D. Bechtel, Jr. Foundation." (*Id.* at 1-7, emph. supp.)
- "The coordination and development of this Antelope Valley RCIS was guided by a Steering Committee. The Steering Committee, <u>led by DMCA</u>, was composed of representatives from DMCA, the Nature Conservancy, California Department of Transportation, California Energy Commission, U.S. Fish and Wildlife Service (USFWS), and Transition Habitat Conservancy." (*Ibid.*, emph. supp.)
- "[T]he effort is being led by a Steering Committee, convened by the Desert and Mountains Conservation Authority, and comprised of" (*Id.* at Appendix C-1 [Notice of Public Meeting on the Proposed Antelope Valley Regional Conservation Investment Strategy], emph. supp.)

None of these statements are accurate. Audio recordings of the September 13, 2017 DMCA governing board meeting (which are quoted above) make that abundantly clear. (See, Attachment 6 and quotations above.) Additionally, both DMCA staff reports, dated June 15, 2016, relating to DMCA involvement in the AVRCF (the early version of the AVRCIS) note that private entities and individuals, with private funding support, had organized a group to prepare the AVRCF document and that DMCA was being "invited" to participate in a process that was already underway. (See Attachment 3.) One of these staff reports goes on to indicate that "Staff will know a lot more about the potential DMCA roles and timing after the June 13th meeting." (Ibid.) The remainder of this staff report consists of a consultant-prepared summary of the AVRCF. The two staff reports for June 15, 2016 and the consultant-prepared summary indicate that planning and preliminary preparation of the AVRCF was already underway – obviously long before DMCA's governing board considered on June 15, 2016 whether to even participate in the precursor to the RCIS pilot program. This was also nearly 18 months before the September 13, 2017 DMCA meeting where, for the first time, DMCA's governing board determined it would become the public agency that is supposed to prepare an RCIS as provided in Section 1852(a) and 1854(c).

These facts demonstrate that DMCA was "invited" into a process that was not only well underway, but had already (i) resulted in the planning and decision to prepare an early version of the AVRCIS and (ii) made conclusions on the nature of the scientific modeling that would be used. In sum, DMCA's role has been minimal, lacking in oversight of those preparing the AVRCIS, and devoid of independent review of the work product prepared by the private individuals and entities submitting the AVRCIS. In fact, in taking the only and last recorded action on the AVRCIS, the DMCA Board moved to become the public agency applicant and authorized the body's chair (who also happened to be participating in the AVRCIS process in his personal capacity as a member of

the Transition Habitat Conservancy, *see* footnotes 10 and 11 above) to conduct any necessary final review and sign off for submittal to DFW because "the people who are preparing it don't want that final draft to go public." (*See* Attachment 6, at min. 34:40.) It is evident that DMCA's Board was not interested in engaging in any meaningful control or oversight of the AVRCIS process, mainly because (to date) it has been driven by private entities and individuals.

For the reasons in Section III.A, it is improper for DFW to take any action to approve the AVRCIS. Action by DFW to approve the AVRCIS would do nothing more than condone a secretive process.

B. Those Preparing the AVRCIS Have Not Complied with Provisions of the RCIS Statute Meant to Ensure Public Participation.

In order for there to be sufficient public input, at a minimum, there must be compliance with provisions of the RCIS Statute that are designed to afford the public and interested parties the opportunity to participate.

The RCIS Statue requires that, unless a public agency initiated an RCIS before January 1. 2017, the public agency must publish a notice of intent to create an RCIS and file such notice with the Office of Planning and Research and the county clerk of counties where the RCIS is found. (§ 1854(c)(1); see also Gov. Code § 6040 [specifying method of publication applicable to all public agency publication obligations].) The AVRCIS concedes that the DMCA did not publish a notice of intent "[b]ecause development of this Antelope Valley RCIS began in June 2016." (See AVRCIS at p. 1-15.) While it is true that there were entities preparing what later became the AVRCIS prior to January 1, 2017, those entities were private organizations and conflicted individuals who were not authorized, directed or approved by DMCA's governing board to do so. Even the June 15, 2016 action by DMCA does not render the AVRCIS's statement accurate because, as noted in the June 15, 2016 staff reports, at that time a private group was already in the process of planning and preparing the AVRCF (an early version of the AVRCIS). Indeed, it was this private group that was "inviting" DMCA in June of 2016 to sit on a steering committee as one member among many other participants. It was only on September 13, 2017, at the end of this closed group process that DMCA's governing board took official action to become the public agency sponsor of the AVRCIS.

This notice of intent is required by the RCIS Statute. It was not published by DMCA or those actually preparing the AVRCIS. As a result, the AVRCIS may not move forward absent compliance with this requirement.

C. Those Preparing the AVRCIS Have Not Complied with the 2018 Guidelines.

DFW promulgated the 2018 Guidelines to provide guidance to public agencies preparing RCIS. There have been several prior iterations of DFW guidance, including guidelines published in June of 2017. The 2018 Guidelines govern an RCIS if it was initiated on or after January 1, 2017 or if a public agency published a notice of intent for an RCIS after September 13, 2018. (See Guidelines at p. 4-1, fn. 117.) An RCIS initiated prior to January 1, 2017 is exempt from the Guidelines (as would be an RCIS for which a public agency published a notice of intent prior to September 14, 2018), in which case the RCIS may use DFW guidelines adopted in June of 2017.

In order to avail itself of the June 2017 guidelines, a public agency "must provide CDFW with adequate written documentation that they have met either one of the criteria." In this case, DMCA is unable to provide the written documentation that is required by the 2018 Guidelines. As discussed above, all action taken by DMCA relative to the AVRCIS occurred exclusively at the June 15, 2016 and September 13, 2017 governing board meetings. As part of the June 15, 2016 meeting documentation, the staff reports demonstrate that DMCA did not initiate the AVRCIS process (or AVRCF process, for that matter) – private entities and conflicted individuals initiated the process and were already underway planning and preparing the draft study. It was only at the September 13, 2017 DMCA governing board meeting that DMCA, for the first time, took official action to become the "public agency" proponent of the AVRCIS. Accordingly, the 2018 Guidelines – not earlier DFW guidance – are applicable to the AVRCIS.

The AVRCIS proponents fail to comply with provisions in Section 4.2.4 of the 2018 Guidelines. The record does not indicate any outreach by AVRCIS proponents to "tribes with cultural interests in the RCIS area," as is recommended in the 2018 Guidelines. (See Guidelines at p. 4-6.) This omission also contradicts the DFW's adopted Tribal Communication and Consultation Policy. (See Department Bulletin 2014-07.) Oddly, the various committees that comprised the AVRCIS's "decisionmakers," which were mainly environmental organizations, individuals from government agencies and public utilities, could have easily communicated with and included the cultural perspective of other communities and valued stakeholders, such Native American tribes. Unfortunately, AVRCIS preparers appear not to have conducted this important consultation and good faith outreach.

IV. Conclusion

Tejon Ranch lands should be removed from the AVRCIS's scientific modeling, as those preparing the AVRCIS indicated would occur and as Tejon Ranch representatives were led to believe would happen. Removal from the modeling is consistent with the reasoning for removing Tejon Ranch lands from the AVRCIS study area. The cost of doing so is irrelevant given the statutory mandates that require inclusion of project-level data as "best available scientific information". If the AVRCIS's preparers will not remove Tejon Ranch lands from the modeling (as previously promised), then the scientific modeling must be re-run because it does not include the best available scientific information, which as demonstrated by this letter is contained in publicly-available project level environmental documentation.

Regardless of the points above, the AVRCIS's preparers failed to comply with various aspects of the RCIS Statute, including most notably, the failure of a public agency to initiate the AVRCIS and to publish a notice of intent. These infirmities are highly problematic because DMCA is unable to demonstrate its compliance with the RCIS Statute and the 2018 Guidelines. As a result, it is difficult for DFW to approve the AVRCIS.

Sincerely,

Michael R.W. Houston,

Senior Vice President, General Counsel & Secretary

- Attachments: 1. May 1, 2008 Letter supporting the Ranchwide Agreement
 - 2. Email excerpts regarding removal of Tejon Ranch lands
 - 3. June 15, 2016 DMCA Staff Reports regarding AVRCF (two staff reports)
 - 4. September 13, 2017 DMCA Staff Report regarding AVRCIS
 - 5. May 21, 2019 Letter from Tejon Ranch to DFW re conflicts (with attachments)
 - 6. Audio recording of September 13, 2017 DMCA meeting (Thumb-drive)
- cc: Nathan Voegeli, Esq., DFW Tribal Liaison (via email, nathan.voegeli@wildlife.ca.gov)
 Tejon Ranch Conservancy Board of Directors (via email by way of Conservancy counsel)
 Graham Chisholm (via email)

Note: Audio file appended as Attachment 6 only sent to primary recipients

Attachment 1

May 1, 2008 Letter supporting the Ranchwide Agreement

EXHIBIT R

Resource Agency Letter re Mitigation



California Environmental Protection Agency



May 1, 2008

Mr. Robert A. Stine President & CEO Tejon Ranch Company 4436 Lebec Road Lebec, CA 93243

Dear Mr. Stine:

As you know, representatives of the Tejon Ranch Company (TRC) have had a number of meetings with California Resources Agency staff to discuss TRC's long-term plans for conservation and development of the 270,000-acre Tejon Ranch (Ranch). TRC has also met with the California Environmental Protection Agency to discuss the outline of TRC's project plans. Because of the exceptional natural resource values of the Ranch, both of our agencies have been delighted to learn that you have worked with various environmental groups (Resource Groups) to develop a conservation and land use agreement (Ranchwide Agreement) that identifies and designates planned conservation areas (Conserved Areas), planned development areas (Developed Areas) and the permitted activities within those areas. As it has been described to us, the Ranchwide Agreement would foster the orderly conservation and development of the Ranch and provide for the permanent conservation of almost 90 percent of the Ranch. We understand that the Ranchwide Agreement is at a conceptual level at this time, but that you expect to have final agreement with environmental groups sometime in early May.

In connection with the proposed Ranchwide Agreement, we understand that TRC is seeking policy level recognition of this historic accord from State and Federal agencies and departments. The purpose of this letter is to provide that policy recognition exclusively in relation to this planned transaction for the Ranch.

Because of the unique factors involved in this project, this policy recognition is not intended to, and does not, serve as precedent for lands other than those within the Ranch.

To that end, we offer the following policy statements in support of the Ranchwide Agreement:

Mr. Robert A. Stine May 1, 2008 Page 2

- Based on your description of the Ranchwide Agreement, we understand that of the approximately 270,000 acres comprising the Ranch, the Ranchwide Agreement would provide for the permanent preservation of at least 178,000 acres and for the option to preserve an additional 62,000 acres through the purchase of conservation easements, or potentially fee title, for an anticipated total of approximately 240,000 acres, or almost 90 percent of the total Ranch acreage. Because of the many unique factors noted above, including the sheer magnitude of this conservation effort and the significant resource values attributed to this property, and in viewing the 240,000 acres in the Conserved Areas in a holistic manner, we expect that TRC will be allowed to use those Conserved Areas and corresponding natural resource values associated with these Conserved Areas to meet the land conservation and corresponding natural resource mitigation requirements for and the planned development and other activities within the Developed Areas, including the designated planned development projects of Tejon Mountain Village, Centennial and Grapevine, subject to potential limitations for Conserved Areas acquired using public funds as described below.
- Though actual mitigation requirements for the planned development and other activities within the Developed Areas cannot be known prior to regulatory review, given the large amount and high natural resource values in these Conserved Areas, we do not anticipate that TRC would be required to acquire or use lands outside of Ranch property to satisfy natural resource mitigation requirements. Only after a full evaluation of these lands, and a determination is made that the required mitigation can not be found on the Ranch, would we look outside the Ranch for mitigation.
- For portions of the Conserved Areas that are permanently preserved by conservation
 easements, or potentially fee title, acquired using public funds, the use of these lands for
 mitigation purposes would not be allowed unless the potential mitigation use of these
 lands is taken into account in the price paid and unless mitigation uses are allowed by
 applicable laws including those governing the public funding source(s) used to fund the
 acquisition.
- In order to provide an integrated and comprehensive approach to the management of lands and resources within the Conserved Areas, we understand that the parties have agreed to create an independent conservancy (Tejon Conservancy) as part of the Ranchwide Agreement. Provided that the Tejon Conservancy meets applicable legal requirements for holding mitigation land and conservation easements and assuming corresponding long-term mitigation monitoring and other mitigation obligations, the Tejon Conservancy could serve as the appropriate and preferred entity to hold conservation easements and/or title to mitigation lands granted by TRC, and to manage those lands, subject to regulatory requirements imposed pursuant to project permitting for the Developed Areas.

Mr. Robert A. Stine May 1, 2008 Page 3

> We appreciate the commitment of TRC and the Resource Groups to work with California State Parks and other stakeholders toward creation of a State Park within the Ranch. A large park, extending from the Mojave Desert, across the Tehachapi Mountains, and into the grasslands of Tejon Valley, would be an extraordinary addition to California's state park system, providing meaningful public access to the Tehachapi Mountains. The Tejon Conservancy would be a valued partner in planning and supporting this State Park.

This letter is intended to set forth policy statements in support of the Ranchwide Agreement. As specific projects are proposed, TRC and other parties engaged in the planned development or other activities on the Ranch will be required to apply for and obtain all permits, licenses and approvals required under applicable law, including compliance with the California Environmental Quality Act and all other state laws. Final determinations regarding permit and mitigation requirements for those activities will be decided by the appropriate agencies and departments as part of, and in accordance with, those processes.

The policy statements in this letter presume that the terms of the final Ranchwide Agreement are substantially consistent with the above description and will in fact be reached. If, for some reason, TRC and the environmental groups are unable to reach a final agreement, we expect that TRC will notify us. Again, we applaud the Tejon Ranch Company for working to reach such a significant and historic agreement to address the long-term future of Tejon Ranch.

Sincerely,

Mike Chrisman, Secretary for Resources

Ruth Coleman, Director

California State Park

John Donnelly, Director Wildlife Conservation Board

Don Koch, Director

Department of Fish and Game

Linda Adams, Secretary for Environmental Protection

Tam Doduc, Chair, State Water Resources Control Board

Attachment 2

Email excerpts regarding removal of Tejon Ranch lands

From: Graham Chisholm <graham.chisholm@gmail.com>

Sent: Tuesday, August 20, 2019 3:28 PM

To: Greg Medeiros <gmedeiros@tejonranch.com>

Cc: Hunt Gary <ghunt@calstrat.com>; Michael Houston <mhouston@tejonranch.com>

Subject: [External] Re: Fwd: AVRCIS

Greg, I double checked dates, and wanted to clarify that I mean Thursday, Oct. 10th (not the 11th).

Thanks. Graham

On Wed, Aug 14, 2019 at 8:55 AM Graham Chisholm <graham.chisholm@gmail.com> wrote:

Greg, thanks for the follow up. We would propose October 11th (Thursday). Scott Fluery (ICF) is the only one of us based in southern California and at this point we'd propose that we either meet in person in Sacramento/San Francisco or convene a call with web access to carefully go over maps that will indicate how we will have addressed the concerns that have been raised about the display of model results. Obviously in person is preferable.

Due to the prior experience, we will not be circulating a copy of the revised draft to any stakeholders prior to resubmission, but are happy to walk through in specific detail the issues the Tejon Ranch Company has raised.

Thanks. Graham

On Tue, Aug 6, 2019 at 5:38 PM Greg Medeiros <gmedeiros@tejonranch.com> wrote:

Hello Graham,

Thank you for the follow up email. The dates you propose are fine with my schedule. However, I would prefer to move the meeting to the Los Angeles area. Also, to make the meeting as productive and efficient as possible. I would like a copy of the draft AVRCIS Report for my review prior to the meeting. Do you have a preferred date during the week of October 7?

Greg

Greg Medeiros

Vice President of Community Development - Centennial



27220 Turnberry Lane, Suite 190

Valencia, CA 91355

(661) 705-4460 Direct

www.TejonRanch.com

From: Graham Chisholm < graham.chisholm@gmail.com>

Sent: Tuesday, August 6, 2019 5:27 PM

To: Hunt Gary <<u>ghunt@calstrat.com</u>>; Michael Houston <<u>mhouston@tejonranch.com</u>>; Greg Medeiros

<gmedeiros@tejonranch.com>
Subject: [External] Fwd: AVRCIS

Greg, Gary and Michael, confirming that you received my email regarding getting together to review how the draft was reviewed prior to our next submission. Thanks. Graham

------ Forwarded message ------

From: Graham Chisholm <graham.chisholm@gmail.com>

Date: Tue, Jul 30, 2019 at 11:57 AM

Subject: Re: AVRCIS

To: Greg Medeiros < gmedeiros@teionranch.com>

Cc: Paul Edelman < edelman@smmc.ca.gov, ronald.unger@wildlife.ca.gov < ronald.unger@wildlife.ca.gov >, Beale

Chris <<u>cbeale@resourceslawgroup.com</u>>, Gary Hunt <<u>ghunt@calstrat.com</u>>, Michael Houston

<mhouston@tejonranch.com>

Dear Greg,

Following up on my earlier email, I wanted to see if we can organize a meeting to discuss the Antelope Valley draft RCIS that is being revised. Given the challenge of schedules, I wanted to see if one of the follow dates would work for a meeting in Sacramento: Oct. 7, 10, or 11 (Mon, Thurs, Friday). The ICF team would describe the draft and share maps that will indicate how the modeling results are not extended beyond the RCIS boundary (which exclude TRC lands). Unfortunately, Chris Beale will not be able to join on those dates.

Let me know if those	dates would work for	you and anyone else	you'd like to have	join the meeting.
----------------------	----------------------	---------------------	--------------------	-------------------

Thanks, Graham

On Tue, Jun 18, 2019 at 1:51 PM Graham Chisholm < graham.chisholm@gmail.com > wrote:

Dear Greg, thanks for your email, once the technical consultant completes the work and before we are prepared to resubmit, we will set up a time to do a webinar to review. Chris Beale also confirmed this with Jennifer Hernandez. I don't expect that that will occur until at least mid-August due to work flow.

Thanks. Graham

On Tue, Jun 18, 2019 at 1:48 PM Greg Medeiros <gmedeiros@tejonranch.com> wrote:

Hello Graham,

In response to your offer to meet to confirm removal of Tejon Ranch from maps and the scientific remodeling in the draft AVRCIS, as noted in the attached email exchange between our general counsel and you, I am writing to touch base on the status of your update and revision of the AVRCIS.

When do you think you will be in a position to share the changes to the maps and scientific re-modeling that you have offered to implement to fully remove Tejon Ranch from the AVRICS (consistent with the removal of the Ranch from the study area)? As we understand it from your attached email, and as is our expectation, the study will be revised to update the mapping and scientific re-modeling to not have Tejon Ranch land included. I am available at a time that is convenient for both of us to discuss this and to review the updated draft.

Thank you,

Greg Medeiros

Greg Medeiros

Vice President of Community Development - Centennial



27220 Turnberry Lane, Suite 190

Valencia, CA 91355

(661) 705-4460 Direct

www.TejonRanch.com

Graham Chisholm

- c. 510-409-6603
- e. graham.chisholm@gmail.com

Graham Chisholm

- c. 510-409-6603
- e. graham.chisholm@gmail.com

Michael Houston

From:

Michael Houston

Sent:

Friday, May 24, 2019 10:33 AM

To:

Graham Chisholm

Cc:

Paul Edelman; ronald.unger@wildlife.ca.gov; Beale Chris; Gary Hunt

Subject:

RE: Letter pertaining to Antelope Valley Regional Conservation Investment Strategy

Attachments:

FW: Call Status; Fwd: Letter pertaining to Antelope Valley Regional Conservation

Investment Strategy

Mr. Chisolm,

I think our most significant concern regarding the lack of communication to date relates to the fact that Tejon Ranch had no prior understanding of what had been done in the most recent AVRCIS submittal, given that we'd previously been told that the study area and modeling would exclude Tejon Ranch (and really should exclude all area outside the study area) and for all the reasons raised in my prior letters. As reflected in Gary Hunt and Jennifer's responses (both attached), our awareness occurred only after the May 7th DMCA meeting and both have no record of being contacted.

Having said that, I appreciate your willingness to implement changes that are consistent with the fact that Tejon Ranch is outside the study area, as noted in your email below. Since you've offered, it probably would be appropriate at some point for us to evaluate the changes to modeling in depictions or narrative to ensure that your commitments are being lived up to.

Of course, we reserve all our rights and remain concerned about the AVRCIS process in general.

Thank you, Mike

Michael R.W. Houston Senior Vice President and General Counsel



P.O. Box 1000 | 4436 Lebec Road Teion Ranch, CA 93243 (661) 663-4230 Direct www.TejonRanch.com www.TejonOutlets.com

Bio: http://tejonranch.com/company-executives/senior-vice-president-general-counsel/



1843 • 2018

CONFIDENTIALITY NOTICE: The information in this e-mail message is intended for the confidential use of the addressees only. The information is subject to the attorney-client privilege and/or may be attorney work-product. Recipients should not file copies of this e-mail with publicly accessible records. If you are not an addressee or an authorized agent responsible for delivering this e-mail to a designated addressee, you have received this e-mail in error, and any further review, dissemination distribution, copying or forwarding of this e-mail is strictly prohibited. Moreover, such inadvertent disclosure shall not compromise or waive the attorney-client privilege as to this communication. If you received this e-mail in error, please notify us immediately at (661)663-4230. Thank you.

From: Graham Chisholm < graham.chisholm@gmail.com>

Sent: Wednesday, May 22, 2019 10:50 AM

To: Michael Houston < mhouston@tejonranch.com>

Cc: Paul Edelman <edelman@smmc.ca.gov>; ronald.unger@wildlife.ca.gov; Beale Chris

<cbeale@resourceslawgroup.com>; Gary Hunt <ghunt@calstrat.com>

Subject: Re: Letter pertaining to Antelope Valley Regional Conservation Investment Strategy

Mr. Houston,

Thanks for your response, I will discuss with those involved in preparing the next revised draft.

To correct and update your message indicating the lack of response, please note that I did not reach out to Mr. Hunt, please see my email on May 14th (below). I would have to go through phone records to find the date/time when I left Mr. Hunt a message seeking to discuss the Antelope Valley RCIS earlier this year. Further, Chris Beale left Ms. Hernandez a voice on the afternoon of May 17, 2019 and did not receive a response as of today.

Further to my message, we'd be happy to meet with you or representatives to walk through how we intend to revise the draft, otherwise we will move forward and ensure that the depiction of the modeling results only cover the RCIS area.

Regards, Graham Chisholm

Graham Chisholm <graham.chisholm@gmail.com>

to Hunt	
<u> </u>	

Gary, hopefully you haven't lost my number, I left you a message regarding Antelope Valley several months ago, a d never heard back.

Please let me know if you like to speak.

Thanks.

On Wed, May 22, 2019 at 10:26 AM Michael Houston mhouston@tejonranch.com wrote:

Mr. Chisolm and Mr. Edelman,

Initially, thank you both for the responses you provided. I've included an email that Mr. Edelman separately sent me yesterday, as an attachment to this email chain, for ease of communication. As reflected in my correspondence over the past year and a half (primarily directed to DMCA, and most recently to the Department of Fish & Wildlife), the most concerning aspect of this process has been attempting to understand what is occurring. I'll let my earlier correspondence speak for itself, in regard to what I think has been a less than clear or transparent process, but I pin that concern on the fact that nominally private entities have been managing and preparing a study that should really be undertaken through a governmental process (as statutorily required). I sincerely hope that your respective recent responses are an indication that the commitment made to us in 2017 will, in fact, be honored.

Permit me to clarify several points and raise them in a manner that is responsive to each of your comments.

- 1. As mentioned in my letter yesterday to Mr. Unger, we are aware that the current AVRCIS study area does not include Tejon Ranch. The concern, however, as expressed in my letter, is that the mitigation priority modeling and visualizations depicting this modeling extend beyond the study area and such depictions include Tejon Ranch and other lands outside the boundary. The letter sent to Mr. Unger included several examples from the February 2019 Draft AVRCIS that demonstrate this point (which are also attached to this email). The August September 2017 correspondence from Mr. Beale and Mr. Chisolm and our September 2017 follow-up (all of which were noted and attached to our letter to DFW) made it clear that our expectation was not just to be removed from the formal study area, but to ensure that any graphical or textual discussion of mitigation modeling also excluded Tejon Ranch. Indeed, it makes sense to delimit the modeling to the study area, and our letters have provided several reasoned and practical reason to do so.
- 2. As a result, the current February 2019 Draft AVRCIS includes graphical depictions that can and should be modified so as not to extend the modeling beyond the study area. As Mr. Chisolm notes below, this is likely a "relatively easy solution" that probably involves modification to the multiple figures and depictions throughout the draft AVRCIS. I will defer to those that prepared the document as to whether any text or tables also need modification.
- 3. Bear in mind that we understood this issue was being resolved and it was only after we received notice of the May 7th DMCA meeting, attended that meeting, made a public records request to both DMCA and DFW, and received the February 2019 Draft AVRCIS that we thereafter learned the commitment made to us in 2017 was not entirely followed through. In that regard, and for clarity, let me correct Mr. Chisolm's comments below that (1) Jennifer Hernandez did not hear from anyone on this topic since the May 7th meeting and (2) only after Mr. Hunt reached out to others who have been involved in the AVRCIS process did Mr. Chisolm indicate on May 15th he was going to contact Mr. Hunt (which did not happen, although it bears mentioning that Mr. Hunt was out of the country for the past two weeks). At no point prior to our attending the May 7th DMCA meeting did we hear from any representatives preparing the AVRCIS before the AVRCIS's submittal to DFW in February.

I am happy to discuss further how you intend to implement the "relatively easy solution" you think can be accomplished. I do believe the solution is an easy one that involves revising the depictions so that modeling is only depicted within the AVRCIS boundary.

Sincerely,

Mike

Michael R.W. Houston
Senior Vice President and General Counsel
** A manage and a special field in the last a special field and the field of the special field and the special
P.O. Box 1000 4436 Lebec Road
Tejon Ranch, CA 93243
(661) 663-4230 Direct
www.TejonRanch.com
www.TejonOutlets.com
Bio: http://tejonranch.com/company-executives/senior-vice-president-general-counsel/

CONFIDENTIALITY NOTICE: The information in this e-mail message is intended for the **confidential** use of the addressees only. The information is subject to the attorney-client privilege and/or may be attorney work-product. Recipients should not file copies of this e-mail with publicly accessible records. If you are not an addressee or an authorized agent responsible for delivering this e-mail to a designated addressee, you have received this e-mail in error, and any further review, dissemination distribution, copying or forwarding of this e-mail is strictly prohibited. Moreover, such inadvertent disclosure shall not compromise or waive the attorney-client privilege as to this communication. If you received this e-mail in error, please notify us immediately at (661)663-4230. Thank you.

From: Graham Chisholm < graham.chisholm@gmail.com >

Sent: Tuesday, May 21, 2019 1:27 PM

To: Michael Houston < mhouston@tejonranch.com >; Hunt Gary < ghunt@calstrat.com >

Cc: ronald.unger@wildlife.ca.gov; Beale Chris < cbeale@resourceslawgroup.com >; Paul Edelman

< edelman@smmc.ca.gov > Subject: Re: Letter pertaining to Antelope Valley Regional Conservation Investment Strategy

Dear Mr. Houston, thank you for copying me on your letter addressed to Ron Unger. In initial review it seems like there

could be a relatively easy solution to addressing the concern related to underlying modeling data that appears outside

the RCIS boundary.

In the past week, we have reached out to Gary Hunt and Jennifer Hernandez without response, but we'd be happy to work with you to arrange a time to meet either in person or by phone to see if your issue of concern can be resolved.

Please let me know what would be most convenient for you.

Regards,

Graham Chisholm

On Tue, May 21, 2019 at 9:57 AM Michael Houston <mhouston@tejonranch.com> wrote:

Mr. Unger,

Please see the attached letter of today's date.

Thank you,

Michael R.W. Houston

Senior Vice President and General Counsel



Michael Houston

From: Sent:	Graham Chisholm <graham@csgcalifornia.com> Monday, September 18, 2017 7:46 AM</graham@csgcalifornia.com>
Sent. To:	jennifer.hernandez@hklaw.com; ghunt@calstrat.com
Cc:	Michael Houston; Paul Edelman; Spencer Eldred; elemke@counsel.lacounty.gov;
	scoleman@counsel.lacounty.gov
Subject:	Tejon Ranch & the Antelope Valley RCIS
lannifor and Came	
Jennifer and Gary,	
This follows up on our Aug	ust 14th call, on which we shared that we would be taking a recommendation to remove the
	to the RCIS steering committee and that Chris Beale would let Jennifer know the
was comfortable with the	n me that he spoke with Jennifer on August 18th and let her know that the steering committee recommendation to remove Tejon Ranch from the draft Antelope Valley Regional
	Strategy (AVRCIS). ICF International is modifying the draft AVRCIS in order to implement the gremoving references to the Tejon Ranch from the draft AVRCIS' narrative analysis and
When the draft AVRCIS is s	submitted to CDFW for review it will not include the Tejon Ranch.
Thanks and with regards,	
Graham Chisholm	
Cc:	
Paul Edelman	
Elain Lemke	
Starr Coleman	
Michael Houston	

Michael Houston

From:

CBeale@resourceslawgroup.com

Sent:

Tuesday, August 15, 2017 1:57 PM

To:

Jennifer.Hernandez@hklaw.com

Subject:

AV RCIS study area

Jennifer, after consulting with the AV RCIS steering committee, ICF will be removing Tejon Ranch from the AV RCIS study area, as requested by Tejon Ranch.

Chris Beale

RESOURCES LAW GROUP, LLP 555 CAPITOL MALL, SUITE 1090 SACRAMENTO, CA 95814 916.442.4880 916.442.4193 (FAX) cbeale@resourceslawgroup.com www.resourceslawgroup.com

This email may contain confidential or privileged information, or attorney work product. Only the intended recipient may disclose, copy, distribute, or otherwise use its contents or attachments. If you received this email in error, please contact Chris Beale immediately at the telephone number or email address above.

Attachment 3

June 15, 2016 DMCA Staff Reports regarding AVRCF (two staff reports)

DESERT AND MOUNTAIN CONSERVATION AUTHORITY

MEMORANDUM

TO: The Governing Board

FROM: Joseph T. Edmiston, FAICP, Hon. ASLA, Executive Officer

DATE: June 15, 2016

SUBJECT: Agenda Item XIII: Discussion and possible action regarding the Antelope Valley Regional Conservation Framework (RCF) project and official Desert and

Mountain Conservation Authority involvement.

<u>Staff Recommendation</u>: That the Governing Board receive a briefing on the proposed Antelope Valley Regional Conservation Framework (RCF) project and provide any direction to staff.

<u>Background</u>: The California Department of Fish and Wildlife (CDFW) working with other State agencies and private groups is working on pilot projects called Regional Conservation Frameworks (RCF). This working group has determined that the Antelope Valley is an ideal location for such a project. A grant from the Windward Fund to a company called ICF has funded the preparation of an Antelope Valley Regional Conservation Framework. The study area will include most of Antelope Valley but the initial plan most likely would concentrate on the southwest corner of the valley. A Regional Conservation Assessment (RCA) will be part of the RCF.

The DMCA has been invited to be on the AVRCF steering committee that will meet for the first time on June 13th. Staff will be attending that meeting. On the June 22nd a meeting for an advisory committee will be held in Lancaster. Staff will be attending that meeting. The tentative schedule calls for the submittal of a draft RCF to CDFW in January 2017.

The DMCA is positioned to play a key role in the implementation of the RCF as an entity to hold and acquire properties and conservation easements. Staff will know a lot more about potential DMCA roles and timing after the June 13th meeting. The text on the following page was prepared by the consultants as a brief project description.

Agenda Item XIII June 15, 2016 Page 2

Antelope Valley Regional Conservation Framework Description

The Antelope Valley Regional Conservation Framework (RCF) is part of a state-wide effort to pilot a new flexible conservation planning tool, to identify high priority conservation areas within a region that can be proactively protected, restored, and managed. These RCFs will identify wildlife, fisheries, and habitat conservation needs including conservation actions needed to address climate change and protect wildlife corridors on a regional scale. The RCFs will be an important tool to guide and coordinate public and private investments in habitat conservation, wildlife and fisheries recovery strategies, infrastructure planning and development, and compensatory mitigation for impacts to threatened and endangered species and other natural resources.

The RCFs are voluntary, non-regulatory tools that will serve a number of beneficial purposes, including support proactive conservation planning in advance of development pressures, which will help reduce potential conflicts that may arise at the individual project stage. In addition, RCFs may guide conservation investments by state, federal, local and private entities and provide a basis for the development of advance mitigation agreements.

Regional Conservation Frameworks can also be used as a foundation for future action for communities that want to develop more comprehensive plans such as Natural Community Conservation Plans (NCCPs) or regional Habitat Conservation Plans (HCPs).

With private foundation support and coordination by the Conservation Strategy Group, ICF has teamed with the Conservation Biology Institute (CBI) and Terry Watt Consulting to develop the draft Antelope Valley Regional Conservation Framework. CBI will provide support on key technical tasks including management of GIS data; providing consultant team, client, and stakeholder access to GIS information; an assessment of climate change vulnerability; and general advisory support on conservation issues in the Antelope Valley and greater West Mojave Desert. CBI will manage all relevant existing data and any new data in Data Basin, an online mapping interface that provides visual tools so that stakeholders and technical participants are able to easily interpret the data being used in the planning process. Terry Watt Consulting will lead stakeholder facilitation for the Antelope Valley RCF, with logistical support from ICF public outreach staff.

The Antelope Valley RCF will build on the data, analyses, and conservation strategies that were developed as part of the Desert Renewable Energy Conservation Plan (DRECP). This RCF will also dovetail with the stakeholder engagement that has been so important to the DRECP process. This RCF will distill the information in the DRECP for the RCF study area and create a framework that will expand the utility of that information beyond its current application for renewable energy planning. An important driver in the

Agenda Item XIII June 15, 2016 Page 3

development of an RCF is the information contained in a Regional Conservation Assessment (RCA). The DRECP along with other regional assessments such as the Mojave Desert Ecoregional Assessment (TNC 2010) will provide the key information for the RCA, and will be integrated into the Antelope Valley RCF. ICF assumes that very little new data will need to be collected or generated, with perhaps the exception of a limited number of additional species models. Where possible we attempt to identify presumed gaps in data that will need to be filled. In some cases, those gaps may not be apparent until the RCF is under development.

DESERT AND MOUNTAIN CONSERVATION AUTHORITY

MEMORANDUM

TO:

The Governing Board

FROM:

Joseph T. Edmiston, FAICE, Hon. ASLA, Executive Officer

DATE:

June 15, 2016

SUBJECT:

Agenda Item XIV: Consideration of resolution authorizing: 1) an application for, and acceptance of, a Windward Fund grant for staff involvement in the Antelope Valley Regional Conservation Framework project, and 2) entering into a contract with the Mountains Recreation and Conservation Authority for staff services.

<u>Staff Recommendation</u>: That the Governing Board adopt the attached resolution authorizing: 1) an application for, and acceptance of, a Windward Fund grant for staff involvement in the Antelope Valley Regional Conservation Framework project, and 2) entering into a contract with the Mountains Recreation and Conservation Authority for staff services.

<u>Background</u>: The California Department of Fish and Wildlife (CDFW) working with other State agencies and private groups is working on pilot projects called Regional Conservation Frameworks (RCF). This working group has determined that the Antelope Valley is an ideal location for such a project. A grant from the Windward Fund to a company called ICF has funded the preparation of an Antelope Valley Regional Conservation Framework.

The DMCA has been invited to be on the AVRCF steering committee that will meet for the first time on June 13th. On the June 22nd a meeting for an RCF advisory committee will be held in Lancaster. The tentative schedule calls for the submittal of a draft RCF to CDFW in January 2017.

The DMCA is positioned to play a key role in the implementation of the RCF as an entity to hold and acquire properties and conservation easements. Staff will know a lot more about potential DMCA roles and timing after the June 13th and 22nd meetings.

The working group desires to provide DMCA with a \$20,000 grant to fund staff involvement in the preparation of the RCF. To provide such staff services the DMCA would contract with the Mountains Recreation and Conservation Authority.

Attachment 4

September 13, 2017 DMCA Staff Report regarding AVRCIS

DESERT AND MOUNTAIN CONSERVATION AUTHORITY

MEMORANDUM

TO: The Governing Board

FROM: Joseph T. Edmiston, FAICP, Hon. ASLA, Executive Officer

DATE: September 13, 2017

SUBJECT: Agenda Item VII: Consideration of resolution authorizing public agency sponsorship and submission of an Antelope Valley Regional Conservation Investment Strategy (RCIS) to the California Department of Fish and Wildlife for review and approval.

<u>Staff Recommendation</u>: That the Governing Board adopt the attached resolution authorizing both public agency sponsorship and submission of an Antelope Valley Regional Conservation Investment Strategy (RCIS) to the California Department of Fish and Wildlife for review and approval.

<u>Background</u>: At the Governing Board's last meeting in June 2016, there was a discussion item about the evolving Antelope Valley Regional Conservation Investment Framework. Since that time staff has been an active member of the nine entity Steering Committee for the Antelope Valley Regional Conservation Investment Strategy planning effort. The RCIS program evolved out recently approved State legislation to create comprehensive pilot conservation planning programs for specific areas in the State. The program is run through the California Depart of Fish and Wildlife (CDFW). The CDFW project web home page and recently released RCIS guidelines are attached. The Antelope Valley was selected as one of the initial projects.

A private foundation has generously funded ICF Corporation to prepare the Antelope Valley RCIS. ICF has a dedicated planning team that has produced all of the draft documentation and mapping to date and has run Steering Committee and Advisory Committee meetings. The team includes experienced biologists and a GIS specialist that has worked extensively on the compilation and creation of data layers for the subject area. The ICF team has done an incredible job to date and continues to work on the project using the best available science and substantial public stakeholder input.

Agenda Item VII September 13, 2017 Page 2

The planning team's goal was to submit a draft RCIS to CDFW this August. Currently, CDFW is reviewing a draft Santa Clara County RCIS. The planning team has wisely decided to wait for CDFW comments on that document to improve the efficiency of producing the first AV RCIS draft submitted to CDFW. The program requires a public agency sponsor for each RCIS. As discussed at the 2016 DMCA meeting, for a host of reasons the DMCA appears to be the best positioned agency to be the public sponsor. To avoid any delay in the progress of the Antelope Valley RCIS program, staff brings before the Governing Board the opportunity to authorize the DMCA as the public agency sponsor for the program.

To date, the RCIS Advisory and Steering committees have had multiple meetings to shape the RCIS approach and draft documents. In March the DMCA convened a publicly noticed meeting in Lancaster. Materials are on the DMCA website AND attached. In April the RCIS planning team, held a public meeting with the Association of Rural Town Councils. The planning team has incorporated over 700 comments to date. The public meeting presentation and an overview presentation of the current administrative draft are attached for background. Additional draft figures showing the project methodologies, mapping, and processes are also attached.

Once the planning team submits the first draft to CDFW, there will be a minimum 30 day public comment period. Following that period, the planning team and CDFW will work to improve the document. It must be emphasized that this is a science based planning document with no regulatory authority. It will be a guide to both development and mitigation efforts. Participation is one hundred percent voluntary and any individual or entity can participate or not. The first step--of getting CDFW to approve the AV RCIS-does not involve any mitigation agreements, credits, deals, or anything of that nature. After an approved RCIS is in place, any entity can work with CDFW on Mitigation Credit Agreements that must be consistent with the RCIS.

Having had access to the most recent administrative draft, staff is confident that the document submitted to CDFW will be of high caliber and reflective of the missions of the DMCA and most stakeholders. The Steering Committee will continue to provide input on the document. The Steering Committee is composed of the DMCA, Transition Habitat Conservancy, Conservation Strategies Group, California Energy Commission, Los Angeles County Regional Planning, SoCal Edison, LA Metro, The Nature Conservancy, and the Sierra Club.

The planning team's desire is to submit the first complete draft to CDFW and let public comment shape the document at that juncture. Staff concurs with the importance of moving the document forward so that the important scientific and planning information is available and recognized by CDFW. The staff recommendation is for the Governing Board to authorize the DMCA being the official public sponsor agency for the AV RCIS and

Agenda Item VII September 13, 2017 Page 3

to potentially submit the document. However, more likely the planning team will submit the document.

Both Los Angeles County and the Tejon Ranch, Corporation have submitted objections on the inclusion of areas in the RCIS. The County wanted designated Economic Opportunity Areas be excluded. That request has been rejected because it would completely warp the scientific modeling and outright exclude critical habitat areas. Some of those EOAs are in County-designated Significant Ecological Areas. The planning team has not made a decision (to staff's knowledge) as of yet about Tejon Ranch's request. Item 6(e) on this agenda addresses Tejon Ranch's concerns both about the RCIS and the DMCA's participation in the RCIS process.

The RCIS process is entirely new. The guidelines regarding implementation are not detailed. Much of how the RCIS program will actually work must be flushed out over time. Without question it will provide an unparalleled level of scientific and land use data on a single platform. Without question it will provide a powerful science based tool to expand the quality and quantity of biological mitigation in the study area. All of this must occur with the approval of the CDFW. Apprehensions about exactly how the implementation will play out should be outweighed by the above guaranteed advantages. In perspective, the existing process and available planning and mitigation tools are woefully inadequate to protect one of the most unique ecosystems in California.

The planning team and committees are shouldering the burden and expense of the work. To get through the CDFW RCIS approval process will not strain DMCA staff. All projected RCIS submission fees will be paid through other sources. The extent to which the DMCA gets involved in the preparation of Mitigation Credit Agreements can be determined in the future. There are no DMCA obligations involved. The RCIS will require scientific updating in ten years to remain valid. Hopefully the success of the program will make that update effort a non-issue at that juncture.

Attachment 5

May 21, 2019 Letter from Tejon Ranch to DFW re conflicts (with attachments)



May 21, 2019

Via Electronic Mail (ronald.unger@wildlife.ca.gov)

California Department of Fish and Wildlife
Attn.: Ron Unger, Environmental Program Mgr.
Habitat Conservation Planning Branch
Landscape Conservation Planning Program
1416 9th Street, 12th Floor
Sacramento, CA 95814

Re: Antelope Valley Regional Conservation Investment Strategy ("AVRCIS")

Dear Mr. Unger,

Tejon Ranch Company, on behalf of itself and its subsidiary/affiliated entities Tejon Ranchcorp and Centennial Founders, LLC (collectively, the "Tejon Ranch"), sends this letter to insist that the California Department of Fish & Wildlife ("DWF") take no further action on the AVRCIS until such time as those involved in its preparation unequivocally and entirely remove lands owned by Tejon Ranch not just from the AVRCIS study area (as has already been done in the most recent draft of the AVRCIS), but also from all purported scientific modeling and/or mitigation prioritization descriptions or visualizations contained in the AVRCIS.

As will be explained below, removing Tejon Ranch's lands from the study area, while retaining mapping and descriptions in the AVRCIS that continue to overlay purported scientific modeling and/or mitigation prioritization descriptions or visualizations on Tejon Ranch lands (as well as surrounding areas) confounds not just the purpose of the RCIS statute, but also effects demonstrable harm and damage to Tejon Ranch, other property owners, and public agencies that are outside of the study area. Retaining Tejon Ranch lands in such visualizations and descriptions also is contrary to the written commitments that the AVRCIS preparers have given us, and on which we have relied, as we continue to pursue our entitlements and development of the Centennial project in Los Angeles County. DFW should not countenance such conduct.

Sending this correspondence is not taken lightly by Tejon Ranch. Indeed, we have undertaken significant effort with those preparing the AVRCIS to avoid sending this correspondence. We very much value and appreciate the longstanding relationship that Tejon Ranch shares with the DFW. This correspondence is sent in that spirit of partnership because, unfortunately, Tejon Ranch feels that its concerns as a stakeholder in the AVRCIS process have not been heard by those preparing the document that is being presented to DFW for consideration.

1. The AVRCIS is Unnecessary on Tejon Ranch Lands and Contradicts Contractual Requirements

It bears noting that when Tejon Ranch voluntarily agreed to conserve 90% of its 270,000 acre landholdings pursuant to the Tejon Ranch Conservation and Land Use Agreement (the "Ranchwide

P.O. Box 1000 | 4436 Lebec Road Tejon Ranch, CA 93243 661 248 3000 O | 661 248 3100 F May 21, 2019 Page 2 of 7

Agreement"), it did so with the support of DFW. At the time, DFW joined other state agencies to acknowledge and support Tejon Ranch's actions. (See Attachment 1.) The Ranchwide Agreement itself involved countless hours of on-site biological study, analysis and consensus between Tejon Ranch and five well-respected environmental organizations. The result of this extensive study was the development of a conservation plan that protected areas of Tejon Ranch with some of the highest conservation priorities, while identifying the remaining 10% as areas where development would be more appropriate.

The Ranchwide Agreement obligates Tejon Ranch to preserve and conserve approximately 240,000 acres of its property through the phased dedication of conservation easements to the independent Tejon Ranch Conservancy; to date over 100,000 acres have been put under conservation easements in furtherance of the Ranchwide Agreement. Locating these easements was the subject to significant analysis and negotiation between Tejon Ranch and the resource groups during preparation of the Ranchwide Agreement. Additionally, and specific to Tejon Ranch's request for exclusion from **both** the AVRCIS study area and from any mapping of mitigation priorities undertaken by the AVRCIS, the Ranchwide Agreement states that the "commercial operation of a mitigation bank, or the sale or other transfer of mitigation 'credits'" within conservation easements is prohibited. (See Ranchwide Agreement, Exh. M, § 2(a)(11).)

As a result of the Ranchwide Agreement, there is no land on Tejon Ranch to achieve the AVRCIS's primary purpose – nor does it therefore make sense to include purported scientific modeling and/or mitigation prioritization descriptions or visualizations that extend beyond the AVRCIS boundary. Simply put, the Ranchwide Agreement (i) already establishes a binding and comprehensive framework on Tejon Ranch for mitigating impacts of development, (ii) creates the funding mechanism by which such preservation will be maintained in perpetuity and (iii) does not authorize conservation on Tejon Ranch lands as described in the proposed draft AVRCIS.

For this reason alone, Tejon Ranch's land must be *entirely* excluded from both the AVRCIS study area (as has already occurred) *and* from purported scientific modeling and/or mitigation prioritization descriptions or visualizations from the AVRCIS.

2. The AVRCIS Process is Plagued by Conflicts of Interest, Precluding its Consideration by DFW

The AVRCIS has been prepared by a number of non-governmental organizations and a nominal governmental agency known as the Desert & Mountain Conservation Authority ("DMCA"). It bears noting that several of the organizations involved in preparing the AVRCIS, such as the Center for Biological Diversity and the California Native Plant Society, are presently litigating or will soon be litigating against Tejon Ranch. These (and other) conflicts of interest permeate the AVRCIS process and caution against DFW considering further the AVRCIS.

As referenced in the prior paragraph, the Center for Biological Diversity and California Native Plant Society have both played an active role in development of the AVRCIS, as reflected in Appendix C of the most recent draft AVRCIS (the "February 2019 Draft AVRCIS"). Appendix C of the February 2019 Draft AVRCIS indicates that, as members of the AVRCIS Advisory Committee, these organizations were heavily involved in preparing the draft versions of the AVRCIS by providing information on "ecological resources" and reviewing and commenting on interim AVRCIS work product. This Advisory Committee

¹ See https://www.sec.gov/Archives/edgar/data/96869/000119312508138009/dex1028.htm. Signatories to the Ranchwide Agreement include the Tejon Ranch Conservancy, along with the Natural Resources Defense Council, the National Audubon Society, the Sierra Club, the Endangered Habitats League and the Planning and Conservation League (collectively, "resource groups").

May 21, 2019 Page 3 of 7

met at least four times, as noted in Appendix C. In addition, the representative of the California Native Plant Society also served on the AVRCIS Technical Subcommittee. As reflected in Appendix C, the Technical Subcommittee met seven times and appears to have been heavily involved in decisions on how resources were characterized and prioritized in the AVRCIS. This record indicates that these organizations were able to influence the preparation of the AVRCIS in its earlier as well as current iterations, which documentation was eventually used and acted on in a governmental capacity by DMCA.

Unsurprisingly, the Center for Biological Diversity turned its participation in the AVRCIS process to its advantage by submitting to Los Angeles County a June 2017 "administrative draft" AVRCIS as part of a comment letter that was critical of Tejon Ranch's Centennial Specific Plan.² Effectively, the Center for Biological Diversity weaponized an administrative draft document that it participated in creating for its self-serving purpose of opposing a development project within the draft document's initial study area – a study area that now nominally does not include Tejon Ranch. It should not be surprising, then, having used a draft document it helped create, that the Center for Biological Diversity has mentioned multiple times since the Los Angeles County Board of Supervisor's December 11, 2018 approval that it intends to file suit over approval of the Centennial project. The Center for Biological Diversity is also presently a named plaintiff in two other suits against Tejon Ranch projects.

Separately, the California Native Plant Society has also been vocally critical of the Centennial project and has submitted written comments to Los Angeles, indicating its intention to file suit on approval of the Centennial project. The individual representative of the California Native Plant Society who has participated in the AVRCIS process and is listed in Appendix C of the most recent draft AVRCIS, Greg Suba, has sought to influence other state agencies to oppose Centennial. See Attachment 2.

Separately, each of the resource groups (who are signatories to the Ranchwide Agreement) participated in preparing the draft AVRCIS. Members of these resource groups served either on the AVRCIS Steering Committee or the AVRCIS Advisory Committee at some point during the process. Subsequently, many of these resource groups resigned from these committees when confronted with the evident conflict of interest in (i) serving in a governmental or quasi-governmental capacity to approve the AVRCIS, on one hand, and (ii) the potential that their service in preparing the AVRCIS constituted a breach of their fiduciary and contractual obligations under the Ranchwide Agreement, on the other hand.

One example of an obvious conflict was the participation and leadership of Ms. Terry Watt in the development of the AVRCIS. While there is only one reference to Ms. Watt in the most recent draft of the AVRCIS, her leadership in the AVRCIS is extensively documented in the June 2017 administrative draft AVRCIS (including multiple references in Section 6 of that document). During the timeframe Ms. Watt was providing consulting services to DMCA and those preparing the AVRCIS, she concurrently served a member of the Board of Directors of the Tejon Ranch Conservancy and, further, shortly before such activity regarding the AVRCIS she had received reimbursement for professional services from Tejon Ranch for her work with the Tejon Ranch Conservancy. Only after Tejon Ranch objected to these obvious conflicts of interest does it appear Ms. Watt recused herself (belatedly and without legal effect to

² The County of Los Angeles responded to these comments, and specifically addressed and contradicted the analysis of the mitigation and prioritization concepts contained in the June administrative draft AVRCIS. This contradiction is even more forceful in light of the fact there is no pending draft AVRCIS, let alone a complete and approved study. Further, Los Angeles County has similarly objected multiple times to inclusion of "economic opportunity areas" within the approved Antelope Valley Area Plan (AVAP), adopted by the Los Angeles County Board of Supervisors. The AVAP was challenged by the Center for Biological Diversity, but Los Angeles prevailed entirely, resulting in an appellate court decision upholding the AVAP and its environmental analysis. Most recently, Los Angeles County submitted a letter to DMCA reiterating its objections, which is included with this letter as Attachment 4.

May 21, 2019 Page 4 of 7

the prejudice already created and which permeates the AVRCIS process to this date, we might add). Recent correspondence from Ms. Watt is an admission of this conflict. See Attachment 3.

These blatant conflicts of interest do not appear to have been disclosed to the DMCA, DFW or others. Governmental decisions, such as DMCA's decision to act as the "public agency" submitting the AVRCIS or its decision to approve a draft AVRCIS, or such as DFW's decision to approve an RCIS should not involve the participation of such heavily self-interested individuals or groups. Allowing a study to proceed that was tainted at its formative stage, and continuing through the majority of the work being conducted, by these conflicts poses grave public ethics concerns; these concerns cannot be resolved at this late stage by the recusal of those conflicted individuals and groups.

3. The AVRCIS Must be Revised to Reflect the Commitments Made to Tejon Ranch

On May 8, 2019, Tejon Ranch learned that the DMCA submitted the February 2019 Draft AVRCIS to the DFW. At that time, Tejon Ranch also learned that the Santa Monica Mountains Conservancy (which itself negatively commented on the Centennial project that was approved by the Los Angeles County Board of Supervisors) acted to become the "state sponsor" of the AVRCIS (pursuant to Fish & Game Code § 1850(a)).

Until it received the agenda for the May 8th DMCA meeting, Tejon Ranch was unaware of any ongoing activity pertaining to the AVRCIS. In fact, we had been told that the AVRCIS process was on an indefinite hold. So, we were grateful that DFW provided a copy of the February 2019 Draft AVRCIS to us. Upon review of this draft, it became clear that commitments made by those preparing the AVRCIS to entirely remove Tejon Ranch from the AVRCIS had not been honored.

In August and September of 2017, Tejon Ranch communicated its demand to be removed from not just the AVRCIS study area but also from the purported scientific modeling and mitigation priority analysis. As stated in our September 5, 2017 letter to the DMCA and the AVRCIS Steering Committee:

Tejon Ranch understands the AVRCIS will now (and in any future version prepared by DMCA) exclude any reference or depiction of Tejon Ranch lands as being within the AVRCIS study area, and will exclude any discussion of Tejon Ranch lands from substantive analysis. It is our further understanding that any modeling used in the AVRCIS is being revised to account for exclusion of Tejon Ranch lands and such revised modeling will not include discussion, depiction, analysis or reference to Tejon Ranch lands. (See Attachment 5.)

The aforementioned statement confirming our understanding was based on written representations from DMCA representatives on August 15, 2017 stating that, following "consulting with the AV RCIS steering committee, ICF will be removing Tejon Ranch from the AV RCIS study area" (See Attachment 6.) Thereafter, on September 18, 2017, Graham Chisolm, a primary author and consultant of DMCA for the AVRCIS, confirmed in writing Tejon Ranch's understanding:

[T]he steering committee was comfortable with the recommendation to remove Tejon Ranch from the draft Antelope Valley Regional Conservation Investment Strategy (AVRCIS). ICF International is modifying the draft AVRCIS in order to implement the recommendation, including removing references to the Tejon Ranch from the draft AVRCIS' narrative analysis and maps. (See Attachment 7 (emph. supp.).)

Thus, Tejon Ranch not only understood, but detrimentally relied on, the written commitments of DMCA and AVRCIS proponents that the next version of the AVRCIS would not include Tejon Ranchlands in the AVRCIS study area *and* would not include any mapping overlay on Tejon Ranch lands.

May 21, 2019 Page 5 of 7

To our surprise the February 2019 Draft AVRCIS demonstrates that DMCA and those preparing the AVRCIS did not honor their written commitments. Tejon Ranch strongly urges DFW, DMCA and those preparing the AVRCIS to consider taking immediate steps to remove all mapping, depiction, visualization and other analysis or narrative from Tejon Ranch lands. In this case, Tejon Ranch has and is undertaking significant activity and incurring costs in relation to the planning and development of the Centennial project in reliance of the prior commitment that Tejon Ranch is being *entirely* removed from the AVRCIS. Not abiding by DMCA's commitment creates significant risk to DFW, DMCA and those preparing the AVRCIS. (See HPT IHG-2 Properties Trust v. City of Anaheim (2015) 243 Cal.App.4th 188.)

4. Other Infirmities Plague the AVRCIS Process, Rendering it Unlawful

The process to prepare and submit *any version* of the AVRCIS has been tainted by violations of state law. Without fully cataloguing these violations, which we reserve our right to do at a later date, there are several concerns that call into question the AVRICS process to date and which preclude DFW from taking any action on the current AVRCIS.

First, only a public agency has statutory authority to "propose", "develop", "create" or "submit" an RCIS for DFW's consideration. (Cal. Fish & Game Code §§ 1852(a), 1854(c).) The statute does not contemplate or authorize the preparation of an RCIS by private parties. Nor does the statute contemplate or authorize private party preparation of an RCIS to avoid compliance with applicable law, such as governmental transparency statutes found in the Brown Act, the Public Records Act or the Political Reform Act.⁴ (Compare, Cal. Fish & Game Code § 1854(c) subdiv. (3)(A) with (D) (speaking to circumstances for holding a meeting where a "public agency proposing a strategy" has initiated an RCIS either before or following January 1, 2017).) For similar reasons, the statute does not permit private preparation of an RCIS, which is later "adopted" by a public agency in an effort to skirt applicable laws.

Notwithstanding the clear statutory requirement that an RCIS be developed, created and submitted by a public agency, the AVRCIS process did not involve the required public agency sponsorship until September 13, 2017 – at which time DMCA's governing body acted, *for the first time*, to interject itself as the sponsor of the AVRCIS.⁵

The agenda for the September 13, 2017 regularly scheduled meeting of the DMCA included an item to officially (and for the first time) authorize DMCA to be the "sponsor" for the AVRCIS and to authorize submittal of "an AVRCIS" to the Department. As part of a staff report and discussion on this agenda item, staff for DMCA stated that (a) the AVRCIS process to that date had been purely private in nature and (b) it was the intention of those actually preparing the AVRCIS to avoid public scrutiny of their work

³ Numerous maps in the February 2019 Draft AVRCIS continue to include purported scientific modeling and mitigation prioritization overlaid on Tejon Ranch lands. As examples, attached hereto at <u>Attachment 8</u> are several maps from the February 2019 Draft AVRCIS. These maps, all other maps, and any other narrative or analysis must be revised to remove any such overlay from Tejon Ranch lands.

⁴ Based on analysis to date by Tejon Ranch, including review of records provided by DMCA, we believe that the AVRCIS process has encountered violations of all three of these statutes. As examples, this letter identifies conflicts of interest in those who have participated in preparing the AVRCIS. For the time being we reserve our rights with respect to these issues. It does bear noting, however, that each of these statutes includes private attorney general provisions and the ability to seek advice from (or bring complaints to) other independent state agencies.
⁵ Prior to this September 13, 2017 meeting, the DMCA governing board only received two briefings on the "regional conservation framework" (the precursor to the RCIS process, which precursor had no basis in statute) and acted to receive a grant to assist with the RCF. At no time did the DMCA governing board, prior to September 13, 2017, take any action that could remotely be viewed as authorizing sponsorship, creation or preparation of the AVRCIS.

May 21, 2019 Page 6 of 7

product until it was submitted to the Department. A full transcript of the September 13, 2017 meeting has been prepared by Tejon Ranch from audio files provided by DMCA. This transcript can be provided to DFW later, if needed. However, those statements made at the September 13, 2017 meeting that are germane to demonstrating the *intentional* desire to maintain secrecy are as follow:

Mr. Edelman: "But right now, it's a private document that's moving forward through this planning team hired by Bechtel and the Windward Foundation." (Minute 21:58)

Mr. Edelman: "Since you haven't seen the final draft of it, and that the people who are preparing it don't want that final draft to go public until it goes to the Department of Fish and Wildlife, that you could make it so that the chair could get final approval of it, potentially to... Before it gets submitted to Fish and Wildlife." "But that the planning team really thought it would be better, and move the process along farther, if it could go to that stage without being widely distributed public wide." (Minute 34:40.)

Against this factual background, it is also important to note that the February 2019 Draft AVRCIS inaccurately represents to DFW that the AVRCIS process was initiated by DMCA in 2016 – which it was not. The February 2019 Draft AVRCIS states, the "Antelope Valley RCIS development process began in March 2016." (February 2019 Draft AVRCIS at § 1.4.2.) The February 2019 Draft AVRCIS goes on to claim that "[t]he process was initiated by the Desert and Mountains Conservation Authority (DMCA) in collaboration with the California Energy Commission (CEC)." (*Ibid.*) This statement is not accurate.

The DMCA governing board did not meet at all in 2015 and only met twice in 2016. The only two meetings of the DMCA governing board occurred after March of 2016, on June 15, 2016 and on September 9, 2016. (See http://dmca.ca.gov/agenda_archive.asp.) Furthermore, neither of the meetings held in 2016 by the DMCA governing board created a "DMCA Steering Committee" or took any action to authorize or "initiate" preparation of the AVRCIS.⁶

Comparing (1) the action taken at the DMCA's September 13, 2017 meeting, the quoted statements of DMCA staff at this meeting describing the secretive nature of the AVRCIS process to date, and the omission of DMCA taking *any* action whatsoever until September 13, 2017 to become the "sponsoring" public agency for the AVRCIS with (2) the statements made in the February 2019 Draft AVRCIS, which are patently inaccurate, is itself sufficient basis to reject any further effort to process the AVRCIS.

⁶ The June 15, 2016 DMCA governing board meeting included several agenda items pertaining to a "regional conservation framework" for the Antelope Valley, and consideration of a resolution accepting grant funding for involvement in the "regional conservation framework" See http://smmc.ca.gov/Agendas_DMCA/agenda_527.pdf (agenda); http://smmc.ca.gov/Agendas_DMCA/agenda_527.pdf (agenda); http://smmc.ca.gov/Agendas_DMCA/minute_527.pdf (minutes).

As noted above, only a public agency has statutory authority to "propose", "develop", "create" or "submit" an RCIS to the Department for consideration. Cal. Fish & Game Code §§ 1852(a), 1854(c). The statute does not contemplate, let alone authorize the preparation of an RCIS by private parties who, at some later date and time, then "forum shop" an RCIS to a public agency that later enters the process to serve as the nominal public agency sponsor. Such a charade not only contradicts the Fish & Game Code (compare, § 1854(c) subdiv. (3)(A) with (D) [describing circumstances for holding a meeting where a "public agency proposing a strategy" has initiated an RCIS either before or following January 1, 2017]), but such shenanigans run afoul of, if not are a blatant affront to, basic

May 21, 2019 Page 7 of 7

Second, unless a public agency initiated a RCIS before January 1, 2017, the public agency must first publish a notice of intent to create an RCIS and file such notice with the Office of Planning and Research and the county clerk of counties where the RCIS is found. (Cal. Fish & Game Code § 1854(c)(1); see also Govt. Code § 6040 (specifying method of publication applicable to all public agency publication obligations).) DMCA, as the sole public agency that has initiated this activity to create the AVRCIS (which it did not do until September 13, 2017) has not complied with this requirement. Nor, as summarized above, does Tejon Ranch believe the statute authorizing creation of RCIS permit private third parties to prepare these studies on their own for later submittal to DFW.

Specifically, in this regard, Tejon Ranch made a public records request seeking proof of publication and a copy of this required notice. Tejon Rach sought: "The notice of intention to create the AVRCIS published by DMCA (as provided and required by Fish & Game Code § 1854(c)(1))... Proof of publication for the notice of intention referenced in Item 2 above in an adjudicated newspaper of general circulation. See Gov. Code § 6041.... Proof of filing of the notice referenced in Item 2 above with the Governor's Office of Planning and Research and the County Clerk of Los Angeles County (as provided and required by Fish & Game Code § 1854(c)(1))." No responsive documents were provided by DMCA to Tejon Ranch. Thus, the requirements of Fish & Game Code § 1854(c)(1) were not complied with.

For these and other reasons DFW lacks statutory authority to act on the AVRCIS. As also discussed, at a minimum, Tejon Ranch lands must be removed from all purported scientific modeling and/or mitigation prioritization descriptions or visualizations contained in the AVRCIS. Further, the study itself is flawed as a result of the participation of those with self-serving interest in its contents, including those who participated in the process to gain litigation advantage over land-owners.

Very Truly Yours.

Michael R.W. Houston

Senior Vice President, General Counsel & Secretary

cc: Mr. Charlton H. Bonham (via electronic mail)

Desert & Mountain Conservation Authority (via electronic mail)

Santa Monica Mountains Conservancy (via electronic mail)

Mr. Graham Chisolm (via electronic mail)

Resource Groups (via electronic mail)

Attachments:

1. May 1, 2008, Letter from California environmental agencies in support of Ranchwide Agreement

- 2. September 18, 2019, Email exchange between California Native Plant Society members and state agency representatives
- 3. May 15, 2019, Email from Ms. Watt
- 4. May 7, 2019, Letter from Los Angeles County to DMCA (with additional attachments)
- 5, September 5, 2017, Letter from Tejon Ranch to the DMCA and the AVRCIS Steering Committee
- 6. August 15, 2017, Email from AVRCIS representative to Tejon Ranch
- 7. September 18, 2017, Email from Mr. Chisolm to Tejon Ranch
- 8. Examples of depictions in February 2019 Draft AVRICS

principles of governmental transparency, open record keeping, conflicts of interest and due process that apply to public agency operations.

Attachment 1

May 1, 2008, Letter from California environmental agencies in support of Ranchwide Agreement

(omitted)

Attachment 2

September 18, 2019, Email exchange between California Native Plant Society members and state agency representatives

From: Nick Jensen [njensen@cnps.org]

Sent: 9/19/2018 8:48:55 AM

To: Rabinowitsh, Nicholas@ARB [/o=ExchangeLabs/ou=Exchange Administrative Group

(FYDIBOHF23SPDLT)/cn=Recipients/cn=6e6383bd86f84a93a340406200df1e76-Nicholas Ra]

CC:

Alfredo Arredondo [alfredo@priorityca.com]; Greg Suba [gsuba@cnps.org]

Subject: Re: Request for Meeting Re: CEQA Mitigation and Offsets

CAUTION: This email originated from outside of the organization. Do not click links or open attachments unless you recognize the sender and know the content is safe.

11 am on Friday works for me. We can use one of the CNPS conference call lines if needed.

Thanks, Nick

On Wed, Sep 19, 2018 at 8:44 AM, Rabinowitsh, Nicholas@ARB < Nicholas.Rabinowitsh@arb.ca.gov > wrote:

Alfredo: that would be great, thanks!

Nick Rabinowitsh

Senior Attorney

California Air Resources Board, Legal Office

Tel: (916) 322-3762

From: Alfredo Arredondo <alfredo@priorityca.com>
Sent: Wednesday, September 19, 2018 7:43 AM

To: Rabinowitsh, Nicholas@ARB < Nicholas.Rabinowitsh@arb.ca.gov > Cc: Greg Suba < gsuba@cnps.org >; Nick Jensen < njensen@cnps.org >

Subject: Re: Request for Meeting Re: CEQA Mitigation and Offsets

CAUTION: This email originated from outside of the organization. Do not click links or open attachments unless you recognize the sender and know the content is safe.

Let's make it 11am. Nick R., let me know if you would like me to use my conference line for this and I will send a calendar invite with the call information.

Thanks.

/Alfredo Arredondo

Priority Strategies

1225 8th St., Suite 375

Sacramento, CA 95814

o: 916-538-2452

c: 805-598-9350

e: alfredo@priorityca.com

On Tue, Sep 18, 2018 at 5:25 PM, Rabinowitsh, Nicholas@ARB < Nicholas.Rabinowitsh@arb.ca.gov > wrote: All - yes, 10-1 range works for me. Let me know what specific time works best for you all. Thanks!

Nick Rabinowitsh

Senior Attorney

California Air Resources Board, Legal Office

Tel: (916) 322-3762

From: Greg Suba <gsuba@cnps.org>

Sent: Tuesday, September 18, 2018 4:07 PM

To: Nick Jensen < njensen@cnps.org>

Cc: Alfredo Arredondo <a li>
alfredo@priorityca.com
Rabinowitsh, Nicholas@ARB < Nicholas.Rabinowitsh@arb.ca.gov

Subject: Re: Request for Meeting Re: CEQA Mitigation and Offsets

CAUTION: This email originated from outside of the organization. Do not click links or open attachments unless you recognize the sender and know the content is safe.

I'm available Friday from 10am-1pm, then otherwise in transit to/from Bay Area with spotty phone service (Amtrak).

If 10-1 works, then I'll join. If a time outside that is necessary, I'm happy to catch up with Nick (J) and Alfredo afterwards.

Greg

On Tue, Sep 18, 2018 at 4:04 PM, Nick Jensen <njensen@cnps.org> wrote:

My schedule on Friday afternoon is pretty open. Greg-how about you?

Thanks, Nick

On Tue, Sep 18, 2018 at 3:49 PM, Alfredo Arredondo alfredo@priorityca.com wrote: Hello Nick,

Friday afternoon would work on my end. I am copying Greg and Nick with CNPS as well to see what their availability is. Thanks for your time.

/Alfredo Arredondo

Priority Strategies

1225 8th St., Suite 375 Sacramento, CA 95814

o: 916-538-2452

c: 805-598-9350

e: alfredo@priorityca.com

On Tue, Sep 18, 2018 at 2:40 PM, Rabinowitsh, Nicholas@ARB < Nicholas.Rabinowitsh@arb.ca.gov > wrote:

Alfredo: Rajinder forwarded your email to me. I'd be happy to talk - would you be able to do a call on Friday? Perhaps in the afternoon? If so, what times work for you?

Thanks,

Nick Rabinowitsh
Senior Attorney

California Air Resources Board, Legal Office

Tel: (916) 322-3762

From: Alfredo Arredondo alfredo@priorityca.com>
Sent: Tuesday, September 18, 2018 1:22:47 PM

To: Sahota, Rajinder@ARB Cc: Greg Suba; Nick Jensen

Subject: Request for Meeting Re: CEQA Mitigation and Offsets

CAUTION: This email originated from outside of the organization. Do not click links or open attachments unless you recognize the sender and know the content is safe.

Hello Rajinder,

I am reaching out on behalf of my client, the CA Native Plant Society, to see if we can find a time this week to discuss a proposed development in Southern California, the Centennial Project, and their use of offsets from the Cap and Trade regulation in order to comply with CEQA requirements. Attached is the FEIR Supplement related to GHG emissions compliance for the project (link to additional documents for project available here) which is raising lots of eyebrows for us. In particular, on the third page they say the following:

"Approximately 96 percent (150,808 MTCO2e/yr) of the Updated GHG Calculations emissions are covered by, and subject to, the purchase of emission allowances under the new, expanded state Cap and Trade program approved

CARB CPRA 031-020@

by the Legislature after the DEIR was issued, and signed into law in 2017 (Assembly Bill 398 [AB 398]). The Cap and Trade program was designed to comprehensively regulate fossil fuels (from "wells to wheels" – from production, through refining, through ultimate consumption) and is expected to raise gasoline prices within a range of approximately 15 to 63 cents per gallon by 2021, and from 24 to 73 cents per gallon by 2031, according to the non-partisan California Legislative Analyst Office.1 Compliance with the Cap and Trade program was upheld as a lawful CEQA mitigation measure to reduce GHG emissions to a less-than-significant-level for fossil fuels used by a refinery project for both direct refinery operations as well as indirect electricity consumption-related GHG emissions in a recent CEQA appellate court case, Association of Irritated Residents v. Kern County Board of Supervisors, et al. (Alon USA Energy, Inc., et al., Real Parties in Interest) (2017) 17 Cal.App.5th 708. The California Supreme Court declined to reverse, or de-publish, this case. The California Air Resources Board (CARB) has also determined that existing California law provides sufficient authority to extend the Cap and Trade program as required to meet state GHG reduction objectives.2 See Table 3. "

This raises a lot of questions for us that we hope to get your insight on including:

- Is this type of compliance pathway for non-capped or non-covered entities like a housing developer truly the intent of the cap-and-trade mechanism?
- Are there other examples of a developer in the state using offsets in this way?
- Does the Irritated Residents v. Kern case apply only to capped or covered entities or is the interpretation that this applies to any entity, regulated or not, correct?

I know that this is a lot of information, but I figure that having a conversation with you about this will help clear things up for us. Please let me know if there are some times that work for you this week. Greg Suba, copied on the message, is based in Sacramento, but Nick Jensen, is based in Southern California and could join by phone if possible.

Thanks for your time, and I look forward to reconnecting soon.

/Alfredo Arredondo

Priority Strategies

1225 8th St., Suite 375 Sacramento, CA 95814

o: 916-538-2452

c: 805-598-9350

e: alfredo@priorityca.com

Nick Jensen, PhD
Southern California Conservation Analyst
California Native Plant Society
1500 North College Ave

Claremont, CA 91711

njensen@cnps.org

(530) 368-7839

--

/Alfredo Arredondo
Priority Strategies

1225 8th St., Suite 375

Sacramento, CA 95814

o: 916-538-2452

c: 805-598-9350

e: alfredo@priorityca.com

--

Nick Jensen, PhD
Southern California Conservation Analyst
California Native Plant Society
1500 North College Ave
Claremont, CA 91711
njensen@cnps.org
(530) 368-7839

May 15, 2019, Email from Ms. Watt

From:

To: Subject: FW: Antelope Valley RCIS Matter Monday, May 20, 2019 12:24:15 PM

Date:

From: Terry Watt <terryjwatt@>

Date: May 15, 2019 at 1:16:03 AM GMT+2

To: "'Gary Hunt'" <ghunt@>

Cc: "'Dan Silver'" <dsilverla@>, "'Reynolds, Joel'" <jreynolds@>, <terryjwatt@>

Subject: Antelope Valley RCIS Matter

Gary,

This email is to inform you that I withdrew from any and all involvement in the Antelope Valley RCIS well over a year ago when the Ranch brought its concerns to the attention of the Tejon Ranch Conservancy Board.

Terry Watt

TerryJWatt@

Please update your contacts

May 7, 2019, Letter from Los Angeles County to DMCA (with additional attachments)

September 5, 2017, Letter from Tejon Ranch to the DMCA and the AVRCIS Steering Committee

August 15, 2017, Email from AVRCIS representative to Tejon Ranch

September 18, 2017, Email from Mr. Chisolm to Tejon Ranch

Examples of depictions in February 2019 Draft AVRICS

Audio recording of September 13, 2017

DMCA Governing Board Meeting (thumb-drive)

(only included in hard copy transmittals)



May 21, 2019

Via Electronic Mail (ronald.unger@wildlife.ca.gov)

California Department of Fish and Wildlife
Attn.: Ron Unger, Environmental Program Mgr.
Habitat Conservation Planning Branch
Landscape Conservation Planning Program
1416 9th Street, 12th Floor
Sacramento, CA 95814

Re: Antelope Valley Regional Conservation Investment Strategy ("AVRCIS")

Dear Mr. Unger,

Tejon Ranch Company, on behalf of itself and its subsidiary/affiliated entities Tejon Ranchcorp and Centennial Founders, LLC (collectively, the "Tejon Ranch"), sends this letter to insist that the California Department of Fish & Wildlife ("DWF") take no further action on the AVRCIS until such time as those involved in its preparation unequivocally and entirely remove lands owned by Tejon Ranch not just from the AVRCIS study area (as has already been done in the most recent draft of the AVRCIS), but also from all purported scientific modeling and/or mitigation prioritization descriptions or visualizations contained in the AVRCIS.

As will be explained below, removing Tejon Ranch's lands from the study area, while retaining mapping and descriptions in the AVRCIS that continue to overlay purported scientific modeling and/or mitigation prioritization descriptions or visualizations on Tejon Ranch lands (as well as surrounding areas) confounds not just the purpose of the RCIS statute, but also effects demonstrable harm and damage to Tejon Ranch, other property owners, and public agencies that are outside of the study area. Retaining Tejon Ranch lands in such visualizations and descriptions also is contrary to the written commitments that the AVRCIS preparers have given us, and on which we have relied, as we continue to pursue our entitlements and development of the Centennial project in Los Angeles County. DFW should not countenance such conduct.

Sending this correspondence is not taken lightly by Tejon Ranch. Indeed, we have undertaken significant effort with those preparing the AVRCIS to avoid sending this correspondence. We very much value and appreciate the longstanding relationship that Tejon Ranch shares with the DFW. This correspondence is sent in that spirit of partnership because, unfortunately, Tejon Ranch feels that its concerns as a stakeholder in the AVRCIS process have not been heard by those preparing the document that is being presented to DFW for consideration.

1. The AVRCIS is Unnecessary on Tejon Ranch Lands and Contradicts Contractual Requirements

It bears noting that when Tejon Ranch voluntarily agreed to conserve 90% of its 270,000 acre landholdings pursuant to the Tejon Ranch Conservation and Land Use Agreement (the "Ranchwide

P.O. Box 1000 | 4436 Lebec Road Tejon Ranch, CA 93243 661 248 3000 O | 661 248 3100 F Agreement"), it did so with the support of DFW. At the time, DFW joined other state agencies to acknowledge and support Tejon Ranch's actions. (See Attachment 1.) The Ranchwide Agreement itself involved countless hours of on-site biological study, analysis and consensus between Tejon Ranch and five well-respected environmental organizations. The result of this extensive study was the development of a conservation plan that protected areas of Tejon Ranch with some of the highest conservation priorities, while identifying the remaining 10% as areas where development would be more appropriate.

The Ranchwide Agreement obligates Tejon Ranch to preserve and conserve approximately 240,000 acres of its property through the phased dedication of conservation easements to the independent Tejon Ranch Conservancy; to date over 100,000 acres have been put under conservation easements in furtherance of the Ranchwide Agreement. Locating these easements was the subject to significant analysis and negotiation between Tejon Ranch and the resource groups during preparation of the Ranchwide Agreement. Additionally, and specific to Tejon Ranch's request for exclusion from *both* the AVRCIS study area and from any mapping of mitigation priorities undertaken by the AVRCIS, the Ranchwide Agreement states that the "commercial operation of a mitigation bank, or the sale or other transfer of mitigation 'credits'" within conservation easements is prohibited. (*See* Ranchwide Agreement, Exh. M, § 2(a)(11).)

As a result of the Ranchwide Agreement, there is no land on Tejon Ranch to achieve the AVRCIS's primary purpose – nor does it therefore make sense to include purported scientific modeling and/or mitigation prioritization descriptions or visualizations that extend beyond the AVRCIS boundary. Simply put, the Ranchwide Agreement (i) already establishes a binding and comprehensive framework on Tejon Ranch for mitigating impacts of development, (ii) creates the funding mechanism by which such preservation will be maintained in perpetuity and (iii) does not authorize conservation on Tejon Ranch lands as described in the proposed draft AVRCIS.

For this reason alone, Tejon Ranch's land must be *entirely* excluded from both the AVRCIS study area (as has already occurred) *and* from purported scientific modeling and/or mitigation prioritization descriptions or visualizations from the AVRCIS.

2. The AVRCIS Process is Plagued by Conflicts of Interest, Precluding its Consideration by DFW

The AVRCIS has been prepared by a number of non-governmental organizations and a nominal governmental agency known as the Desert & Mountain Conservation Authority ("DMCA"). It bears noting that several of the organizations involved in preparing the AVRCIS, such as the Center for Biological Diversity and the California Native Plant Society, are presently litigating or will soon be litigating against Tejon Ranch. These (and other) conflicts of interest permeate the AVRCIS process and caution against DFW considering further the AVRCIS.

As referenced in the prior paragraph, the Center for Biological Diversity and California Native Plant Society have both played an active role in development of the AVRCIS, as reflected in Appendix C of the most recent draft AVRCIS (the "February 2019 Draft AVRCIS"). Appendix C of the February 2019 Draft AVRCIS indicates that, as members of the AVRCIS Advisory Committee, these organizations were heavily involved in preparing the draft versions of the AVRCIS by providing information on "ecological resources" and reviewing and commenting on interim AVRCIS work product. This Advisory Committee

¹ See https://www.sec.gov/Archives/edgar/data/96869/000119312508138009/dex1028.htm. Signatories to the Ranchwide Agreement include the Tejon Ranch Conservancy, along with the Natural Resources Defense Council, the National Audubon Society, the Sierra Club, the Endangered Habitats League and the Planning and Conservation League (collectively, "resource groups").

met at least four times, as noted in Appendix C. In addition, the representative of the California Native Plant Society also served on the AVRCIS Technical Subcommittee. As reflected in Appendix C, the Technical Subcommittee met seven times and appears to have been heavily involved in decisions on how resources were characterized and prioritized in the AVRCIS. This record indicates that these organizations were able to influence the preparation of the AVRCIS in its earlier as well as current iterations, which documentation was eventually used and acted on in a governmental capacity by DMCA.

Unsurprisingly, the Center for Biological Diversity turned its participation in the AVRCIS process to its advantage by submitting to Los Angeles County a June 2017 "administrative draft" AVRCIS as part of a comment letter that was critical of Tejon Ranch's Centennial Specific Plan.² Effectively, the Center for Biological Diversity weaponized an administrative draft document *that it participated in creating* for its self-serving purpose of opposing a development project within the draft document's initial study area – a study area that now nominally does not include Tejon Ranch. It should not be surprising, then, *having used a draft document it helped create*, that the Center for Biological Diversity has mentioned multiple times since the Los Angeles County Board of Supervisor's December 11, 2018 approval that it intends to file suit over approval of the Centennial project. The Center for Biological Diversity is also presently a named plaintiff in two other suits against Tejon Ranch projects.

Separately, the California Native Plant Society has also been vocally critical of the Centennial project and has submitted written comments to Los Angeles, indicating its intention to file suit on approval of the Centennial project. The individual representative of the California Native Plant Society who has participated in the AVRCIS process and is listed in Appendix C of the most recent draft AVRCIS, Greg Suba, has sought to influence other state agencies to oppose Centennial. See Attachment 2.

Separately, each of the resource groups (who are signatories to the Ranchwide Agreement) participated in preparing the draft AVRCIS. Members of these resource groups served either on the AVRCIS Steering Committee or the AVRCIS Advisory Committee at some point during the process. Subsequently, many of these resource groups resigned from these committees when confronted with the evident conflict of interest in (i) serving in a governmental or quasi-governmental capacity to approve the AVRCIS, on one hand, and (ii) the potential that their service in preparing the AVRCIS constituted a breach of their fiduciary and contractual obligations under the Ranchwide Agreement, on the other hand.

One example of an obvious conflict was the participation and leadership of Ms. Terry Watt in the development of the AVRCIS. While there is only one reference to Ms. Watt in the most recent draft of the AVRCIS, her leadership in the AVRCIS is extensively documented in the June 2017 administrative draft AVRCIS (including multiple references in Section 6 of that document). During the timeframe Ms. Watt was providing consulting services to DMCA and those preparing the AVRCIS, she concurrently served a member of the Board of Directors of the Tejon Ranch Conservancy *and*, *further*, shortly before such activity regarding the AVRCIS she had received reimbursement for professional services from Tejon Ranch for her work with the Tejon Ranch Conservancy. Only after Tejon Ranch objected to these obvious conflicts of interest does it appear Ms. Watt recused herself (belatedly and without legal effect to

² The County of Los Angeles responded to these comments, and specifically addressed and contradicted the analysis of the mitigation and prioritization concepts contained in the June administrative draft AVRCIS. This contradiction is even more forceful in light of the fact there is no pending draft AVRCIS, let alone a complete and approved study. Further, Los Angeles County has similarly objected multiple times to inclusion of "economic opportunity areas" within the approved Antelope Valley Area Plan (AVAP), adopted by the Los Angeles County Board of Supervisors. The AVAP was challenged by the Center for Biological Diversity, but Los Angeles prevailed entirely, resulting in an appellate court decision upholding the AVAP and its environmental analysis. Most recently, Los Angeles County submitted a letter to DMCA reiterating its objections, which is included with this letter as Attachment 4.

the prejudice already created and which permeates the AVRCIS process to this date, we might add). Recent correspondence from Ms. Watt is an admission of this conflict. See Attachment 3.

These blatant conflicts of interest do not appear to have been disclosed to the DMCA, DFW or others. Governmental decisions, such as DMCA's decision to act as the "public agency" submitting the AVRCIS or its decision to approve a draft AVRCIS, or such as DFW's decision to approve an RCIS should not involve the participation of such heavily self-interested individuals or groups. Allowing a study to proceed that was tainted at its formative stage, and continuing through the majority of the work being conducted, by these conflicts poses grave public ethics concerns; these concerns cannot be resolved at this late stage by the recusal of those conflicted individuals and groups.

3. The AVRCIS Must be Revised to Reflect the Commitments Made to Tejon Ranch

On May 8, 2019, Tejon Ranch learned that the DMCA submitted the February 2019 Draft AVRCIS to the DFW. At that time, Tejon Ranch also learned that the Santa Monica Mountains Conservancy (which itself negatively commented on the Centennial project that was approved by the Los Angeles County Board of Supervisors) acted to become the "state sponsor" of the AVRCIS (pursuant to Fish & Game Code § 1850(a)).

Until it received the agenda for the May 8th DMCA meeting, Tejon Ranch was unaware of any ongoing activity pertaining to the AVRCIS. In fact, we had been told that the AVRCIS process was on an indefinite hold. So, we were grateful that DFW provided a copy of the February 2019 Draft AVRCIS to us. Upon review of this draft, it became clear that commitments made by those preparing the AVRCIS to *entirely* remove Tejon Ranch from the AVRCIS had not been honored.

In August and September of 2017, Tejon Ranch communicated its demand to be removed from not just the AVRCIS study area but also from the purported scientific modeling and mitigation priority analysis. As stated in our September 5, 2017 letter to the DMCA and the AVRCIS Steering Committee:

Tejon Ranch understands the AVRCIS will now (and in any future version prepared by DMCA) exclude any reference or depiction of Tejon Ranch lands as being within the AVRCIS study area, and will exclude any discussion of Tejon Ranch lands from substantive analysis. It is our further understanding that any modeling used in the AVRCIS is being revised to account for exclusion of Tejon Ranch lands and such revised modeling will not include discussion, depiction, analysis or reference to Tejon Ranch lands. (See Attachment 5.)

The aforementioned statement confirming our understanding was based on *written representations* from DMCA representatives on August 15, 2017 stating that, following "consulting with the AV RCIS steering committee, ICF will be removing Tejon Ranch from the AV RCIS study area" (See Attachment 6.) Thereafter, on September 18, 2017, Graham Chisolm, a primary author and consultant of DMCA for the AVRCIS, *confirmed in writing* Tejon Ranch's understanding:

[T]he steering committee was comfortable with the recommendation to remove Tejon Ranch from the draft Antelope Valley Regional Conservation Investment Strategy (AVRCIS). ICF International is modifying the draft AVRCIS in order to implement the recommendation, including removing references to the Tejon Ranch from the draft AVRCIS' narrative analysis and maps. (See Attachment 7 (emph. supp.).)

Thus, Tejon Ranch not only understood, but detrimentally relied on, the written commitments of DMCA and AVRCIS proponents that the next version of the AVRCIS would not include Tejon Ranchlands in the AVRCIS study area *and* would not include any mapping overlay on Tejon Ranch lands.

To our surprise the February 2019 Draft AVRCIS demonstrates that DMCA and those preparing the AVRCIS did not honor their written commitments.³ Tejon Ranch strongly urges DFW, DMCA and those preparing the AVRCIS to consider taking immediate steps to remove all mapping, depiction, visualization and other analysis or narrative from Tejon Ranch lands. In this case, Tejon Ranch has and is undertaking significant activity and incurring costs in relation to the planning and development of the Centennial project in reliance of the prior commitment that Tejon Ranch is being *entirely* removed from the AVRCIS. Not abiding by DMCA's commitment creates significant risk to DFW, DMCA and those preparing the AVRCIS. (*See HPT IHG-2 Properties Trust v. City of Anaheim* (2015) 243 Cal.App.4th 188.)

4. Other Infirmities Plague the AVRCIS Process, Rendering it Unlawful

The process to prepare and submit *any version* of the AVRCIS has been tainted by violations of state law. Without fully cataloguing these violations, which we reserve our right to do at a later date, there are several concerns that call into question the AVRICS process to date and which preclude DFW from taking any action on the current AVRCIS.

First, *only* a public agency has statutory authority to "propose", "develop", "create" or "submit" an RCIS for DFW's consideration. (Cal. Fish & Game Code §§ 1852(a), 1854(c).) The statute does not contemplate or authorize the preparation of an RCIS by private parties. Nor does the statute contemplate or authorize private party preparation of an RCIS to avoid compliance with applicable law, such as governmental transparency statutes found in the Brown Act, the Public Records Act or the Political Reform Act.⁴ (*Compare*, Cal. Fish & Game Code § 1854(c) subdiv. (3)(A) with (D) (speaking to circumstances for holding a meeting where a "public agency proposing a strategy" has initiated an RCIS either before or following January 1, 2017).) For similar reasons, the statute does not permit private preparation of an RCIS, which is later "adopted" by a public agency in an effort to skirt applicable laws.

Notwithstanding the clear statutory requirement that an RCIS be developed, created and submitted by a public agency, the AVRCIS process did not involve the required public agency sponsorship until September 13, 2017 – at which time DMCA's governing body acted, *for the first time*, to interject itself as the sponsor of the AVRCIS.⁵

The agenda for the September 13, 2017 regularly scheduled meeting of the DMCA included an item to officially (and for the first time) authorize DMCA to be the "sponsor" for the AVRCIS and to authorize submittal of "an AVRCIS" to the Department. As part of a staff report and discussion on this agenda item, staff for DMCA stated that (a) the AVRCIS process to that date had been purely private in nature and (b) it was the intention of those actually preparing the AVRCIS to avoid public scrutiny of their work

³ Numerous maps in the February 2019 Draft AVRCIS continue to include purported scientific modeling and mitigation prioritization overlaid on Tejon Ranch lands. As examples, attached hereto at <u>Attachment 8</u> are several maps from the February 2019 Draft AVRCIS. These maps, all other maps, and any other narrative or analysis must be revised to remove any such overlay from Tejon Ranch lands.

⁴ Based on analysis to date by Tejon Ranch, including review of records provided by DMCA, we believe that the AVRCIS process has encountered violations of all three of these statutes. As examples, this letter identifies conflicts of interest in those who have participated in preparing the AVRCIS. For the time being we reserve our rights with respect to these issues. It does bear noting, however, that each of these statutes includes private attorney general provisions and the ability to seek advice from (or bring complaints to) other independent state agencies.
⁵ Prior to this September 13, 2017 meeting, the DMCA governing board only received two briefings on the "regional conservation framework" (the precursor to the RCIS process, which precursor had no basis in statute) and acted to receive a grant to assist with the RCF. At no time did the DMCA governing board, prior to September 13, 2017, take any action that could remotely be viewed as authorizing sponsorship, creation or preparation of the AVRCIS.

product until it was submitted to the Department. A full transcript of the September 13, 2017 meeting has been prepared by Tejon Ranch from audio files provided by DMCA. This transcript can be provided to DFW later, if needed. However, those statements made at the September 13, 2017 meeting that are germane to demonstrating the *intentional* desire to maintain secrecy are as follow:

Mr. Edelman: "But right now, it's a private document that's moving forward through this planning team hired by Bechtel and the Windward Foundation." (Minute 21:58)

Mr. Edelman: "Since you haven't seen the final draft of it, and that the people who are preparing it don't want that final draft to go public until it goes to the Department of Fish and Wildlife, that you could make it so that the chair could get final approval of it, potentially to... Before it gets submitted to Fish and Wildlife." "But that the planning team really thought it would be better, and move the process along farther, if it could go to that stage without being widely distributed public wide." (Minute 34:40.)

Against this factual background, it is also important to note that the February 2019 Draft AVRCIS inaccurately represents to DFW that the AVRCIS process was initiated by DMCA in 2016 – which it was not. The February 2019 Draft AVRCIS states, the "Antelope Valley RCIS development process began in March 2016." (February 2019 Draft AVRCIS at § 1.4.2.) The February 2019 Draft AVRCIS goes on to claim that "[t]he process was initiated by the Desert and Mountains Conservation Authority (DMCA) in collaboration with the California Energy Commission (CEC)." (*Ibid.*) This statement is not accurate.

The DMCA governing board did not meet at all in 2015 and only met twice in 2016. The only two meetings of the DMCA governing board occurred *after* March of 2016, on June 15, 2016 and on September 9, 2016. (*See http://dmca.ca.gov/agenda_archive.asp.*) Furthermore, neither of the meetings held in 2016 by the DMCA governing board created a "DMCA Steering Committee" or took any action to authorize or "initiate" preparation of the AVRCIS.⁶

Comparing (1) the action taken at the DMCA's September 13, 2017 meeting, the quoted statements of DMCA staff at this meeting describing the secretive nature of the AVRCIS process to date, and the omission of DMCA taking *any* action whatsoever until September 13, 2017 to become the "sponsoring" public agency for the AVRCIS with (2) the statements made in the February 2019 Draft AVRCIS, which are patently inaccurate, is itself sufficient basis to reject any further effort to process the AVRCIS.⁷

⁶ The June 15, 2016 DMCA governing board meeting included several agenda items pertaining to a "regional conservation framework" for the Antelope Valley, and consideration of a resolution accepting grant funding for involvement in the "regional conservation framework" *See* http://smmc.ca.gov/Agendas_DMCA/agenda_527.pdf (agenda); http://smmc.ca.gov/Agendas_DMCA/agenda_527.pdf (minutes). The September 9, 2016 DMCA governing board meeting included consideration of a resolution supporting AB 2087, which legislation created the regional conservation investment strategy process. *See* http://smmc.ca.gov/Agendas_DMCA/agendas_DMCA/agendas_DMCA/agendas_DMCA/agendas_DMCA/agendas_DMCA/agendas_DMCA/agendas_DMCA/agendas_DMCA/agendas_DMCA/agendas_DMCA/agendas_DMCA/agendas_DMCA/agendas_DMCA/agendas_DMCA/agendas_DMCA/agendas_DMCA/agendas_DMCA/agendas_DMCA/agendas_DMCA/agendas_DMCA/agendas_DMCA/agendas_DMCA/agendas_DMCA/agendas_DMCA/agendas_DMCA/agendas_DMCA/agendas_DMCA/agendas_DMCA/agendas_DMCA/agendas_DMCA/agendas_DMCA/agendas_DMCA/agendas_DMCA/agendas_DMCA/agendas_DMCA/agendas_DMCA/agendas_DMCA/agendas_DMCA/agendas_DMCA/agendas_DMCA/agendas_DMCA/agendas_DMCA/agendas_DMCA/agendas_DMCA/agendas_DMCA/agendas_DMCA/agendas_DMCA/agendas_DMCA/agendas_DMCA/agendas_DMCA/agendas_DMCA/agendas_DMCA/agendas_DMCA/agendas_DMCA/agendas_DMCA/agendas_DMCA/agendas_DMCA/agendas_DMCA/agendas_DMCA/agendas_DMCA/agendas_DMCA/agendas_DMCA/agendas_DMCA/agendas_DMCA/agendas_DMCA/agendas_DMCA/agendas_DMCA/agendas_DMCA/agendas_DMCA/agendas_DMCA/agendas_DMCA/agendas_DMCA/agendas_DMCA/agendas_DMCA/agendas_DMCA/agendas_DMCA/agendas_DMCA/agendas_DMCA/agendas_DMCA/agendas_DMCA/agendas_DMCA/agendas_DMCA/agendas_DMCA/agendas_DMCA/agendas_DMCA/agendas_DMCA/agendas_DMCA/agendas_DMCA/agendas_DMCA/agendas_DMCA/agendas_DMCA/agendas_DMCA/agendas_DMCA/agendas_DMCA/agendas_DMCA/agendas_DMC

As noted above, only a public agency has statutory authority to "propose", "develop", "create" or "submit" an RCIS to the Department for consideration. Cal. Fish & Game Code §§ 1852(a), 1854(c). The statute does not contemplate, let alone authorize the preparation of an RCIS by private parties who, at some later date and time, then "forum shop" an RCIS to a public agency that later enters the process to serve as the nominal public agency sponsor. Such a charade not only contradicts the Fish & Game Code (compare, § 1854(c) subdiv. (3)(A) with (D) [describing circumstances for holding a meeting where a "public agency proposing a strategy" has initiated an RCIS either before or following January 1, 2017]), but such shenanigans run afoul of, if not are a blatant affront to, basic

Second, unless a public agency initiated a RCIS before January 1, 2017, the public agency must first publish a notice of intent to create an RCIS and file such notice with the Office of Planning and Research and the county clerk of counties where the RCIS is found. (Cal. Fish & Game Code § 1854(c)(1); see also Govt. Code § 6040 (specifying method of publication applicable to all public agency publication obligations).) DMCA, as the sole public agency that has initiated this activity to create the AVRCIS (which it did not do until September 13, 2017) has not complied with this requirement. Nor, as summarized above, does Tejon Ranch believe the statute authorizing creation of RCIS permit private third parties to prepare these studies on their own for later submittal to DFW.

Specifically, in this regard, Tejon Ranch made a public records request seeking proof of publication and a copy of this required notice. Tejon Rach sought: "The notice of intention to create the AVRCIS published by DMCA (as provided and required by Fish & Game Code § 1854(c)(1)).... Proof of publication for the notice of intention referenced in Item 2 above in an adjudicated newspaper of general circulation. See Gov. Code § 6041..... Proof of filing of the notice referenced in Item 2 above with the Governor's Office of Planning and Research and the County Clerk of Los Angeles County (as provided and required by Fish & Game Code § 1854(c)(1))." No responsive documents were provided by DMCA to Tejon Ranch. Thus, the requirements of Fish & Game Code § 1854(c)(1) were not complied with.

For these and other reasons DFW lacks statutory authority to act on the AVRCIS. As also discussed, at a minimum, Tejon Ranch lands must be removed from all purported scientific modeling and/or mitigation prioritization descriptions or visualizations contained in the AVRCIS. Further, the study itself is flawed as a result of the participation of those with self-serving interest in its contents, including those who participated in the process to gain litigation advantage over land-owners.

Very Truly Yours,

Michael R.W. Houston

Senior Vice President, General Counsel & Secretary

cc: Mr. Charlton H. Bonham (via electronic mail)

Desert & Mountain Conservation Authority (via electronic mail)

Santa Monica Mountains Conservancy (via electronic mail)

Mr. Graham Chisolm (via electronic mail)

Resource Groups (via electronic mail)

Attachments:

1. May 1, 2008, Letter from California environmental agencies in support of Ranchwide Agreement

- 2. September 18, 2019, Email exchange between California Native Plant Society members and state agency representatives
- 3. May 15, 2019, Email from Ms. Watt
- 4. May 7, 2019, Letter from Los Angeles County to DMCA (with additional attachments)
- 5. September 5, 2017, Letter from Tejon Ranch to the DMCA and the AVRCIS Steering Committee
- 6. August 15, 2017, Email from AVRCIS representative to Tejon Ranch
- 7. September 18, 2017, Email from Mr. Chisolm to Tejon Ranch
- 8. Examples of depictions in February 2019 Draft AVRICS

principles of governmental transparency, open record keeping, conflicts of interest and due process that apply to public agency operations.

May 1, 2008, Letter from California environmental agencies in support of Ranchwide Agreement

EXHIBIT R

Resource Agency Letter re Mitigation



California Environmental Protection Agency



May 1, 2008

Mr. Robert A. Stine President & CEO Tejon Ranch Company 4436 Lebec Road Lebec, CA 93243

Dear Mr. Stine:

As you know, representatives of the Tejon Ranch Company (TRC) have had a number of meetings with California Resources Agency staff to discuss TRC's long-term plans for conservation and development of the 270,000-acre Tejon Ranch (Ranch). TRC has also met with the California Environmental Protection Agency to discuss the outline of TRC's project plans. Because of the exceptional natural resource values of the Ranch, both of our agencies have been delighted to learn that you have worked with various environmental groups (Resource Groups) to develop a conservation and land use agreement (Ranchwide Agreement) that identifies and designates planned conservation areas (Conserved Areas), planned development areas (Developed Areas) and the permitted activities within those areas. As it has been described to us, the Ranchwide Agreement would foster the orderly conservation and development of the Ranch and provide for the permanent conservation of almost 90 percent of the Ranch. We understand that the Ranchwide Agreement is at a conceptual level at this time, but that you expect to have final agreement with environmental groups sometime in early May.

In connection with the proposed Ranchwide Agreement, we understand that TRC is seeking policy level recognition of this historic accord from State and Federal agencies and departments. The purpose of this letter is to provide that policy recognition exclusively in relation to this planned transaction for the Ranch.

Because of the unique factors involved in this project, this policy recognition is not intended to, and does not, serve as precedent for lands other than those within the Ranch.

To that end, we offer the following policy statements in support of the Ranchwide Agreement:

Mr. Robert A. Stine May 1, 2008 Page 2

- Based on your description of the Ranchwide Agreement, we understand that of the approximately 270,000 acres comprising the Ranch, the Ranchwide Agreement would provide for the permanent preservation of at least 178,000 acres and for the option to preserve an additional 62,000 acres through the purchase of conservation easements, or potentially fee title, for an anticipated total of approximately 240,000 acres, or almost 90 percent of the total Ranch acreage. Because of the many unique factors noted above, including the sheer magnitude of this conservation effort and the significant resource values attributed to this property, and in viewing the 240,000 acres in the Conserved Areas in a holistic manner, we expect that TRC will be allowed to use those Conserved Areas and corresponding natural resource values associated with these Conserved Areas to meet the land conservation and corresponding natural resource mitigation requirements for and the planned development and other activities within the Developed Areas, including the designated planned development projects of Tejon Mountain Village, Centennial and Grapevine, subject to potential limitations for Conserved Areas acquired using public funds as described below.
- Though actual mitigation requirements for the planned development and other activities within the Developed Areas cannot be known prior to regulatory review, given the large amount and high natural resource values in these Conserved Areas, we do not anticipate that TRC would be required to acquire or use lands outside of Ranch property to satisfy natural resource mitigation requirements. Only after a full evaluation of these lands, and a determination is made that the required mitigation can not be found on the Ranch, would we look outside the Ranch for mitigation.
- For portions of the Conserved Areas that are permanently preserved by conservation
 easements, or potentially fee title, acquired using public funds, the use of these lands for
 mitigation purposes would not be allowed unless the potential mitigation use of these
 lands is taken into account in the price paid and unless mitigation uses are allowed by
 applicable laws including those governing the public funding source(s) used to fund the
 acquisition.
- In order to provide an integrated and comprehensive approach to the management of lands and resources within the Conserved Areas, we understand that the parties have agreed to create an independent conservancy (Tejon Conservancy) as part of the Ranchwide Agreement. Provided that the Tejon Conservancy meets applicable legal requirements for holding mitigation land and conservation easements and assuming corresponding long-term mitigation monitoring and other mitigation obligations, the Tejon Conservancy could serve as the appropriate and preferred entity to hold conservation easements and/or title to mitigation lands granted by TRC, and to manage those lands, subject to regulatory requirements imposed pursuant to project permitting for the Developed Areas.

Mr. Robert A. Stine May 1, 2008 Page 3

> We appreciate the commitment of TRC and the Resource Groups to work with California State Parks and other stakeholders toward creation of a State Park within the Ranch. A large park, extending from the Mojave Desert, across the Tehachapi Mountains, and into the grasslands of Tejon Valley, would be an extraordinary addition to California's state park system, providing meaningful public access to the Tehachapi Mountains. The Tejon Conservancy would be a valued partner in planning and supporting this State Park.

This letter is intended to set forth policy statements in support of the Ranchwide Agreement. As specific projects are proposed, TRC and other parties engaged in the planned development or other activities on the Ranch will be required to apply for and obtain all permits, licenses and approvals required under applicable law, including compliance with the California Environmental Quality Act and all other state laws. Final determinations regarding permit and mitigation requirements for those activities will be decided by the appropriate agencies and departments as part of, and in accordance with, those processes.

The policy statements in this letter presume that the terms of the final Ranchwide Agreement are substantially consistent with the above description and will in fact be reached. If, for some reason, TRC and the environmental groups are unable to reach a final agreement, we expect that TRC will notify us. Again, we applaud the Tejon Ranch Company for working to reach such a significant and historic agreement to address the long-term future of Tejon Ranch.

Sincerely,

Mike Chrisman, Secretary for Resources

Ruth Coleman, Director California State Park

John Donnelly, Director
Wildlife Conservation Board

Don Koch, Director

Department of Fish and Game

Linda Adams, Secretary for Environmental Protection

Tam Doduc, Chair, State Water Resources Control Board

September 18, 2019, Email exchange between California Native Plant Society members and state agency representatives

From: Nick Jensen [njensen@cnps.org]

Sent: 9/19/2018 8:48:55 AM

To: Rabinowitsh, Nicholas@ARB [/o=ExchangeLabs/ou=Exchange Administrative Group

(FYDIBOHF23SPDLT)/cn=Recipients/cn=6e6383bd86f84a93a340406200df1e76-Nicholas Ra]

CC: Alfredo Arredondo [alfredo@priorityca.com]; Greg Suba [gsuba@cnps.org]

Subject: Re: Request for Meeting Re: CEQA Mitigation and Offsets

CAUTION: This email originated from outside of the organization. Do not click links or open attachments unless you recognize the sender and know the content is safe.

11 am on Friday works for me. We can use one of the CNPS conference call lines if needed.

Thanks, Nick

On Wed, Sep 19, 2018 at 8:44 AM, Rabinowitsh, Nicholas@ARB < Nicholas.Rabinowitsh@arb.ca.gov > wrote: Alfredo: that would be great, thanks!

Nick Rabinowitsh

Senior Attorney

California Air Resources Board, Legal Office

Tel: (916) 322-3762

From: Alfredo Arredondo <alfredo@priorityca.com> Sent: Wednesday, September 19, 2018 7:43 AM

To: Rabinowitsh, Nicholas@ARB < <u>Nicholas.Rabinowitsh@arb.ca.gov</u>> **Cc:** Greg Suba < <u>gsuba@cnps.org</u>>; Nick Jensen < <u>njensen@cnps.org</u>>

Subject: Re: Request for Meeting Re: CEQA Mitigation and Offsets

CAUTION: This email originated from outside of the organization. Do not click links or open attachments unless you recognize the sender and know the content is safe.

Let's make it 11am. Nick R., let me know if you would like me to use my conference line for this and I will send a calendar invite with the call information.

Thanks.

/Alfredo Arredondo

Priority Strategies

1225 8th St., Suite 375

Sacramento, CA 95814

o: 916-538-2452

c: 805-598-9350

e: alfredo@priorityca.com

On Tue, Sep 18, 2018 at 5:25 PM, Rabinowitsh, Nicholas@ARB < Nicholas.Rabinowitsh@arb.ca.gov > wrote: All – yes, 10-1 range works for me. Let me know what specific time works best for you all. Thanks!

Nick Rabinowitsh

Senior Attorney

California Air Resources Board, Legal Office

Tel: (916) 322-3762

From: Greg Suba <gsuba@cnps.org>

Sent: Tuesday, September 18, 2018 4:07 PM

To: Nick Jensen < njensen@cnps.org >

Cc: Alfredo Arredondo <a li>alfredo@priorityca.com; Rabinowitsh, Nicholas@ARB < Nicholas.Rabinowitsh@arb.ca.gov

Subject: Re: Request for Meeting Re: CEQA Mitigation and Offsets

CAUTION: This email originated from outside of the organization. Do not click links or open attachments unless you recognize the sender and know the content is safe.

I'm available Friday from 10am-1pm, then otherwise in transit to/from Bay Area with spotty phone service (Amtrak).

If 10-1 works, then I'll join. If a time outside that is necessary, I'm happy to catch up with Nick (J) and Alfredo afterwards.

Greg

On Tue, Sep 18, 2018 at 4:04 PM, Nick Jensen < njensen@cnps.org > wrote:

My schedule on Friday afternoon is pretty open. Greg-how about you?

Thanks, Nick

On Tue, Sep 18, 2018 at 3:49 PM, Alfredo Arredondo alfredo@priorityca.com wrote:

Hello Nick,

Friday afternoon would work on my end. I am copying Greg and Nick with CNPS as well to see what their availability is. Thanks for your time.

/Alfredo Arredondo

Priority Strategies

1225 8th St., Suite 375 Sacramento, CA 95814

o: 916-538-2452 c: 805-598-9350

e: alfredo@priorityca.com

On Tue, Sep 18, 2018 at 2:40 PM, Rabinowitsh, Nicholas@ARB < Nicholas.Rabinowitsh@arb.ca.gov > wrote:

Alfredo: Rajinder forwarded your email to me. I'd be happy to talk - would you be able to do a call on Friday? Perhaps in the afternoon? If so, what times work for you?

Thanks,

Nick Rabinowitsh
Senior Attorney
California Air Resources Board, Legal Office

Tel: (916) 322-3762

From: Alfredo Arredondo alfredo@priorityca.com>
Sent: Tuesday, September 18, 2018 1:22:47 PM

To: Sahota, Rajinder@ARB **Cc:** Greg Suba; Nick Jensen

Subject: Request for Meeting Re: CEQA Mitigation and Offsets

CAUTION: This email originated from outside of the organization. Do not click links or open attachments unless you recognize the sender and know the content is safe.

Hello Rajinder,

I am reaching out on behalf of my client, the CA Native Plant Society, to see if we can find a time this week to discuss a proposed development in Southern California, the Centennial Project, and their use of offsets from the Cap and Trade regulation in order to comply with CEQA requirements. Attached is the FEIR Supplement related to GHG emissions compliance for the project (link to additional documents for project available here) which is raising lots of eyebrows for us. In particular, on the third page they say the following:

"Approximately 96 percent (150,808 MTCO2e/yr) of the Updated GHG Calculations emissions are covered by, and subject to, the purchase of emission allowances under the new, expanded state Cap and Trade program approved

by the Legislature after the DEIR was issued, and signed into law in 2017 (Assembly Bill 398 [AB 398]). The Cap and Trade program was designed to comprehensively regulate fossil fuels (from "wells to wheels" – from production, through refining, through ultimate consumption) and is expected to raise gasoline prices within a range of approximately 15 to 63 cents per gallon by 2021, and from 24 to 73 cents per gallon by 2031, according to the non-partisan California Legislative Analyst Office.1 Compliance with the Cap and Trade program was upheld as a lawful CEQA mitigation measure to reduce GHG emissions to a less-than-significant-level for fossil fuels used by a refinery project for both direct refinery operations as well as indirect electricity consumption-related GHG emissions in a recent CEQA appellate court case, Association of Irritated Residents v. Kern County Board of Supervisors, et al. (Alon USA Energy, Inc., et al., Real Parties in Interest) (2017) 17 Cal.App.5th 708. The California Supreme Court declined to reverse, or de-publish, this case. The California Air Resources Board (CARB) has also determined that existing California law provides sufficient authority to extend the Cap and Trade program as required to meet state GHG reduction objectives.2 See Table 3. "

This raises a lot of questions for us that we hope to get your insight on including:

- Is this type of compliance pathway for non-capped or non-covered entities like a housing developer truly the intent of the cap-and-trade mechanism?
- Are there other examples of a developer in the state using offsets in this way?
- Does the Irritated Residents v. Kern case apply only to capped or covered entities or is the interpretation that this applies to any entity, regulated or not, correct?

I know that this is a lot of information, but I figure that having a conversation with you about this will help clear things up for us. Please let me know if there are some times that work for you this week. Greg Suba, copied on the message, is based in Sacramento, but Nick Jensen, is based in Southern California and could join by phone if possible.

Thanks for your time, and I look forward to reconnecting soon.

/Alfredo Arredondo

Priority Strategies

1225 8th St., Suite 375

Sacramento, CA 95814

o: 916-538-2452

c: 805-598-9350

e: alfredo@priorityca.com

Nick Jensen, PhD Southern California Conservation Analyst California Native Plant Society

1500 North College Ave

Claremont, CA 91711

njensen@cnps.org

(530) 368-7839

--

/Alfredo Arredondo

Priority Strategies

1225 8th St., Suite 375

Sacramento, CA 95814

o: 916-538-2452

c: 805-598-9350

e: alfredo@priorityca.com

--

Nick Jensen, PhD Southern California Conservation Analyst California Native Plant Society 1500 North College Ave Claremont, CA 91711 njensen@cnps.org (530) 368-7839

May 15, 2019, Email from Ms. Watt

From:

To: Subject: FW: Antelope Valley RCIS Matter Monday, May 20, 2019 12:24:15 PM

Date:

From: Terry Watt < terryjwatt@>

Date: May 15, 2019 at 1:16:03 AM GMT+2

To: "'Gary Hunt'" <ghunt@>

Cc: "'Dan Silver'" <dsilverla@>, "'Reynolds, Joel'" <jreynolds@>, <terryjwatt@>

Subject: Antelope Valley RCIS Matter

Gary,

This email is to inform you that I withdrew from any and all involvement in the Antelope Valley RCIS well over a year ago when the Ranch brought its concerns to the attention of the Tejon Ranch Conservancy Board.

Terry Watt

TerryJWatt@

Please update your contacts

May 7, 2019, Letter from Los Angeles County to DMCA (with additional attachments)



Los Angeles County Department of Regional Planning

SALES SALES

Planning for the Challenges Ahead

Amy J. Bodek, AICP
Director of Regional Planning
Dennis Stavin
Chief Deputy Director,
Regional Planning

May 7, 2019

VIA EMAIL TO:

Diane.sacks@mrca.ca.gov Spencer.eldred@mrca.ca.gov

Info@dmca.gov

Desert and Mountain Conservation Authority Board Members

Dear Board Members:

MAY 7, 2019, AGENDA ITEM 11, ANTELOPE VALLEY REGIONAL CONSERVATION INVESTMENT STRATEGY

The County of Los Angeles (County) opposes approval of the Antelope Valley Regional Conservation Investment Strategy (AV RCIS) that is being presented to the Desert and Mountain Conservancy Board this morning and for which you are being advised that the Santa Monica Mountains Resources Conservation Authority is requesting to be the sponsor. The County requests that you not approve said sponsorship.

In Mr. Edmiston's memorandum to your Board seeking sponsorship of the AV RCIS, he indicated that the AV RCIS was developed "in coordination with", among others, the Los Angeles County Planning Department. That statement is not only inaccurate but disingenuous given that the County withdrew from the AV RCIS Steering Committee in November 2017 specifically because the County's comments about the plan were ignored by the steering committee. The County's comments continue to be ignored. In sum, the AV RCIS was developed in contravention of County input, not in coordination with the County.1

The County pointed out to the AV RCIS Strategy Planning Team in August, 2017 that the AV RCIS was inconsistent with the Rural Preservation Strategy of the Antelope Valley Area Plan (County Area Plan), a plan now-beyond legal challenge, and a part of the County's General Plan. This Rural Preservation Strategy balances priorities for environmental conservation and preservation in the County with the need for development. As part of the strategy, the County Area Plan sets aside three Economic Opportunity Areas (EOAs) in the Antelope Valley located around major infrastructure

320 West Temple Street • Los Angeles, CA 90012 • 213-974-6411 • TDD: 213-617-2292

¹ The County's prior letters on these issues are attached.

Desert and Mountain Conservation Authority Board Members May 7, 2019 Page 2

projects planned by state and regional agencies, smartly prioritizing those areas for growth and development. In turn, preservation of vast ecological resources and the rural character of the Antelope Valley is achieved through various strategies in the County Area Plan designed to limit development in the non-EOA areas, such as the strategies related to Rural Town Centers, Rural Town Areas and Rural Preservation Areas. Areas outside EOAs were also significantly down-sized to limit development. Thus, the balance of preservation and development is achieved by concentrating the most intensive development within the EOAs to preserve the open and rural areas outside the EOAs.

In contravention of these policies, the AV RCIS prioritizes some of the EOAs for conservation, a policy in direct conflict with the Country Area Plan. The AV RCIS also conflicts with the regional conservation investment strategy legislation, which is to provide guidance not only to conservation groups but to developers for identification of areas for compensatory mitigation. In doing so, an RCIS must consider local land use planning designation and foreseeable development. It is an inherent conflict to designate an area for conservation priority that has already been designated by the local jurisdiction as an area for relatively-concentrated development, such as the EOAs.

Moreover, the County Board of Supervisors recently approved a development project in the West EOA, wholly consistent with its County Area Plan. Thus, the County has moved beyond designation of an EOA, and approved a project in an EOA. Accordingly, that area simply will not be available for conservation and should not be identified as such in the AV RCIS.

In the past, the AV RCIS team responded that its mapping of conservation areas was based on "science." Frankly, the County Area Plan too is based on science, science that is backed by an exhaustive Environmental Impact Report that withstood a legal challenge at the trial court and the Courts of Appeal with the petitioner in that litigation electing not to seek California Supreme Court review. As such, the County Area Plan is final and beyond challenge. The areas preserved already by the County Area Plan policies and strategies not to mention the Tejon Ranchwide Agreement adequately provide for plentiful conservation areas.

While we have not seen a final written AV RCIS, the mapping still reflects EOAs designated as conservation or preservation targets, including the West EOA for which development has already been approved by the County. Thus, the County cannot support the AV RCIS and objects to the Conservancy's sponsorship of the RCIS.

Sincerely,

AMY J. BODEK, AICP Director of Regional Planning

model

Desert and Mountain Conservation Authority Board Members May 7, 2019 Page 3

AJB:lg

Attachments

c: Board of Supervisors (Supervisor Kathryn Barger)
AVRCIS (Terry Watt -Terryjwatt@gmail.com)

CA Dept. of Fish and Wildlife (Ronald Unger - Ronald.unger@wildlife.ca.gov)

County Counsel (Elaine Lemke)

Santa Monica Mountains Conservancy (Joe Edmiston)

AP_05_07_2019_AV_RICS



Los Angeles County Department of Regional Planning

Planning for the Challenges Ahead



November 6, 2017

VIA EMAIL TO terryjwatt@gmail.com

Antelope Valley Regional Conservation Investment Strategy Planning Team 44811 N. Date Ave., Suite G Lancaster, CA 93534

SUBJECT: WITHDRAWAL OF LOS ANGELES COUNTY FROM THE ANTELOPE

VALLEY RESOURCE CONSERVATION INVESTMENT STRATEGY

(AVRCIS) STEERING COMMITTEE

Dear AVRCIS Planning Team:

On August 10, 2017, the County sent a letter requesting changes to the administrative draft of the AVRCIS. These changes reflected the County's serious concerns regarding the AVRCIS' treatment of areas the recently adopted Antelope Valley Area Plan (AV Plan) designates as Economic Opportunity Areas (EOA). The County requested that the AVRCIS exclude these areas for conservation because of the inherent conflict with the adopted AV Plan's policies that designate those same areas for future economic development.

When the California Legislature created RCISs in 2016, it required that a local agency with land use authority be included in the process. The purpose of this requirement was to ensure that RCISs be developed in coordination with local land use plans such that the RCIS is consistent, and not in conflict, with local land use policy. The County's participation has been based on this understanding.

The County recently learned from the September 2017 Desert and Mountain Conservation Authority staff report that the AVRCIS project will move ahead without the changes the County requested. Because the adopted policy for EOAs will thus continue to conflict with the AVRCIS, the County is unable to support the AVRCIS effort and no longer see a purpose for continued participation in the Steering Committee.

Therefore, the County is withdrawing from the Steering Committee. Please be advised that any correspondence henceforth will be submitted as the County of Los Angeles, and not as a member of the Steering Committee.

Sincerely,

DEPARTMENT OF REGIONAL PLANNING

Dennis J. Slavin Acting Director

Mark Child, AICP, Deputy Director

Advance Planning Division

micas

DJS:MC:PH:ST/st

Attachment:

Additional comments on the Administrative Draft, AVRCIS (August 10, 2017)



Los Angeles County Department of Regional Planning

Planning for the Challenges Ahead



August 10, 2017

VIA EMAIL TO terryjwatt@gmail.com

Antelope Valley Regional Conservation Investment Strategy Planning Team

SUBJECT:

ADDITIONAL COMMENTS ON THE ADMINISTRATIVE DRAFT, ANTELOPE VALLEY RESOURCE CONSERVATION INVESTMENT STRATEGY (AVRCIS) (JULY 2017)

Dear AVRCIS Planning Team:

As you know, the County of Los Angeles ("County") Department of Regional Planning ("Department") has participated on behalf of the County as a member of the Antelope Valley Resource Conservation Investment Strategy ("AVRCIS") Steering Committee. The AVRCIS is a strategy Intended to provide voluntary guidance for ways that will enhance the long-term viability of native species, habitat, and other natural resources within the Antelope Valley. This AVRCIS is largely defined as the County portion of the Antelope Valley, and includes the Cities of Lancaster and Palmdale as well as unincorporated County. We consider the County a main stakeholder in the AVRCIS process and had provided a previous comment letter on the administrative draft document in July.

The Los Angeles County General Plan 2035 ("General Plan") was adopted with five guiding principles that emphasizes sustainability, so that the needs of the existing population are met without compromising economic, social, and environmental resources that would be available to future generations.

The Antelope Valley Area Plan ("AV Plan"), adopted as a community-based plan for the Antelope Valley area and a component of the General Plan, relies on a Rural Preservation Strategy to meet the goals and objectives of the General Plan, by balancing priorities for environmental conservation and preservation against the need for development. As part of the AV Plan Rural Preservation Strategy, three Economic Opportunity Areas ("EOAs") were adopted. These EOAs, areas where major infrastructure projects are being planned by state and regional agencies, reflect the County's priority areas for growth and development within the Antelope Valley. In turn, preservation of the ecological resources and rural character of the surrounding areas are achieved through the Rural Preservation Strategy's Rural Town Center Areas, Rural Town Areas, and Rural Preservation Areas.

The AV Plan Rural Preservation Strategy achieves this balance of preservation and development by concentrating development within the EOAs to preserve the open and rural areas outside the EOAs. Areas mapped as EOAs are designated by the County as priority areas for development to occur.

ADDITIONAL COMMENTS ON ADMINISTRATIVE DRAFT AVRCIS AUGUST 10, 2017 PAGE 2

In reviewing the administrative draft of the AVRCIS, it has become apparent that the AVRCIS has chosen to prioritize some of the EOAs for conservation. The County's adopted policy direction for the EOAs thus conflicts with the AVRCIS's designation that prioritizes the same areas for conservation. This designation in the AVRCIS also conflicts with the regional conservation investment strategy legislation, which is to provide guidance for identification of areas for compensatory mitigation and must consider local land use planning designations and foreseeable development. EOAs, through the County's very recent AV Plan process, have been planned for development and not for conservation. To correct these inconsistencies the priority conservation designation in the EOAs under the AVRCIS must be amended to exclude the EOAs. By their function, EOAs cannot be considered areas of conservation priority.

To date, we have not seen a complete final version of the AVRCIS. The administrative draft AVRCIS as well as most recently shared proposed changes provided on August 2, 2017, do not accurately reflect the County's priorities for conservation and in fact, create new issues of concern. Therefore, we respectfully request that a final version addressing our comments be provided to us for our review and further comment before the draft is submitted to the California Department of Fish and Wildlife.

We appreciate being able to participate in the AVRCIS process, as well as developing our working relationship with ICF and the other agencies involved. The County sees the potential for the AVRCIS to be a valuable resource of compiled biological information and a tool to streamline locating areas suitable for mitigation and conservation, and looks forward to continuing our collaboration.

Sincerely,

DEPARTMENT OF REGIONAL PLANNING Richard J. Bruckner
Director

Patricia Lin Hachiya, AICP, Supervising Regional Planner Environmental Planning and Sustainability Section

RJB:MC:PH:ST/st

HOA.101778195.1

Attachment 5

September 5, 2017, Letter from Tejon Ranch to the DMCA and the AVRCIS Steering Committee



September 5, 2017

Via Electronic Mail (michelle.osborn@icf.com)

Antelope Valley RCIS Steering Committee Attn.: Michelle Osborn 630 K St. Suite 400 Sacramento, CA 95814 Via Electronic Mail (edelman@smmc.ca.gov)

Desert & Mountain Conservation Authority Attn.: Paul Edelman 44811 N. Date Ave., Suite G Lancaster, CA 93534

Via Electronic Mail (spencer.eldred@mrcg.ca.gov)

Desert & Mountain Conservation Authority Attn.: Spencer Eldred, Staff Counsel 44811 N. Date Ave., Suite G Lancaster, CA 93534

Re:

Antelope Valley – Regional Conservation Investment Strategy (AVRCIS)
Confirmation of Removal from AVRCIS Study Area

Dear Ms. Osborne and Messrs, Edelman and Eldred:

This letter is sent in reference to my August 4, 2017 correspondence (copy enclosed), which requested the exclusion of Tejon Ranch's lands from the AVRCIS and the AVRCIS study area.

The necessity of exclusion, and reasons therefor, is comprehensively described in the attached communication. Additionally, since that previous letter's transmittal, audio tapes of a 2016 Steering Committee public outreach meeting have come to our attention. These audio tapes evidence Tejon Ranch representatives requesting, on the record, exclusion from the study area. At no time after that Steering Committee meeting did DMCA or the Steering Committee inform Tejon Ranch that this request would not be honored. In fact, and to the contrary, prior to dissemination of the administrative draft AVRCIS, we were lead to believe that such request would be honored. It was only after dissemination of the draft AVRCIS that Tejon Ranch learned its request was disregarded, without explanation. Initial responses by DMCA representatives to Tejon Ranch's subsequent questioning of the circumstances leading to inclusion of Tejon Ranch lands in the draft document were, unfortunately, unclear, contradictory and lacking in transparency.

Following transmittal of my attached August 4, 2017 letter, discussions occurred with representatives of the Desert and Mountains Conservation Authority (DMCA), which is the purported applicant and "public agency" sponsor for the AVRCIS. See Cal. Fish & Game Code § 1852(a); see also AVRCIS at p. 1-4. These discussions culminated on August 25, 2017. At that time DMCA representatives definitively and without equivocation informed Tejon Ranch representatives in writing that, following "consulting with the AV RCIS steering committee, ICF will be removing Tejon Ranch from the AV RCIS study area"

P.O. Box 1000 | 4436 Lebec Road Tejon Ranch, CA 93243 661 248 3000 O | 661 248 3100 F www.tejonranch.com September 5, 2017 Page 2 of 2

Tejon Ranch has and continues to rely on this representation and has communicated this representation to third parties, including to state resource agency representatives. For instance, Tejon Ranch is undertaking significant activity and incurring costs in relation to the planning and development of the Centennial project in reliance of the representation that Tejon Ranch is being "removed... from the AV RCIS study area." See HPT IHG-2 Properties Trust v. City of Anaheim (2015) 243 Cal.App.4th 188. Based on this communication from DMCA's representatives, Tejon Ranch understands the AVRCIS will now (and in any future version prepared by DMCA) exclude any reference or depiction of Tejon Ranch lands as being within the AVRCIS study area, and will exclude any discussion of Tejon Ranch lands from substantive analysis. It is our further understanding that any modeling used in the AVRCIS is being revised to account for exclusion of Tejon Ranch lands and such revised modeling will not include discussion, depiction, analysis or reference to Tejon Ranch lands.

Should any our understandings on which we are relying be contrary to your understanding, we request an immediate response so that we can take appropriate actions, as we deem necessary, to protect Tejon Ranch's interests.

On a separate but related topic, we are aware of correspondence from Los Angeles County requesting the AVRCIS study area exclude all economic opportunity areas ("EOAs") designated in the Antelope Valley Area Plan. We fully support the County's request for the reasons contained in their letter, and for full exclusion of the western EOA.

Should you have any questions, do not hesitate to contact me. I can be reached at 661-663-4230.

Very Truly Yours,

Michael R.W. Houston,

Senior Vice President, General Counsel & Secretary

Cc:

Elaine Lemke, Esq. (via electronic mail - elemke@county.gov)

Jennifer Hernandez, Esq. (via electronic mail)

Terry Watt (via electronic mail - terryjwatt@gmail.com)

Chris Beale, Esq. (via electronic mail - cheale@resourceslawgroup.com)

Clients

Enclosure

Attachment 6

August 15, 2017, Email from AVRCIS representative to Tejon Ranch

From: CBeale@ Jennifer.Hernandez@
To: AV RCIS study area

Subject: Tuesday, August 15, 2017 1:57:22 PM

Date:

Jennifer, after consulting with the AV RCIS steering committee, ICF will be removing Tejon Ranch from the AV RCIS study area, as requested by Tejon Ranch.

Chris Beale

RESOURCES LAW GROUP, LLP 555 CAPITOL MALL, SUITE 1090 SACRAMENTO, CA 95814 916.442.4880 916.442.4193 (FAX)

chealea

www.resourceslawgroup.com

This email may contain confidential or privileged information, or attorney work product. Only the intended recipient may disclose, copy, distribute, or otherwise use its contents or attachments. If you received this email in error, please contact Chris Beale immediately at the telephone number or email address above.

Attachment 7

September 18, 2017, Email from Mr. Chisolm to Tejon Ranch

From: Graham Chisholm

To: jennifer.hernandez@; ghunt@

Cc: Michael Houston; Paul Edelman; Spencer Eldred; elemke@; scoleman@ Tejon Ranch & the Antelope Valley RCIS

Subject: Monday, September 18, 2017 7:45:59 AM

Date:

Jennifer and Gary,

This follows up on our August 14th call, on which we shared that we would be taking a recommendation to remove the Tejon Ranch from the RCIS to the RCIS steering committee and that Chris Beale would let Jennifer know the recommended action.

Chris Beale confirmed with me that he spoke with Jennifer on August 18th and let her know that the steering committee was comfortable with the recommendation to remove Tejon Ranch from the draft Antelope Valley Regional Conservation Investment Strategy (AVRCIS). ICF International is modifying the draft AVRCIS in order to implement the recommendation, including removing references to the Tejon Ranch from the draft AVRCIS' narrative analysis and maps.

When the draft AVRCIS is submitted to CDFW for review it will not include the Tejon Ranch.

Thanks and with regards,

Graham Chisholm

Cc:

Paul Edelman

Elain Lemke

Starr Coleman

Michael Houston

GRAHAM CHISHOLM

Senior Policy Advisor

1100 11th Street, Suite 500¦Sacramento, CA 95818¦Mobile:



Policy Solutions for a Greener California: www.csgcalifornia.com

Sign up here to receive updates from the new CSG Policy Blog!

This electronic message contains information from Conservation Strategy Group, LLC, which is confidential or privileged. The information is intended to be sent to the individual or entity named above. If you are not the intended recipient, be aware that any disclosure, copying or distribution or use of the contents of this information is prohibited. If you have received this electronic transmission in error, please notify us by telephone at 916-558-1516.

Attachment 8

Examples of depictions in February 2019 Draft AVRICS

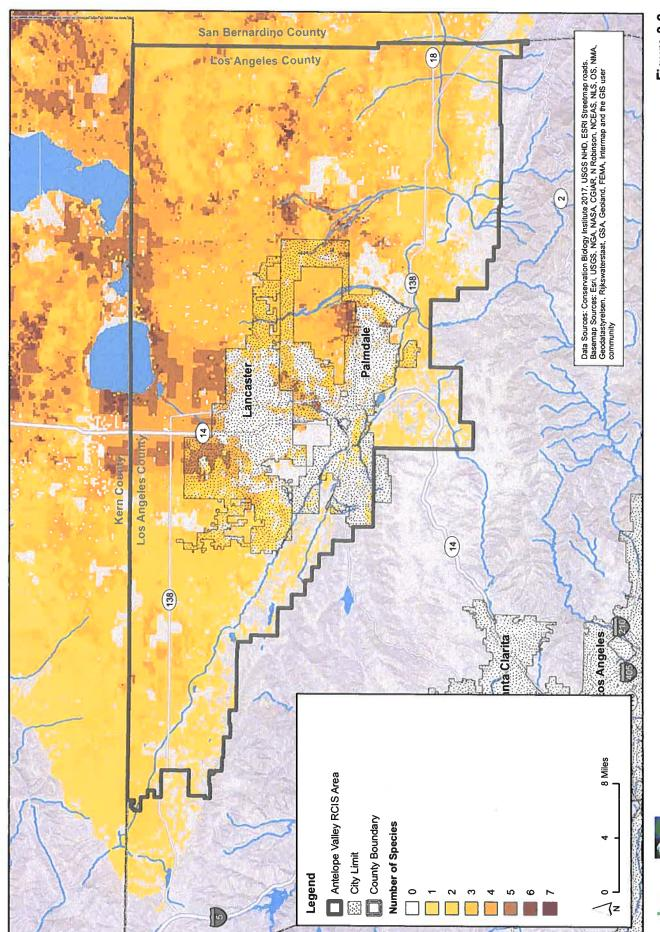
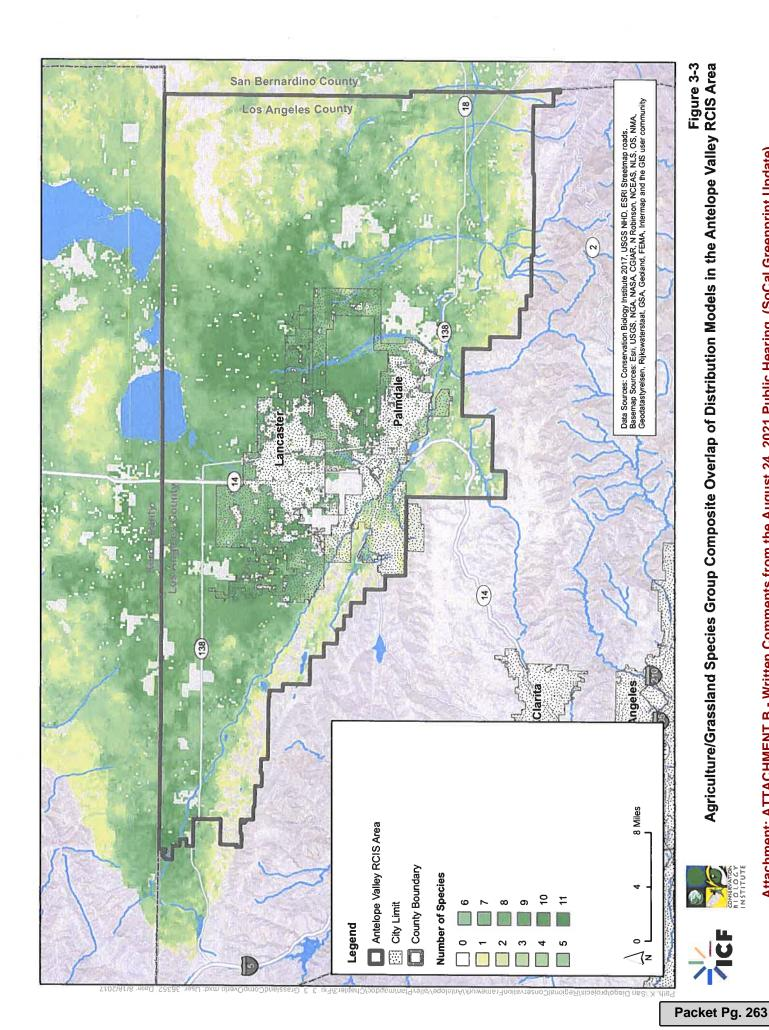


Figure 3-2 Desert Species Group Composite Overlap of Distribution Models in the Antelope Valley RCIS Area







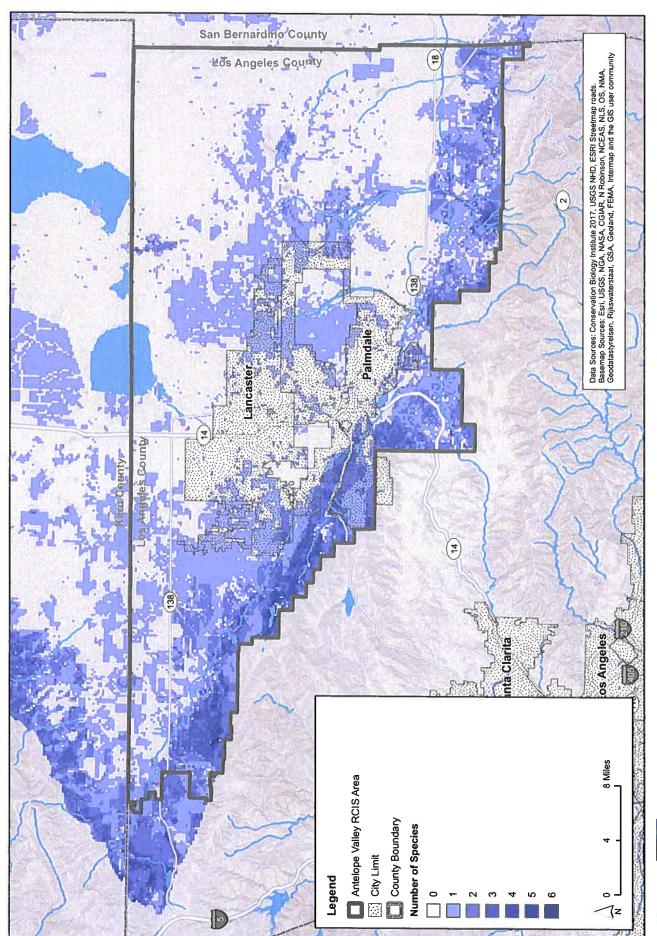


Figure 3-4 Foothill/Riparian Species Group Composite Overlap of Distribution Models in the Antelope Valley RCIS Area







525 S. Hewitt St. Los Angeles, CA 90013 (213) 689-9707 <u>usgbc-la.org</u>

2021-2022 BOARD OF DIRECTORS

OFFICERS

CHAIR

Christine Harada - i(x) investments

VICE-CHAIR

Melissa Sullivan - Cushman & Wakefield

SECRETARY

Dave Intner - Southern California Edison

TREASURER

Cassy Aoyagi - FormLA Landscaping

DIRECTORS AT-LARGE

Steve Baule - Los Angeles Department of Water & Power

Denise Braun - All About Waste

Jessie Buckmaster - Hathaway Dinwiddie

Shara Castillo - ZGF Architects, LLP

Stuart Cooley - Santa Monica College

Katherine Diamond - HDR, Inc.

Robyn Eason - City of West Hollywood

Ariel Fan - Green Wealth Energy Solutions

Mark Fuller - Howard Building Corporation

Kathleen Hetrick - BuroHappold Engineers

Holly Hill - Southern California Edison

Sara Hickman - Retail Design Collaborative & Studio One Eleven

Gart Lai - AHBE/MIG

Todd Lynch - UCLA Capital Programs, UCLA Architecture and Urban Design

Laura Mask - Lennar Homes

Edmund Novy - Fondation Enfant Jesus

Marcela Oliva - LA Trade Tech

August 23, 2021

Honorable Clint Lorimore
President, Regional Council
Southern California Association of Governments
900 Wilshire Blvd., Suite 1700
Los Angeles, CA 90017

Re: SoCal Greenprint Initiative

Dear SCAG President Lorimore,

On Aug. 9, the International Panel on Climate Change announced new findings that climate change is widespread, rapid, and intensifying. While the report's findings were dire, the message was clear that proactive action today is needed to mitigate the increasing threats of climate change. We urge you to keep the SoCal Greenprint project on track to have it as an important asset in striving to build an economically vibrant and sustainable region.

We at the US Green Building Council-Los Angeles (<u>USGBC-LA</u>) work toward sourcing data, as well as educating and developing a greener economy via building a green workforce that includes all. Our work encompasses issues heavily influenced by climate change —wildfires, affordable housing, electrification, transportation, air quality, water, equity and more. With people spending over 90% of their time indoors, the built environment (and moving between buildings) is key to addressing climate change.

The SoCal Greenprint provides the information and resources we need for the region to make smarter and more reliable decisions that will improve the sustainability of our environment and economic systems while planning for growth. Given the challenges that lie ahead, we know that our planning has to be smarter and focused on protecting our treasured natural resources.

The SoCal Greenprint does not create new data or put new regulations in place. Instead, it makes it easy for the people who are planning the future of the region to understand how to best integrate nature into future growth and development. Here are a few examples: By understanding where existing infrastructure, such as sewage lines, are located, developers can see where it is cheaper and more efficient to build new projects. Knowing where groundwater sources are located can help developers understand how to incorporate water quality features into project designs, resulting



Page 2

525 S. Hewitt St. Los Angeles, CA 90013 (213) 689-9707 <u>usgbc-la.org</u>

2021-2022 BOARD OF DIRECTORS

OFFICERS

CHAIR

Christine Harada - i(x) investments

VICE-CHAIR

Melissa Sullivan - Cushman & Wakefield

SECRETARY

Dave Intner - Southern California Edison

TREASURER

Cassy Aoyagi - FormLA Landscaping

DIRECTORS AT-LARGE

Steve Baule - Los Angeles Department of Water & Power

Denise Braun - All About Waste

Jessie Buckmaster - Hathaway Dinwiddie

Shara Castillo - ZGF Architects, LLP

Stuart Cooley - Santa Monica College

Katherine Diamond - HDR, Inc.

Robyn Eason - City of West Hollywood

Ariel Fan - Green Wealth Energy Solutions

Mark Fuller - Howard Building Corporation

Kathleen Hetrick - BuroHappold

Holly Hill - Southern California Edison

Sara Hickman - Retail Design Collaborative & Studio One Eleven

Gart Lai - AHBE/MIG

Todd Lynch - UCLA Capital Programs, UCLA Architecture and Urban Design

Laura Mask - Lennar Homes

Edmund Novy - Fondation Enfant Jesus

Marcela Oliva - LA Trade Tech

Seth Strongin - ARLIP

in community support for projects and ensuring that our vital natural resources are protected. City officials can use the data on tree canopies and the urban heat island effect to better understand where more trees are needed.

As potential users of the SoCal Greenprint, we applaud SCAG's leadership for making more than 100 sources of already publicly-available data and converting them into a useful tool that helps stakeholders visualize how to build healthier communities. Data can help us make better decisions and Southern California has no time to waste in proactively building for a better future. Heat waves, wildfires and chronic poor air quality have made it clear that climate change is a challenge that requires data, action, and visionary leadership.


We urge you to continue moving the SoCal Greenprint along and makes this invaluable resource available for all who are responsible for building a vibrant, healthier future for our region.

Sincerely,

Ben Stapleton

Benost

Executive Director, USGBC-LA



August 23, 2021

Honorable Clint Lorimore President, Regional Council Southern California Association of Governments 900 Wilshire Blvd., Suite 1700 Los Angeles, CA 90017

Re: SoCal Greenprint Initiative

Dear SCAG President Lorimore,

As a worker focus community center organization, we are reaching out to thank the Southern California Association of Governments for its visionary move to sponsor the development of the SoCal Greenprint project. We strongly urge the organization to keep the project on track for a Fall 2021 launch.

There is no question that Southern California as a region will continue to expand and develop in the years to come. Southern California needs additional housing and transportation services to help it continue to be an economically vibrant region. Warehouse Worker Resource Center (WWRC) is a supporter of the SoCal Greenprint because it elevates existing data to help decision makers and stakeholders like ourselves understand how to best integrate nature into the future growth and development of the region.

The SoCal Greenprint is a tool that is in line with SCAG and the region's leadership in ensuring that our continued growth is done so in a sustainable way that prepares our communities for the climate challenges that lie ahead. The tool also ensures the legacy of development in Southern California is about advancing science and data in ways that will guide the development of healthy cities and places for all. As a region, Southern California is connected by watersheds, wildlife corridors, air quality issues and economic activity that is not constrained by jurisdictional boundaries. The SoCal Greenprint will help our organization and others overcome those boundaries to promote smart regional planning that also makes sense locally. We appreciate the opportunity to leverage the SoCal Greenprint's data to understand how to better plan and prepare for a collective future of growth and environmental leadership.

We appreciate the opportunity to express our support for the continued development of the SoCal Greenprint as part of the August 24 public hearing. We urge you to take the feedback collected to strengthen the tool and develop the resource we need for sustainable growth in Southern California.

Thank you,

Mirella Deniz-Zaragoza

Mirella Deniz Z

Research and Policy Coordinator Warehouse Worker Resource Center

SoCal Greenprint

Proposed Data Layers for Inclusion

July \	ersion ((upd	ate	2
--------	----------	------	-----	---

#	Theme	Data Name	Source	Description	Additional Information
1	Agriculture and Working Lands	Farmland Mapping and Monitoring Program	CA Department of Conservation	The Farmland Mapping and Monitoring Program (FMMP) produces maps and statistical data used for analyzing impacts on California's agricultural resources. Agricultural land is rated according to soil quality and irrigation status; the best quality land is called Prime Farmland. The maps are updated every two years with the use of a computer mapping system, aerial imagery, public review, and field reconnaissance.	https://www.conservation.ca.gov/dlrp/fmmp
2	Agriculture and Working Lands	Soil Agricultural Groundwater Banking Index (SAGBI)	California Soil Resource Lab at UC Davis and UC- ANR	The Soil Agricultural Groundwater Banking Index (SAGBI) is a suitability index for groundwater recharge on agricultural land. The SAGBI is based on five major factors that are critical to successful agricultural groundwater banking: deep percolation, root zone residence time, topography, chemical limitations, and soil surface condition.	https://casoilresource.lawr.ucdavis.edu/sagbi/
3	Agriculture and Working Lands	Williamson Act	Counties	Williamson Act contracts	https://www.conservation.ca.gov/dlrp/wa (Data available through request to each respective county in the SCAG region)
4	Agriculture and Working Lands	Crop Type	Department of Water Resources Crop Mapping 2016	For many years, DWR has collected land use data throughout the state and uses this information to develop water use estimates for statewide and regional planning efforts, including water use projections, water use efficiency evaluation, groundwater model development, and water transfers. These data are essential for regional analysis and decision making, which has become increasingly important as DWR and other state agencies seek to address resource management issues, regulatory compliance issues, environmental impacts, ecosystem services, urban and economic development, and other issues. Increased availability of digital satellite imagery, aerial photography and new analytical tools make remote sensing land use surveys possible at a field scale comparable to that of the California Department of Water Resources (DWR) historical field surveys. Current technologies allow accurate, large-scale crop and land use identification to be performed at time increments as desired, and make possible more frequent, comprehensive statewide land use information. Responding to this need, DWR sought expertise and support for identifying crop types and other land uses and quantifying crop acreages statewide using remotely sensed imagery and associated analytical techniques. Currently, Statewide Crop Maps are available for years 2014 and 2016. Historic County Land Use Surveys spanning 1986 - 2015 may also be accessed using the CADWR Land Use Data Viewer	https://data.cnra.ca.gov/dataset/statewide-crop-mapping
5	Agriculture and Working Lands	Community Gardens	SCAG	Locations of community gardens in the SCAG region.	https://scag.ca.gov/sustainability-program-green-region- initiative
6	Agriculture and Working Lands	Agritourism Locations	UC Agriculture and Natural Resources	Farms, orchards, apiaries, creameries, wineries in the SCAG region	http://www.calagtour.org/region_search/south_coast/
		+		!	<u> </u>

SoCal (Greenprint			d Data Layers for Inclusion	July Version (update 2
#	Theme	Data Name	Source	Description	Additional Information
7	Agriculture and Working Lands/Water Resources	Projected Change in Climate Water Deficit	US Geological Survey	Climatic water deficit (CWD) quantifies evaporative demand exceeding available soil moisture and provides an estimate of drought stress on soils and plants. In a Mediterranean climate, climatic water deficit can also be thought of as a surrogate for water demand based on irrigation needs, and changes in climatic water deficit effectively quantify the supplemental amount of water needed to maintain current vegetation cover, whether natural vegetation or agricultural crops.	https://ca.water.usgs.gov/projects/reg_hydro/basin-characterization-model.html
8	Agriculture and Working Lands	Irrigation Capability Class	USDA - Soil Survey Geographic Database	Preserving prime agricultural lands and open space is a key statutory mandate of California's Local Agency Formation Commissions (Cortese-Knox Hertzberg Act 2000, Gov. Code §56301). Irrigation capability is a soil characteristic that classifies potential agricultural lands by the suitability of soils for most kinds of field crops. The soils are grouped according to their limitations for field crops, the risk of damage if they are used for crops, and the way they respond to management. Class I and II lands are statutorily defined as prime agricultural land.	https://www.nrcs.usda.gov/wps/portal/nrcs/detailfull/soils/survey/?cid=nrcs142p2 053369
9	Agriculture and Working Lands	Storie Index	USDA - Soil Survey Geographic Database	Preserving prime agricultural lands and open space is a key statutory mandate of California's Local Agency Formation Commissions (Cortese-Knox Hertzberg Act 2000, Gov. Code §56301). The Storie Index is a soil rating based on soil characteristics that govern the land's potential utilization and agricultural capacity. Lands with an index score of 80-100 or Grade 1 are statutorily defined as prime agricultural land. This land valuation is independent of other physical or economic factors that might determine the desirability of growing certain plants in a given location. The characteristics evaluated include suitable soil profiles, surface texture, slope, and dynamic properties.	
10	Agriculture and Working Lands/Built Environment	Ventura County SOAR	Ventura County	SOAR (Save Our Agricultural Areas) Ordinance ensures that until December 31, 2050, property designated Agricultural, Open Space and Rural land use designations may not be changed to a more intense, urban designation except by vote of the people.	https://www.ventura.org/gis-and-mapping/regulatory- boundaries-rma/

SoCal Greenprint

Proposed Data Layers for Inclusion

July Version (update 2)

#	Theme	Data Name	Source	Description	Additional Information
11	Built Environment	Light pollution	1) Falchi, Fabio; Cinzano,	www.lightpollutionmap.info is a mapping application	https://www.lightpollutionmap.info/
11	Built Environment	Light pollution	Pierantonio; Duriscoe, Dan; Kyba, Christopher C. M.; Elvidge, Christopher D.; Baugh, Kimberly; Portnov, Boris; Rybnikova, Nataliya A.; Furgoni, Riccardo (2016): Supplement to: The New World Atlas of Artificial Night Sky Brightness. GFZ Data Services. http://doi.org/10.5880/GFZ. 1.4.2016.001 2) Falchi F, Cinzano P, Duriscoe D, Kyba CC, Elvidge CD, Baugh K,	that displays light pollution related content over Microsoft Bing base layers (road and hybrid Bing maps). The primary use was to show VIIRS/DMSP data in a friendly manner, but over the many years it received also some other interesting light pollution related content like SQM/SQC measurements, World Atlas 2015 zenith brigtness, almost realtime clouds, aurora prediction and IAU observatories features.	https://www.ligntpollutionmap.into/
			Portnov BA, Rybnikova NA, Furgoni R. The new world atlas of artificial night sky brightness. Science Advances. 2016 Jun 1;2(6):e1600377.		
12	Built Environment	Desert Renewable Energy Conservation Plan (DRECP) Development Focus Areas & Variance Lands	California Energy Commission	Zones where renewable energy development is permitted.	https://www.energy.ca.gov/programs-and-topics/programs/desert-renewable-energy-conservation-plan
13	Built Environment	2018 Noise Data	Bureau of Transportation Statistics	Data within the National Transportation Noise Map represent potential noise levels across the nation for an average annual day for the specified year. This dataset is developed using a 24-hr equivalent A-weighted sound level (denoted by LAeq) noise metric. The results represent the approximate average noise energy due to transportation noise sources over a 24-hour period at the receptor locations where noise is computed. Layers include Aviation, Passenger Rail (prototype), and Road Noise for the Lower 48 States as well as Alaska and Hawaii.	https://data-usdot.opendata.arcgis.com/datasets/2018-noise- data
14	Built Environment	Local Area Transportation (vehicle miles traveled)	Bureau of Transportation Statistics	Average weekday household Vehicle Miles Traveled (VMT) is the estimated miles traveled by a household. The estimate is derived using data from the National Household Transportation Survey and the American Community Survey. Data is available at the census tract level.	https://www.bts.gov/latch/latch-data
15	Built Environment	Sewer network - LA county	LA County	Los Angeles Public Works Sanitary Sewer System includes sewer lines, manholes, pump stations, treatment plants and SMD Operations grid.	https://egis-lacounty.hub.arcgis.com/datasets/lacpw-sanitary- sewer-network

SoCal Greenprint

Proposed Data Layers for Inclusion

July Version (update 2)

<u>Jocal G</u>	reenprint		1 1000364	Data Layers for inclusion	July version (update 2)
#		Data Name	Source	Description	Additional Information
16	Built Environment	LA County no wind policy	LA County Planning	The Renewable Energy Ordinance updates the County's planning and zoning code for the review and permitting of solar and wind energy projects. The ordinance helps California meet its goals for renewable energy generation and greenhouse gas reduction, while minimizing environmental and community impacts.	https://planning.lacounty.gov/energy
17	Built Environment	Impervious surfaces	NLCD 2016	USGS and other partner agencies created and the National Land Cover Database to provide spatially explicit and reliable information on the Nation's land cover and land cover change.	https://www.mrlc.gov/data/nlcd-2016-land-cover-conus
18	Built Environment	Sewer network - Orange County	Orange County Sanitation District	Orange County Sanitation District Sewer System, including sewer lines, manholes, pump stations, reclamation plants, and treatment plants.	https://www.ocsan.gov/about-us/general-information/service-area
19	Built Environment	Riverside County eRED	Riverside County	The purpose of the eRED program is to coordinate and encourage eligible renewable energy resource development (eRED) in the county at the General Plan level.	https://planning.rctlma.org/Home/Riverside-County-eRED- Program
20	Built Environment	Imperial Overlay	Salton Sea Authority	Renewable energy zoning in Imperial County.	https://www.arcgis.com/home/item.html?id=7a13fe10540f41a4 96875222e2fabbb6
21	Built Environment	San Bernardino Renewable Energy Element	San Bernardino County	The San Bernardino County government seeks to manage land use and development in a manner consistent with the Countywide Vision. This Element is focused on sustainability, public health and wellness, and stewardship of land to promote an environment of prosperity and well-being for those who reside and invest in the County. In this context, the Renewable Energy and Conservation Element (Element) is intended to ensure efficient consumption of energy and water, reduce greenhouse gas emissions, pursue the benefits of renewable energy and responsibly manage its impacts on our environment, communities and economy.	http://www.sbcounty.gov/uploads/LUS/Renewable/2019 WEBS ITE/REC%20Element.pdf
22	Built Environment	Public Transit Lines	SCAG	Rail lines, Metrolink lines, bus lines from 2016.	Maps available at https://scag.ca.gov/sites/main/files/file- attachments/0903fconnectsocal_passenger- rail.pdf?1606001722
23		Public Transit Stops	SCAG	Rail lines, Metrolink lines, bus stops from 2016.	https://scag.ca.gov/sites/main/files/file- attachments/0903fconnectsocal transit.pdf?1606002122
24	Built Environment	Entitlements (2018)	SCAG	Entitled projects conveyed by jurisdictions to SCAG in 2018. Note this dataset is not comprehensive, as it only includes volunteered information from jurisdictions and jurisdictions are the authority on entitled projects.	https://scag.ca.gov/sites/main/files/file- attachments/entitlementsscag.pdf?1604792634

SoCal Greenprint

Proposed Data Layers for Inclusion

July Version (update 2)

oooai c	recripinit		1 Toposcu	Data Layers for inclusion	July Version (update 2)
#	Theme	Data Name	Source	Description	Additional Information
25	Built Environment	Airports	SCAG Open Data Portal	Locations (geometric centroids) of airports and airfields in the Southern California Association of Governments (SCAG) region.	https://gisdata-scag.opendata.arcgis.com/datasets/airports- scag-region-1/explore?location=33.756267%2C- 116.923250%2C8.92
26	Built Environment	Ports	SCAG Open Data Portal	Cargo ports in the SCAG Region.	https://gisdata-scaq.opendata.arcgis.com/datasets/cargo-ports-scaq-region/explore?location=33.911500%2C-118.708050%2C11.29
27	Built Environment	City Urban Restriction Boundary (CURB) - Ventura County	Ventura County	City Urban Restriction Boundary (CURB) represents urban growth boundaries adopted by ballot initiatives or city councils. Development of property outside these boundaries requires the approval of the voters of the relevant city	https://www.ventura.org/gis-and-mapping/regulatory- boundaries-rma/
28	Built Environment	Greenbelts - Ventura County	Ventura County	Identification of the boundaries of the seven adopted greenbelts in Ventura County. Includes the Fillmore-Piru, Oxnard-Camarillo, Santa Paula-Fillmore, Santa Rosa Valley, Tierra Rejada, Ventura-Oxnard, and Ventura-Santa Paula Greenbelts.	https://www.ventura.org/gis-and-mapping/regulatory- boundaries-rma/
29	Vulnerabilities and Resilience	Liquefaction Susceptibility Zones	CA Department of Conservation	Liquefaction takes place when loosely packed, water- logged sediments at or near the ground surface lose their strength in response to strong ground shaking. Liquefaction occurring beneath buildings and other structures can cause major damage during earthquakes.	https://maps.conservation.ca.gov/cgs/EQZApp/app/
30	Vulnerabilities and Resilience	Tsunami Inundation Zone	CA Department of Conservation	Produced collectively by tsunami modelers, geologic hazard mapping specialists, and emergency planning scientists from CGS, Cal OES, and the Tsunami Research Center at the University of Southern California, the tsunami inundation maps for California cover most residentially and transient populated areas along the state's coastline. Coordinated by Cal OES, these official maps are developed for all populated areas at risk to tsunamis in California and represent a combination of the maximum considered tsunamis for each area. The tsunami inundation maps were prepared to assist cities and counties in identifying their tsunami hazard. They are intended for local jurisdictional, coastal evacuation planning uses only.	https://maps.conservation.ca.gov/geologichazards/#datalist
31	Vulnerabilities and Resilience	Fire Hazard Severity Zone	CAL FIRE	A Fire Hazard Severity Zone (FHSZ) is a mapped area that designates zones (based on factors such as fuel, slope, and fire weather) with varying degrees of fire hazard (i.e., moderate, high, and very high). FHSZ maps evaluate wildfire hazards, which are physical conditions that create a likelihood that an area will burn over a 30- to 50-year period.	https://osfm.fire.ca.gov/divisions/wildfire-planning- engineering/wildland-hazards-building-codes/fire-hazard- severity-zones-maps/
32	Vulnerabilities and Resilience	Historic Wildfire Perimeters	CAL FIRE	The fire perimeter database represents the most complete digital record of fire perimeters in California.	https://frap.fire.ca.gov/frap-projects/fire-perimeters/

SoCal Greenprint

Proposed Data Layers for Inclusion

July Version (update 2)

rl=https% st%2Fser Server&so	er List (SoCal Greenprint Update)
able	ed Data Laye
GS Earth ver	nprint Propose
	MENT C - SoCal Greer
	Attachment: ATTACHI

#	Theme	Data Name	Source	Description Description	Additional Information
33	Vulnerabilities and Resilience	Earthquake Shaking Potential	California Geological Survey	The California Geological Survey published maps of Earthquake Shaking Potential for California in 1999 and has revised the maps following each update of the National Seismic Hazard Maps (NSHM). Similar to the NSHMs, the Earthquake Shaking Potential Maps for California depict expected intermediate period (1s or 1hz) ground motions with 2% exceedance probability in 50 years. Unlike the NSHMs, Earthquake Shaking Potential Map for California incorporates anticipated amplification of ground motions by local soil conditions. The current update of the Earthquake Shaking Potential Map for California (California Geological Survey Map Sheet 48) is based on the 2014 NSHMs developed by the United States Geological Survey (Petersen et al., 2014), a new map of the average shear wave velocity in the upper 30m of the earths surface for California (Wills et al., 2015), and a new semi-empirical nonlinear site amplification model (Seyhan and Stewart, 2014).	https://www.arcgis.com/home/webmap/viewer.html?url=https%3A%2F%2Fgis.conservation.ca.gov%2Fserver%2Frest%2Fservices%2FCGS%2FMS48_ShakingPotential%2FMapServer&source=sd
34	Vulnerabilities and Resilience	Historic Landslides	California Geological Survey	The statewide landslide map database shows many of the landslides mapped by CGS and others over the past 50 years. Each feature includes a database record showing at least the source of the original mapping.	https://maps.conservation.ca.gov/cgs/lsi/ (Data available through request)
35	Vulnerabilities and Resilience	Landslides	California Geological Survey	Seismic Hazard Zones: Landslides	https://maps.conservation.ca.gov/geologichazards/#datalist
36	Vulnerabilities and Resilience	Alquist-Priolo Faults	California Geological Survey	Alquist-Priolo fault zones are regulatory zones around active faults in California to reduce human losses during earthquakes.	https://gis.conservation.ca.gov/server/rest/services/CGS Earth quake Hazard Zones/SHP Fault Zones/FeatureServer
37	Vulnerabilities and Resilience	500-Year Floodplain	FEMA	Flood zones are defined by the Federal Emergency Management Agency (FEMA) to identify varying levels of flood risk and inform the Flood Insurance Rate Map. Floods are the second-most common natural disaster, and they often occur quickly in low-lying areas after heavy rains. The 500-year floodplain is the area that has a 0.2-percent annual chance of flooding and is also referred to as the moderate flood hazard area. These are between the limits of the 1-percent-annual-chance (base flood) and the 0.2-percent-annual-chance.	https://www.fema.gov/flood-maps
38	Vulnerabilities and Resilience	100-Year Floodplain	FEMA	Flood zones are defined by the Federal Emergency Management Agency (FEMA) to identify varying levels of flood risk and inform the Flood Insurance Rate Map. Floods are the second-most common natural disaster, and they often occur quickly in low-lying areas after heavy rains. The 100-year floodplain is the area that has a 1-percent-annual-chance of flooding and is also referred to as the base flood, while moderate flood hazard areas are between the limits of the base flood and the 0.2-percent-annual-chance or 500-year flood.	https://www.fema.gov/flood-maps

July Version (update 2)

Attachment C - SoCal Greenprint Proposed Data Layer List

SoCal Greenprint

Proposed Data Layers for Inclusion

	o o o i pi ii ic			Bata Layere for infolacion	cary vorcion (apacie 2
#	Theme	Data Name	Source	Description	Additional Information
39	Vulnerabilities and Resilience	Sea Level Rise	National Oceanic and Atmospheric Administration	5 foot inundation area and intertidal area	https://coast.noaa.gov/slr/#/layer/slr/5/- 13129306.174783863/3794179.6383960927/10/satellite/none/ 0.8/2050/interHigh/midAccretion
40	Vulnerabilities and Resilience	Potential Future Habitat	The Nature Conservancy	TNC Conserving California Coastal Habitat. Due to predicted sea level rise, these areas are important migration space for highly restricted habitats.	https://scc.ca.gov/2018/05/15/coastalassessment/
41	Vulnerabilities and Resilience	Coastal Habitat Vulnerability	The Nature Conservancy	TNC Conserving California Coastal Habitat. Due to predicted sea level rise, these areas are important migration space for highly restricted habitats.	https://scc.ca.gov/2018/05/15/coastalassessment/
42	Vulnerabilities and Resilience	Landscape Resilience - refugia	University of California, Davis	Areas where vegetation will not likely be stressed by climate change because the vegetation in those areas will likely experience climate conditions that are within the range of conditions they are currently found in in California.	https://www.conservationgateway.org/conservationbygeograph y/northamerica/unitedstates/oregon/science/pages/resilient- landscapes.aspx
43	Vulnerabilities and Resilience	Landscape Resilience - resilient areas	The Nature Conservancy California Science. 2015. Landscape Resilience to Climate Change.	An index that indicates the presence and accessibility of microhabitat options by quantifying both the permeability of the landscape and the diversity in potential "wetness" and "heat" based on topography.	https://www.conservationgateway.org/conservationbygeograph y/northamerica/unitedstates/oregon/science/pages/resilient- landscapes.aspx
44	Vulnerabilities and Resilience	Historic High Heat Days (100 degrees)	Union of Concerned Scientists	This analysis shows the rapid, widespread increases in extreme heat that are projected to occur across the country due to climate change.	https://www.ucsusa.org/resources/killer-heat-united-states-0
45	Vulnerabilities and Resilience	Projected High Heat Days (100 degrees, mid century, slow action)	Union of Concerned Scientists	This analysis shows the rapid, widespread increases in extreme heat that are projected to occur across the country due to climate change.	https://www.ucsusa.org/resources/killer-heat-united-states-0
46	Vulnerabilities and Resilience	Wildland-Urban Interface 2010/2017	US Forest Service	The wildland-urban interface (WUI) is the area where houses meet or intermingle with undeveloped wildland vegetation. This makes the WUI a focal area for human-environment conflicts such as wildland fires, habitat fragmentation, invasive species, and biodiversity decline.	https://doi.org/10.2737/RDS-2015-0012-2
47	Vulnerabilities and Resilience	Wildfire Risk to Communities	US Forest Service	Wildfire risk and likelihood	https://wildfirerisk.org/explore/0/06/
48	Context	California Coastal Zone	California Coastal Commission	This data depicts the California Coastal Commission's Coastal Zone Boundary for the State of California.	https://map.dfg.ca.gov/metadata/ds0990.html
49	Context/Water Resources	Water Service Districts	California Department of Water Resources	Identifies public water agencies in California.	https://gis.data.cnra.ca.gov/datasets/45d26a15b96346f1816d8ie187f8570d_0
50	Context	Open Space	California Protected Areas Database (CPAD)	The California Protected Areas Database (CPAD) contains GIS data about lands that are owned in fee and protected for open space purposes by over 1,000 public agencies or non-profit organizations.	https://www.calands.org/cpad/

	лосприи		<u> </u>	Data Layoro for infolacion	daly version (apacte 2
#	Theme	Data Name	Source	Description	Additional Information
51	Context	Land Cover	NLCD 2016	USGS and other partner agencies created and the National Land Cover Database to provide spatially explicit and reliable information on the Nation's land cover and land cover change.	https://www.mrlc.gov/data/nlcd-2016-land-cover-conus
52	Context	Land Use Imperial County	SCAG Open Data Portal	This is SCAG's 2016 land use dataset developed for the Final Connect SoCal, the 2020-2045 Regional Transportation Plan/Sustainable Communities Strategy (RTP/SCS), including general plan land use, specific plan land use, zoning code and existing land use.	https://gisdata-scag.opendata.arcgis.com/datasets/2016-land-use-information-for-imperial-county/explore?location=33.024680%2C-115.277764%2C10.35
53	Context	Land Use Los Angeles County	SCAG Open Data Portal	This is SCAG's 2016 land use dataset developed for the Final Connect SoCal, the 2020-2045 Regional Transportation Plan/Sustainable Communities Strategy (RTP/SCS), including general plan land use, specific plan land use and existing land use.	https://gisdata-scag.opendata.arcgis.com/datasets/2016-land-use-information-for-los-angeles-county/explore?location=33.815053%2C-118.299074%2C9.02
54	Context	Land Use Orange County	SCAG Open Data Portal	This is SCAG's 2016 land use dataset developed for the Final Connect SoCal, the 2020-2045 Regional Transportation Plan/Sustainable Communities Strategy (RTP/SCS), including general plan land use, specific plan land use and existing land use.	https://gisdata-scag.opendata.arcgis.com/datasets/2016-land-use-information-for-orange-county/explore?location=33.666961%2C-117.767034%2C10.90
55	Context	Land Use Riverside County	SCAG Open Data Portal	This is SCAG's 2016 land use dataset developed for the Final Connect SoCal, the 2020-2045 Regional Transportation Plan/Sustainable Communities Strategy (RTP/SCS), including general plan land use, specific plan land use and existing land use.	https://gisdata-scag.opendata.arcgis.com/datasets/2016-land-use-information-for-riverside-county/explore?location=33.751919%2C-116.055780%2C9.75
56	Context	Land Use San Bernardino County	SCAG Open Data Portal	This is SCAG's 2016 land use dataset developed for the Final Connect SoCal, the 2020-2045 Regional Transportation Plan/Sustainable Communities Strategy (RTP/SCS), including general plan land use, specific plan land use and existing land use.	https://gisdata-scag.opendata.arcgis.com/datasets/2016-land-use-information-for-san-bernardino-county/explore?location=34.828232%2C-115.949280%2C9.05
57	Context	Land Use Ventura County	SCAG Open Data Portal	This is SCAG's 2016 land use dataset developed for the Final Connect SoCal, the 2020-2045 Regional Transportation Plan/Sustainable Communities Strategy (RTP/SCS), including general plan land use, specific plan land use and existing land use.	https://gisdata-scag.opendata.arcgis.com/datasets/2016-land-use-information-for-ventura-county/explore?location=34.063512%2C-119.120837%2C9.34
58	Context	Census tracts	SCAG Open Data Portal	Census Tracts used in the 2010 United States Census. Last updated 01/2018.	https://gisdata-scag.opendata.arcgis.com/datasets/census- tracts-in-scag
59	Context	Green Region Initiative	SCAG Open Data Portal	This dataset is comprised of policy data, performance data, accompanying URL links on each data entry if available, and indicator category average data. The table of attributes contains data across 29 sustainability indicators, with upwards to 28,000 data entries.	https://gisdata-scaq.opendata.arcgis.com/datasets/green-region-initiative
60	Context	California Assembly Districts	SCAG Open Data Portal	California Assembly Districts, updated as of 10/2017.	https://gisdata-scag.opendata.arcgis.com/datasets/california-assembly-districts-scag-region
61	Context	California Senate Districts	SCAG Open Data Portal	California Senate Districts in the Southern California Association of Governments (SCAG) region, updated as of 10/2017.	https://gisdata-scag.opendata.arcgis.com/datasets/california- senate-districts-scag-region
				46 61 16/2017.	

Cai (Greenprint			Data Layers for Inclusion	July Version (update
#	Theme	Data Name	Source	Description	Additional Information
62	Context	SCAG regional council districts	SCAG Open Data Portal	Boundaries for the Southern California Association of Governments (SCAG) Regional Council districts. The Regional Council is SCAG's governing board, and it is made up of elected representatives from these 67 districts, each consisting of one or more cities in the region with approximately equal population and geographic continuity.	https://gisdata-scag.opendata.arcgis.com/datasets/regional- council-districts-scag-region
63	Context	SCAG sphere of influence	SCAG Open Data Portal	SCAG's 2016 sphere of influence for individual cities (November 2019 version), developed for the 2020 Regional Transportation Plan/Sustainable Communities Strategy (RTP/SCS). The dataset includes the sphere of influence for the 191 cities in the Southern California Association of Governments (SCAG) Region. The Sphere of Influence represents the geographic extent to which a city can expand by annexation.	https://gisdata-scag.opendata.arcgis.com/datasets/sphere-ofinfluence-scag
64	Context	SCAG subregions	SCAG Open Data Portal	Official subregional boundaries for the SCAG region. The file has been updated as of 06/12/2017.	https://gisdata-scag.opendata.arcgis.com/datasets/subregiorand-councils-of-government-scag-region
65	Context	SCAG supervisorial districts	SCAG Open Data Portal	Boundaries of the supervisorial districts within the Southern California Association of Governments (SCAG) region. This includes: Imperial County Supervisorial Districts, Los Angeles County Supervisorial Districts, Orange County Supervisorial Districts, Riverside County Supervisorial Districts, San Bernardino County Supervisorial Districts and Ventura County Supervisorial Districts.	https://gisdata- scag.opendata.arcgis.com/datasets/supervisorial-districts-sc region
66	Context	Air basins	SCAG Open Data Portal	This dataset includes the boundaries and names of the California air basins in the Southern California Association of Governments (SCAG) region, as defined in state statute and regulation as of October 2014. This dataset includes the boundaries and names of the California air basins in the Southern California Association of Governments (SCAG) region, as defined in state statute and regulation as of October 2014.	https://gisdata-scag.opendata.arcgis.com/datasets/air-basins scag-region
67	Context	Air districts	SCAG Open Data Portal	This dataset includes the boundaries and names of the California air pollution control and air quality management districts in the Southern California Association of Governments (SCAG) region, as defined in state statute and regulation as of October 2009.	https://gisdata-scag.opendata.arcgis.com/datasets/air-district scag-region
68	Context	City Boundaries	SCAG Open Data Portal	SCAG's 2016 city and county unincorporated area boundary data (November 2018 version), developed for the 2020 Regional Transportation Plan/Sustainable Communities Strategy (RTP/SCS). The dataset includes the boundaries for the 191 cities and 6 county unincorporated areas in the Southern California Association of Governments (SCAG) Region.	

Attachment: ATTACHMENT C - SoCal Greenprint Proposed Data Layer List (SoCal Greenprint Update)

California Congressional Districts, updated as of

SCAG Open Data Portal

Congressional districts

69

Context

https://gisdata-scag.opendata.arcgis.com/datasets/california-

congressional-districts-scag-region

July Version (update 2)

Attachment C - SoCal Greenprint Proposed Data Layer List Proposed Data Layers for Inclusion

SoCal Greenprint

	-reenprint	I=		Data Layers for inclusion	July Version (update 2
#	Theme	Data Name	Source	Description	Additional Information
70	Context	County Boundaries	SCAG Open Data Portal	County boundaries that make up the Southern California Association of Governments service area. These county boundaries are consistent with the LAFCO city boundaries as of 08/2016 (Ver. 1.0).	https://gisdata-scag.opendata.arcgis.com/datasets/county-boundaries-scag-region
71	Context	Zoning Imperial County	SCAG Open Data Portal	Countywide zoning code information (November 2016 version).	https://gisdata-scag.opendata.arcgis.com/datasets/2016-land-use-information-for-imperial-county/explore?location=33.024680%2C-115.277764%2C10.35
72	Context	Zoning Los Angeles County	SCAG Open Data Portal	Countywide zoning code information (November 2016 version).	https://gisdata-scag.opendata.arcgis.com/datasets/2016-land-use-information-for-los-angeles-county/explore?location=33.815053%2C-118.299074%2C9.02
73	Context	Zoning Orange County	SCAG Open Data Portal	Countywide zoning code information (November 2016 version).	https://gisdata-scag.opendata.arcgis.com/datasets/2016-land-use-information-for-orange-county/explore?location=33.666961%2C-117.767034%2C10.90
74	Context	Zoning Riverside County	SCAG Open Data Portal	Countywide zoning code information (November 2016 version).	https://gisdata-scag.opendata.arcgis.com/datasets/2016-land-use-information-for-riverside-county/explore?location=33.751919%2C-116.055780%2C9.75
75	Context	Zoning San Bernardino County	SCAG Open Data Portal	Countywide zoning code information (November 2016 version).	https://gisdata-scag.opendata.arcgis.com/datasets/2016-land-use-information-for-san-bernardino-county/explore?location=34.828232%2C-115.949280%2C9.05
76	Context	Zoning Ventura County	SCAG Open Data Portal	Countywide zoning code information (November 2016 version).	https://gisdata-scag.opendata.arcgis.com/datasets/2016-land-use-information-for-ventura-county/explore?location=34.063512%2C-119.120837%2C9.34
77	Environmental Justice, Equity, and Inclusion	CalEnviroScreen Pollution Burden	CA Office of Environmental Health Hazard Assessment	Pollution burden represents the potential exposures to pollutants and the adverse environmental conditions caused by pollution. The pollution burden indicators from CalEnviroScreen include ozone, particulate matter 2.5 (PM 2.5), diesel particulate matter, drinking water contaminant threats, pesticides, toxic releases, traffic impacts, cleanup sites, groundwater threats, hazardous waste, impaired waters, and solid waste.	https://oehha.ca.gov/calenviroscreen/report/calenviroscreen-30
78	Environmental Justice, Equity, and Inclusion	CalEnviroScreen Percentile	CA Office of Environmental Health Hazard Assessment	CalEnviroScreen is a statewide environmental health screening tool created by the California Office of Environmental Health Hazard Assessment (OEHHA) as part of the California Protection Agency's Environmental Justice Program. The tool aims to identify communities that are burdened by pollution from multiple sources and vulnerable to its effects. CalEnviroScreen 3.0 uses 20 indicators of pollution, environmental quality, and socieoeconomic and public health conditions.	https://oehha.ca.gov/calenviroscreen

SoCal Greenprint

Proposed Data Layers for Inclusion

July \	ersion ((update 2
--------	----------	-----------

Socal G	reenprint		Proposed	Data Layers for Inclusion	July Version (update 2)
#	Theme	Data Name	Source	Description	Additional Information
79	Environmental Justice, Equity, and Inclusion	Disadvantaged Communities	CA Office of Environmental Health Hazard Assessment	Disadvantaged communities in California are specifically targeted for investment of proceeds from the State's cap-and-trade program. These investments are aimed at improving public health, quality of life and economic opportunity in California's most burdened communities at the same time reducing pollution that causes climate change. These areas represent the 25% highest scoring census tracts in CalEnviroScreen 3.0, along with other areas with high amounts of pollution and low populations.	https://oehha.ca.gov/calenviroscreen/sb535
80	Environmental Justice, Equity, and Inclusion	Trails - CA State Parks	CA State Parks	CA state parks recreational routes	https://www.parks.ca.gov/?page_id=29682
81	Environmental Justice, Equity, and Inclusion	Toxic Release Inventory Facilities	California Department of Toxic Substances Control	Industrial and federal facilitiesthat report toxic chemical releases and pollution prevention activities to the Toxic Release Inventory (TRI) system. The Toxics Release Inventory (TRI) is a federal database that contains detailed information on nearly 650 chemicals and chemical categories that over 1,600 industrial and other facilities in the state manage through disposal or other releases, recycling, energy recovery, or treatment. The data are collected from these facilities by the U.S. Environmental Protection Agency.	https://gis.data.ca.gov/datasets/0094052fe5114e789f4f770406 035bf9 0?geometry=-118.957%2C33.657%2C- 117.694%2C34.056
82	Environmental Justice, Equity, and Inclusion	Publicly accessible recreational lands	California Protected Area Database (CPAD)	Open space that is publicly accessible and can be used for recreation.	https://www.calands.org/cpad/
83	Environmental Justice, Equity, and Inclusion	CA School Campus Database	California School Campus Database	of the lands used by public schools for educational purposes. It includes campus boundaries of schools with kindergarten through 12th grade instruction, as well as colleges, universities, and public community colleges. Each is accurately mapped at the assessor parcel level. CSCD is the first statewide database of this information and is available for use without restriction.	http://www.californiaschoolcampusdatabase.org/
84	Environmental Justice, Equity, and Inclusion	Park Access - no park within half- mile	California State Parks	Neighborhood areas that do not have a park within a half mile.	https://www.parksforcalifornia.org/parkaccess/?overlays1=parks%2Cnoparkaccess&overlays2=parks%2Cparksper1000
85	Environmental Justice, Equity, and Inclusion	Park Access - Park Acres per thousand	California State Parks	Ratio of park acres per thousand residents.	https://www.parksforcalifornia.org/parkaccess/?overlays1=parks%2Cnoparkaccess&overlays2=parks%2Cparksper1000

oCal (Greenprint		Proposed	Data Layers for Inclusion	July Version (update 2
#	Theme	Data Name	Source	Description	Additional Information
86	Environmental Justice, Equity, and Inclusion	Opportunities for affordable housing	California Tax Credit Allocation Committee	TCAC and HCD charged the Task Force with creating an opportunity map to identify areas in every region of the state whose characteristics have been shown by research to support positive economic, educational, and health outcomes for low-income families—particularly long-term outcomes for children. TCAC intended to adopt this map into its regulations, which it eventually 2 did in December 2017, to accompany new policies aimed at increasing access to highopportunity areas for families with children in housing financed with 9% Low Income Housing Tax Credits (LIHTCs). For this reason, the Task Force designed this map and the methodology behind it with the funding infrastructure for the 9% LIHTC program (e.g., geographic competition, a separate funding pool for rural applicants), as well as that of key HCD funding programs such as the Multifamily Housing Program, in mind.	
87	Environmental Justice, Equity, and Inclusion		Gopalakrishnan et al. 2018. Air quality and human health impacts of grasslands and shrublands in the United States. Atmospheric Environment 182: 193-199.	Contribution of vegetation to sequester NO2 to reduce its pollution impacts.	https://www.sciencedirect.com/science/article/abs/pii/S1352231 018301936 (Data available through request)
88	Environmental Justice, Equity, and Inclusion	Sequestration of PM2.5 by vegetation (g/yr)	Gopalakrishnan et al. 2018. Air quality and human health impacts of grasslands and shrublands in the United States. Atmospheric Environment 182: 193-199.	Contribution of vegetation to sequester PM2.5 to reduce its pollution impacts.	https://www.sciencedirect.com/science/article/abs/pii/S1352231 018301936 (Data available through request)

				ed Data Layers for Inclusion	July Version (update
#	Theme	Data Name	Source	Description	Additional Information
89	Environmental Justice, Equity, and Inclusion	Historic Redlining	Homeowners Loan Corporation	The Home Owners' Loan Corporation (HOLC) was created in the New Deal Era and trained many home appraisers in the 1930s. The HOLC created a neighborhood ranking system infamously known today as redlining. Local real estate developers and appraisers in over 200 cities assigned grades to residential neighborhoods. These maps and neighborhood ratings set the rules for decades of real estate practices. The grades ranged from A to D. A was traditionally colored in green, B was traditionally colored in blue, C was traditionally colored in yellow, and D was traditionally colored in red. A (Best): Always upper- or upper-middle-class White neighborhoods that HOLC defined as posing minimal risk for banks and other mortgage lenders, as they were "ethnically homogeneous" and had room to be further developed. B (Still Desirable): Generally nearly or completely White, U.Sborn neighborhoods that HOLC defined as "still desirable" and sound investments for mortgage lenders. C (Declining): Areas where the residents were often working-class and/or first or second generation immigrants from Europe. These areas often lacked utilities and were characterized by older building stock. D (Hazardous): Areas here often received this grade because they were "infiltrated" with "undesirable populations" such as Jewish, Asian, Mexican, and Black families. These areas were more likely to be close to industrial areas and to have older housing.	

Proposed Data Lavers for Inclusion

#	Greenprint Theme	Data Name	Source	Data Layers for Inclusion Description	July Version (update
#	Theme	Data Name	Source	Description	Additional information
				Banks received federal backing to lend money for mortgages based on these grades. Many banks simply refused to lend to areas with the lowest grade, making it impossible for people in many areas to become homeowners. While this type of neighborhood classification is no longer legal thanks to the Fair Housing Act of 1968 (which was passed in large part due to the activism and work of the NAACP and other groups), the effects of disinvestment due to redlining are still observable today. For example, the health and wealth of neighborhoods in Chicago today can be traced back to redlining (Chicago Tribune). In addition to formerly redlined neighborhoods having fewer resources such as quality schools, access to fresh foods, and health care facilities, new research from the Science Museum of Virginia finds a link between urban heat islands and redlining (Hoffman, et al., 2020). This layer comes out of that work, specifically from University of Richmond's Digital Scholarship Lab. More information on sources and digitization process can be found on the Data and Download and About pages.	
90	Environmental Justice, Equity, and Inclusion	Trails - LA County	LA County	Location of trails in LA County	https://egis-lacounty.hub.arcgis.com/datasets/trails- 1/explore?location=33.805000%2C-118.295000%2C9.03
91	Environmental Justice, Equity, and Inclusion	National Historic Trails	National Park Service	National Historic Trails	Pacific Crest Trail: https://services5.arcgis.com/ZldHa25efPFpMmfB/ArcGIS/reervices Juan Bautista de Anza: https://nps.maps.arcgis.com/home/item.html?id=7b92e04de4f269ba620e7540f9dbb Old Spanish NHT: https://nps.maps.arcgis.com/home/item.html?id=a4205715e343638cfbc74ef128482d
92	Environmental Justice, Equity, and Inclusion	Trails - Orange County	Orange County Public Works	Orange County Parks trails	https://data- ocpw.opendata.arcgis.com/datasets/a75cdbabf08e41e49dra4479e1061a_0
93	Environmental Justice, Equity, and Inclusion	Trails - Riverside County	Riverside County Parks	Trail System	https://documentcloud.adobe.com/link/track?uri=urn%3Aaa 3Ascds%3AUS%3A17ec701b-1afd-45cd-a584- c5f937f0bcc0#pageNum=14
94	Environmental Justice, Equity, and Inclusion	Priority growth areas	SCAG	Priority Growth Areas (PGAs) are designated areas prioritized for new development based on established criteria (e.g. infrastructure, location, market) in the 2020 Connect SoCal Plan. PGAs follow the principles of center focused placemaking and are locations where many Connect SoCal strategies can be fully realized. PGA's account for only 4 percent of region's total land area, but implementation of SCAG's	https://maps.scag.ca.gov/scaggis/rest/services/HousingElets/Priority_Growth_Areas/MapServer

_	
pdate	
orint U	
Greent	
SoCal (
List (9	
Laver	
Data	
posed	
int Pro	
reenpr	
oCal G	
C - S	
HMENT	
TTAC	
nent: ⊿	
Attachr	

#	Theme	Data Name	Source	Description	Additional Information
				recommended growin strategies will rielp these areas accommodate 64 percent of forecasted household growth and 74 percent of forecasted employment growth between 2016 and 2045. This more compact form of regional development, if fully realized, can reduce travel distances, increase mobility options, improve access to workplaces, and conserve the region's resource areas.	Maps available starting on page 35 of Chapter 3 in Connect SoCal: https://scag.ca.gov/sites/main/files/file- attachments/0903fconnectsocal-03-plan.pdf
95	Environmental Justice, Equity, and Inclusion	Native American Reservations	SCAG Open Data Portal	This dataset contains the boundaries for the Native American Reservations in the six counties in the Southern California Association of Governments (SCAG) region, as defined by the United States Census Bureau.	https://gisdata-scaq.opendata.arcgis.com/datasets/native-american-reservations-scaq-region?geometry=- 126.166%2C32.279%2C-105.259%2C35.470
96	Environmental Justice, Equity, and Inclusion	Healthy Places Index	SCAG Open Data Portal	Dataset of Healthy Place Index (HPI) Total Percentile Ranking (0 for most - 100 for least) Advantaged for SCAG's Active Transportation Program (ATP) that contains Census tract level food access, retail density, park access, tree canopy coverage, and Healthy Places Index (HPI) score data of the SCAG region. Food access data for 2015 (data source: USDA FARA 2017) includes the percentage of the urban population residing less than 1/2 mile from a supermarket/large grocery store, or the percentage of the rural population living less than 1 mile from a supermarket/large grocery store. Retail density data (data source: EPA Smart Location Database 2010) includes the gross retail, entertainment, and education employment density (jobs/acre) on unprotected land. Park access data (data source: HCI/CalLands Database 2010) includes the percentage of population living within a half-mile of a park, open space, or beach. Tree canopy coverage data (data source: HCI/National Land Cover Database 2011) includes population-weighted percentage of census tract area with tree canopy coverage. The HPI score (version: December 2017) is composed of diverse non-medical economic, social, political and environmental factors that influence physical and cognitive function, behavior and disease. These factors are often called health determinants or social determinants of health and form the root causes of health advantage. Indicator data used for HPI comes from publicly available sources and is produced at a census tract level. The HPI score was derived from 8 domain scores, 25 Individual indicators + race/ethnicity percent (8057 CTs). HPI materials will be made freely available online for use by communities and public and private agencies. More info at: http://phasocal.org/ca-hpi/	https://gisdata-scag.opendata.arcgis.com/datasets/healthy-places-index-hpi-2017
97	Environmental Justice, Equity, and Inclusion	Communities of Concern	SCAG Open Data Portal	This dataset identifies "communities of concern," and is designated for SCAG's 2020 Regional Transportation Plan/Sustainable Communities Strategies (RTP/SCS) Environmental Justice Analysis Report.	https://gisdata- scag.opendata.arcgis.com/datasets/communities-of-concern

#	Theme	Data Name	Source	Description	Additional Information
#	Theme	Data Name	Source	Description	Additional information
98	Environmental Justice, Equity, and Inclusion	Environmental Justice Areas	SCAG Open Data Portal	Environmental Justice (EJ) areas in the SCAG region. The data was created using the base year 2016 data at the level of SCAG Tier 2 TAZs. EJ Area TAZs were identified if they had a higher concentration of minority population or households in poverty than is seen in the greater SCAG region.	https://gisdata- scag.opendata.arcgis.com/datasets/environmental-justice- areas1/explore?location=34.203500%2C- 116.714600%2C8.42
99	Environmental Justice, Equity, and Inclusion	Proposed and Existing Bikeways	SCAG Open Data Portal	SCAG Regional Bikeway Shapefile (RBS) contains proposed and existing bikeways, defined by class, within the SCAG region.	https://gisdata-scag.opendata.arcgis.com/datasets/bike-routes scag-region
100	Environmental Justice, Equity, and Inclusion	High Quality Transit Areas (2016)	SCAG Open Data Portal	High Quality Transit Areas (HQTAs) in the SCAG Region for the year 2016, updated as of February 2020.	https://gisdata-scag.opendata.arcgis.com/datasets/high-quality transit-areas-hqta-2016-scag-region
101	Environmental Justice, Equity, and Inclusion	Transit Priority Areas (2016)	SCAG Open Data Portal	Transit Priority Areas (TPAs) in the SCAG Region for the year 2016, updated as of February 2020. Transit Priority Area (TPA) means an area within one-half mile of a major transit stop that is existing or planned, if the planned stop is scheduled to be completed within the planning horizon included in a Transportation Improvement Program adopted pursuant to Section 450.216 or 450.322 of Title 23 of the Code of Federal Regulations.	https://maps.scag.ca.gov/scaggis/rest/services/SB743/TPAoverlaySP/MapServer/2
102	Environmental Justice, Equity, and Inclusion	High Quality Transit Areas (2045)	SCAG Open Data Portal	High Quality Transit Areas (HQTAs) in the SCAG Region for plan year 2045, updated as of February 2020. High Quality Transit Areas (HQTAs) is within one half-mile of a well-serviced transit stop or a transit corridor with 15-minute or less service frequency during peak commute hours.	https://gisdata-scag.opendata.arcgis.com/datasets/high-quality transit-areas-hqta-2045-scag-region
103	Environmental Justice, Equity, and Inclusion	Transit Priority Areas (2045)	SCAG Open Data Portal	Transit Priority Areas (TPAs) in the SCAG Region for plan year 2045, updated as of February 2020. Transit Priority Area (TPA) means an area within one-half mile of a major transit stop that is existing or planned, if the planned stop is scheduled to be completed within the planning horizon included in a Transportation Improvement Program adopted pursuant to Section 450.216 or 450.322 of Title 23 of the Code of Federal Regulations.	https://maps.scag.ca.gov/scaggis/rest/services/HousingElements/Priority_Growth_Areas/MapServer/3

SoCal Greenprint

Proposed Data Layers for Inclusion

July Version (update 2)

nent: ATTACHMENT C - SoCal Greenprint Proposed Data Layer List (SoCal Greenprint Update)		
Cal Gree	*%20and%2	posed Data Layer List (SoCal Greenprint Update)
nent: ATTACHMENT C - SoCal Gre	f148119934	enprint Pro
Attachn		Attachment: ATTACHMENT C - SoCal Gre

#	Theme	Data Name	Source	Description	Additional Information
104	Environmental Justice, Equity, and Inclusion	Urban Displacement	The Urban Displacement Project	UDP's Displacement Typologies use housing and demographic data from the US Census, as well as real estate market data from Zillow to classify a metropolitan area's census tracts into eight distinct categories. Each category represents a stage of neighborhood change, although should not be taken to represent a linear trajectory or to predetermine neighborhood outcomes. Instead, typologies allow practitioners and researchers to see patterns in their regions over a specified time period, and are meant to start conversations about how policy interventions and investment could respond and support more equitable development. UDP's typologies are divided into 9 categories that may be generalized into three broad groups: displacement, gentrification, and exclusion. Because UDP findings indicate that displacement precedes gentrification, the first two typologies on the chart below indicate tracts that are in danger or are currently experiencing a loss in low income households. Following Displacement, the next three categories indicate the danger of gentrification, indicated by both	https://github.com/ereifsnyder/displacement-typologies/blob/main/code/SCAG_DT/Displacement%20and%2 OGentrification%20Typologies.md
105	Environmental	National Forest System Trails	US Forest Service	demographic and housing market changes. Finally, the four categories in orange indicate exclusivity, indicating difficulty for low income households to enter a tract. Forest Service system trails	https://data.fs.usda.gov/geodata/edw/datasets.php
	Justice, Equity, and Inclusion				
106	Environmental Justice, Equity, and Inclusion	Trails - Ventura County	Ventura County Resource Management Agency	Hiking Trails	https://venturacountyactiveoutdoors- vcitsqis.hub.arcgis.com/apps/e29c75fe083b46e284f148119934 e8f8/explore
107	Habitat and Biodiversity	Important bird areas	Audubon	The objective of this project was to digitally map the boundaries of Audubon California's Important Bird Areas (IBA). Existing Important Bird Areas identify critical terrestrial and inland water habitats for avifauna, in particular, habitat that supports rare, threatened or endangered birds and/or exceptionally large congregations of shorebirds and/or waterfowl. The digitization of Important Bird Areas represents an important first step in conservation planning of these critical habitats using GIS. For more information, visit: http://docs.audubon.org/sites/default/files/documents/a uduboncalifornia_gtr_iba_200812.pdf	https://www.audubon.org/important-bird-areas
108	Habitat and Biodiversity	Fish Passage Barriers - Total	CA Department of Fish and Wildlife	Fish passage barriers are barriers that prevent the movement of aquatic species that travel from the ocean to freshwater to breed. Barriers can be structures like dams, road crossings, culverts, or other structures that prevent the movement of fish.	https://map.dfg.ca.gov/metadata/ds0069.html

SoCal Greenprint

Proposed Data Layers for Inclusion

July Version	(update	2
--------------	---------	---

#	Theme	Data Name	Source	Description Description	Additional Information
109	Theme Habitat and Biodiversity	Data Name Wildlife Movement Barrier Priorities	CA Department of Fish and Wildlife	This dataset represents barriers to terrestrial wildlife movement in California that are high priority for remediation, as identified by the California Department of Fish and Wildlife (CDFW) in March 2020. CDFW divides the state into six administrative Regions. CDFW staff in each Region identified linear segments of infrastructure that currently present barriers to wildlife populations in their jurisdiction. In doing so, the Regions used all available empirical information in their possession, including existing connectivity and road crossing studies, collared-animal movement data, roadkill observations, and professional expertise. The dataset represents the ten highest priority barriers identified in each region. Additional information can be found in this report: http://nrm.dfg.ca.gov/FileHandler.ashx?DocumentID=1 78511	https://tnc.maps.arcgis.com/home/item.html?id=4b5afe427fc44 3f3aacccb1f192794fa
110	Habitat and Biodiversity	Vernal pools	CA Department of Fish and Wildlife	Vernal pools are seasonal depressional wetlands that are covered by shallow water for variable periods from winter to spring, but may be completely dry for most of the summer and fall. These wetlands range in size from small puddles to shallow lakes and are usually found in a gently sloping plain of grassland.	https://map.dfg.ca.gov/metadata/ds0948.html
111	Habitat and Biodiversity	Fish Passage Barriers - Priority	CA Department of Fish and Wildlife	Human-made barriers to salmonid migration, including road-stream crossings, irrigation diversions, and dams, that have been deemed priorities for removal by the California Department of Fish and Wildlife based on significance to fish migration. Migration passage impediments and delays affect both adult and juvenile fish. Given the magnitude and severity of barriers and the decline of salmonid populations, reconnecting isolated stream habitat is an important priority for the restoration of impaired anadromous salmon and steelhead stocks. The Passage Assessment Database (PAD) is an ongoing map-based inventory of known and potential barriers to anadromous fish in California, compiled and maintained through a cooperative interagency agreement.	https://www.calfish.org/ProgramsData/HabitatandBarriers/CaliforniaFishPassageAssessmentDatabase.aspx
112	Habitat and Biodiversity	Species Biodiversity Rank	CA Department of Fish and Wildlife ACE	Species Biodiversity Summaries combine the three measures of biodiversity developed for ACE into a single metric. These three measures include: 1) native species richness, which represents overall native diversity of all species in the state, both common and rare, as well as climate vulnerable species and important game and sport fish species; 2) rare species richness, which represents diversity of rare species; and, 3) irreplaceability, which is a weighted measure of endemism that highlights areas that support unique species of limited range.	https://wildlife.ca.gov/Data/Analysis/ACE

the conservation community.

(from Gonzalez et al. 2015)].

private lands with no public access.

California Air Resources

California Conservation

California Department of

California Protected Area

Cornell Lab of Ornithology

Water Resources

Easements Database

Board

SoCal Greenprint

113

114

115

116

117

118

Theme

Habitat and

Biodiversity

Wildland Carbon

Conservation Easements

Groundwater Dependent

recreation/conservation organization Database (CPAD)

Ecosystems

Land owned by

eBird

	Proposed Data Layers for Inclusion July Version (update 2)				
Data Name	Source	Description	Additional Information		
Database (CNDDB)	Wildlife CA Natural	The California Natural Diversity Database (CNDDB) is a product of the California Department of Fish and Wildlife's Biogeographic Data Branch (BDB). The	https://wildlife.ca.gov/Data/CNDDB	1fg)	

https://nature.berkeley.edu/battleslab/wp-

available through request)

https://www.calands.org/cced/

https://www.calands.org/cpad/

https://ebird.org/home

indicators-of-gdes/

content/uploads/2015/03/Gonzalez-et-al.-2015.pdf (Data

https://groundwaterresourcehub.org/sgma-tools/mapping-

CNDDB is both a manual and computerized library of the status and locations of California's rare species and natural community types. The CNDDB includes in its data all federally and state listed plants and animals, all species that are candidates for listing, all species of special concern, and those species that are considered "sensitive" by government agencies and

Total carbon density. This raster includes values for

[carbon density of wildland Above-Ground Live

CCED is a GIS database defining easements and

Groundwater Dependent Ecosystems are defined

Land that is protected for its recreation and

under the Sustainable Groundwater Management Act

(SGMA) as "ecological communities or species that depend on groundwater emerging from aquifers or on groundwater occurring near the ground surface."

conservation benefits by a recreation or conservation

eBird data document bird distribution, abundance,

habitat use, and trends through checklist data collected within a simple, scientific framework. Birders enter when, where, and how they went birding, and then fill out a checklist of all the birds seen and heard

deed-based restrictions on private land. These restrictions limit land uses to those compatible with maintaining it as open space. Lands under easement may be actively farmed, grazed, forested, or held as nature reserves. Easements are typically held on

pixels that are croplands. Units: Metric tons carbon/ha

vegetation (Metric Tons Carbon/ha) note: biomass to carbon conversion factor is 0.47 g carbon/g biomass

pdate)	
print U	
Green	
(SoCal	
r List	
aye.	
Data L	
peso	
Prog	
print	
Gree	
SoCal	
င်	
CHMENT	
ATTA(
Attachment:	
⋖	

organization.

during the outing.

SoCal Greenprint

Proposed Data Layers for Inclusion

July Version (update 2)

#	Theme	Data Name	•	Description	Additional Information
#	THEINE	Data Name	Source	Description	Additional information
119	Habitat and Biodiversity	Antelope Valley RCIS Cores and Linkages	Desert Mountains Conservation Authority, and Antelope Valley Regional Conservation Investment Strategy Steering Committee	The RCIS area was divided into 15 core habitat areas and 18 landscape linkages for connecting the habitat core areas (or connecting to habitat outside the RCIS area). The habitat core areas and landscape linkages were identified using the conservation values maps from each of the three species groups, the habitat connectivity maps for large and small species, the landscape intactness map, the protected lands map, and the climate stability and climate refugia maps. The core habitat areas (cores) are large, contiguous patches of habitat with higher conservation value, and the linkages are important swaths of habitat that link the cores together to allow species to move and disperse between the habitat core areas and to areas outside of the RCIS area.	https://nrm.dfg.ca.gov/FileHandler.ashx?DocumentID=175455&inline
120	Habitat and Biodiversity	Soil Carbon	Hengl et al. 2017	The carbon content in soil organic matter from microorganisms, root exudates, decomposed organisms, and soil biota. Soil organic carbon storage is summarized to a depth of 30cm.	https://journals.plos.org/plosone/article?id=10.1371/journal.pon e.0169748
121	Habitat and Biodiversity	HerpMapper Occurrence Data	НегрМаррег	Occurence data for amphibians and reptiles collected by citizen science observations.	https://www.herpmapper.org/
122	Habitat and Biodiversity	iNaturalist	iNaturalist - a joint initiative between the CalAcademy of Science and the National Geographic Society	iNaturalist is a citizen science app that allows individuals to record species observations. Observations were downloaded from the Global Biodiversity Information Facility in February 2020.	https://www.inaturalist.org/
123	Habitat and Biodiversity	Hotspots of species requiring mitigation - pending transit projects	Patrick Huber - UC Davis	Cumulative hectares of suitable habitat in a 25-hectare region for species that may be impacted by proposed transportation projects in the next two decades. These species have some regulatory protective status that requires compensatory action to mitigate development impacts.	https://tnc.box.com/s/npy1yj3x4h3qozzg3k5dtg8dfoxx91no

SoCal Greenprint

Proposed Data Lavers for Inclusion

oCal (Greenprint		Proposed	Data Layers for Inclusion	July Version (update 2
#	Theme	Data Name	Source	Description	Additional Information
124	Habitat and Biodiversity	South Coast Missing Linkages	South Coast Missing Linkages	The South Coast Missing Linkages project is a comprehensive plan for a regional network that would maintain and restore critical habitat linkages between existing reserves. These linkages form the backbone of a conservation strategy for southern California where the whole would be greater than the sum of the parts. South Coast Missing Linkages is a highly collaborative inter-agency effort to identify and conserve the highest-priority linkages in the South Coast Ecoregion. Partners include South Coast Wildlands, National Park Service, U.S. Forest Service, California State Parks, The Wildlands Conservancy, The Resources Agency, California State Parks Foundation, The Nature Conservancy, Santa Monica Mountains Conservancy, Resources Legacy Foundation, Conservation Biology Institute, San Diego State University Field Stations Program, Environment Now, Mountain Lion Foundation, and the Zoological Society of San Diego's Conservation and Research for Endangered Species, among others. Cross-border alliances have also been formed with Pronatura, Universidad Autonoma de Baja California, Terra Peninsular, and Conabio, in recognition of our shared vision for ecological connectivity across the border into Baja.	
125	Habitat and Biodiversity	Resilient Connected Network (All)	The Nature Conservancy	We combined the sites and linkages identified by the combination of resilience, flow, and biodiversity into a single network. The network is designed to represent resilient examples all the characteristic environments of the region while maximizing amount of diversity contained within in them and the natural flow that connects them. By building the network around the natural flows and pathways that allow species populations to shift and expand and then identifying representative resilient sites situated within those pathways, the network is specifically configured to sustain biological diversity while allowing nature to	https://storymaps.arcgis.com/stories/86c89e79e9bf405cac71a71a0fd93590 https://www.nature.org/en-us/what-we-do/our-priorities/protect-water-and-land/land-and-water-stories/climate-resilient-network/ https://maps.tnc.org/resilientland/

SoCal Greenprint

Proposed Data Layers for Inclusion

July Version (update 2)

#	Theme	Data Name	Source	Description Description	Additional Information
126	Habitat and	Mojave Desert Ecoregional	The Nature Conservancy	This dataset presents the results of an analysis to	https://journals.plos.org/plosone/article?id=10.1371/journal.pon
120	Biodiversity	Assessment	The Nature Conservancy	characterize the distribution of conservation values	e.0207678
	Diodiversity	Assessment		across the Mojave Desert Ecoregion. Using an	<u>c.0207070</u>
				ecoregional planning approach followed worldwide by	
				The Nature Conservancy and its partners, we identified	
				a suite of conservation targets (521 species, 44	
				ecological systems, and seeps and springs are the	
				focus of the plan) and set quantitative conservation	
				goals for each target. We also characterized land-use	
				impacts across the desert, such as roads, urban areas,	
				and agricultural uses. We then used Marxan	
				conservation planning software to help identify and	
				map the relative conservation value of lands across	
				the region for meeting the stated conservation goals.	
				Our analysis involved dividing the entire Mojave Desert	
				Ecoregion into one-square-mile (259-hectare) planning	
				units, synthesizing spatially-explicit information on the	
				conservation targets and anthropogenic disturbance	
				found in each planning unit, and then using this	
				information to identify the relative value of each	
				planning unit in meeting our conservation goals. High	
				conservation value was attributed to areas with low	
				levels of disturbance and unique conservation target	
				occurrences or high concentrations of target occurrences.	
				occurrences.	
127	Habitat and	West Mojave Least Conflict	The Nature Conservancy	This is a final summary result of an analysis conducted	https://www.scienceforconservation.org/assets/downloads/Wes
	Biodiversity	Assessment		by The Nature Conservancy to implement the	t-Mojave-Assessment-2012.pdf
				recommendations outlined by environmental NGOs in	
				the white paper "Renewable Siting Criteria for California Desert Conservation Area" dated June 29,	
				2009. We identified data sources to represent areas	
				that are high conflict based on that white paper as well	
				as land use conditions that might enable least conflict	
				siting for solar development. This grid is a combination	
				of the land use disturbance categories and the spatial	
				scale of conflict factors to use as the draft "Matrix" of	
				areas based on the relative conflict. See report for full	
				sources. For complete methods and inputs, see the	
				associated report, entitled: Solar Energy Development	
				in the Western Mojave Desert: Identifying Areas of	
				Least Environmental Conflict for Siting and a	
				Framework for Compensatory Mitigation of Impacts.	
128	Habitat and	Coastal Conservation Strategy	The Nature Conservancy	This report assesses whether a coastal area is	https://scc.ca.gov/2018/05/15/coastalassessment/
	Biodiversity		Conserving CA Coastal	vulnerable, resilient, adaptive, or other. We measure	
			Habitat	the resilience of coastal areas to climate change and	
				vulnerability to the impacts of climate change. This	
				dataset identifies opportunities for conservation strategies to maintain coastal habitat area in the face	
				of sea level rise.	
				0. 000 10701 1100.	

SoCal Greenprint

Proposed Data Layers for Inclusion

July Version (update 2)

		Data Nama	•	Data Layers for inclusion	Additional Information
#	Theme	Data Name	Source	Description	Additional Information
129	Habitat and Biodiversity	Connectivity	The Nature Conservancy Omniscape	Borrowing principles of resistance and flow from electrical engineering, The Nature Conservancy in California mapped ecological connectivity throughout the state. Omniscape is a novel approach that applies a "moving window" to Circuitscape to enable a wall-to-wall characterization of the contribution of all areas to a connected landscape. It avoids the need to designate core areas and instead, it requires only three parameters which address the following questions: Where are animals moving from and to? How will they respond to various levels of human disturbance? And how far are they likely to go?	https://omniscape.codefornature.org/#/analysis-tour 3
130	Habitat and Biodiversity	Urban tree carbon	UC Davis Statewide Assessment of Urban Forests Project to the California Fire Urban and Community Forestry Program	The estimated amount of carbon (measured in Metric Tons of CO2-equivalent) stored in street trees in urban areas.	https://escholarship.org/uc/item/8r83z5wb
131	Habitat and Biodiversity	National Wetlands Inventory	US Fish and Wildlife Service	"The US FWS National Wetlands Inventory (NWI) is a publicly available resource that provides detailed information on the abundance, characteristics, and distribution of US wetlands. NWI data are used by natural resource managers, within the US FWS and throughout the Nation, to promote the understanding, conservation and restoration of wetlands" (USFS)	https://www.fws.gov/wetlands/
132	Water Resources	Wells and Change in Groundwater Level	CA Department of Water Resources	This dataset depicts change in groundwater level at selected monitoring locations (wells) between two specified years, by season. Change values represent change in groundwater level (elevation) by year and season (fall or spring). Other information on the monitoring location is also included. Positive values indicate groundwater has risen (groundwater surface elevation has increased) from the early year to the late year, while negative values indicate groundwater level surface has fallen (decreased in elevation) from the early year to the late year. Water level monitoring locations and measurements used are selected based on measurement date and well construction information, where available, and approximate groundwater levels in the unconfined to uppermost semi-confined aquifers. For more information on this service, please contact gis@water.ca.gov	https://gis.water.ca.gov/arcgis/rest/services/Geoscientific/i08 GroundwaterLevelChangeSeasonal Points/FeatureServer/0
133	Water Resources	Hydrogeologically Vulnerable areas	CA State Water Board	Areas over aquifers where soil or rock conditions enable higher rates of recharge and therefore make the aquifer more vulnerable (or susceptible) to surface contaminants.	https://www.waterboards.ca.gov/gama/docs/hva_map_table.pdf

SoCal Greenprint

Proposed Data Layers for Inclusion

ormation waterboards.ca.gov/portal/home/index.h
votorboarda oa gay/partal/bama/inday bi
waterboards.ca.gov/portal/nome/index.m
gov/Programs/Groundwater-
lletin-118/Critically-Overdrafted-Basins
gov/Programs/Groundwater-
sin-Prioritization

#	Theme	Data Name	Source	Description	Additional Information
134	Water Resources	Points of diversion	CA Water Resources Control Board	Points of Diversion (PODs) are locations where water is being drawn from a surface water source such as a stream or river. Each water right registered with the California State Water Resources Control Board's Division of Water Rights includes an identified point of diversion. Ground water extraction points (such as water supply wells) are generally not included in this dataset.	https://gispublic.waterboards.ca.gov/portal/home/index.html
135	Water Resources	Overdrafted groundwater basins	California Department of Water Resources	The Sustainable Groundwater Management Act (SGMA) directs the Department of Water Resources (DWR) to identify groundwater basins and subbasins in conditions of critical overdraft. As defined by SGMA, "A basin is subject to critical overdraft when continuation of present water management practices would probably result in significant adverse overdraft-related environmental, social, or economic impacts." Overdraft occurs where the average annual amount of groundwater extraction exceeds the long-term average annual supply of water to the basin. Effects of overdraft can include seawater intrusion, land subsidence, groundwater depletion, and/or chronic lowering of groundwater levels.	https://water.ca.gov/Programs/Groundwater- Management/Bulletin-118/Critically-Overdrafted-Basins
136	Water Resources	Priority Groundwater Basins	California Department of Water Resources	California Statewide Groundwater Elevation Monitoring priority basins are determined by the California Department of Water Resources (CDWR) according to the following criteria: overlying population, projected growth of overlying population; public supply wells; total wells; overlying irrigated acreage; reliance on groundwater as the primary source of water; impacts on the groundwater, including overdraft, subsidence, saline intrusion, and other water quality degradation; and any other information determined to be relevant by CDWR.	https://water.ca.gov/Programs/Groundwater- Management/Basin-Prioritization
137	Water Resources	Adjudicated groundwater basins	California Department of Water Resources	Priority Groundwater basins, in combination with adjudicated areas which have existing governance and oversight in place, account for 98 percent of the pumping (20 million acre-feet), 83 percent of the population (25 million Californians), and 88 percent of all irrigated acres (6.7 million acres) within the state's groundwater basins. Twenty-one of these basins were previously identified as Critically Overdrafted.	https://water.ca.gov/Programs/Groundwater- Management/Basin-Prioritization
138	Water Resources	Water Quality Index from the Relative Stream Health Index	California Integrated Assessment of Watershed Health - US Environmental Protection Agency	The water quality index includes information about stream conductivity, stream nitrate concentration, and stream turbidity.	https://www.mywaterquality.ca.gov/monitoring council/healthy streams/docs/ca hw report 111213.pdf

SoCal Greenprint

Proposed Data Layers for Inclusion

July Version (update 2)

#	Theme	Data Name		Description	Additional Information
139	Water Resources	Naturalness of Active River Areas	California Integrated Assessment of Watershed Health - US Environmental Protection Agency	Those parts of the Active River Area that are still in a natural or semi-natural condition and are assumed to contribute to healthy river/stream function and water-related ecosystem services. These parts include the material contribution areas, the meander belts, the floodplains, and riparian wetlands of a river or stream. The degree of naturalness is used as an indicator of watershed health in the California Integrated Assessment of Watershed Health.	https://www.epa.gov/sites/production/files/2015- 11/documents/ca_hw_report_111213_0.pdf
140	Water Resources	Mapped Stream Course	National Hydrography Dataset - US Geological Survey	Mapped stream courses showing streams, rivers, and other linear water bodies.	https://www.usgs.gov/core-science-systems/ngp/national- hydrography
141	Water Resources	Pollutant Loading (Greater LA County)	The Nature Conservancy	A unitless Pollutant Loading metric was created by summing estimated loading for fecal coliform, Total Copper (Cu), Total Lead (Pb) and Total Zinc (Zn) for land use polygons within each Census Block. Fecal coliform and metals were chosen because they are common pollutants for which Total Maximum Daily Loads are in place in the Los Angeles Region and they are indicative of exposure risk to humans and instream organisms respectively. The metric doesn't provide information related to absolute loading, but rather makes relative comparisons between blocks based on land use.	https://doi.org/10.1016/j.ufug.2021.127300
142	Water Resources	Municipal drinking water supply watersheds	The Nature Conservancy	Using public sources of data, TNC mapped the surface drinking water sources (rivers, reservoirs, lakes, etc.) for 30 million (80%) of California's residents and the watersheds that supply water to those sources. This report evaluates the protection status and health of the watershes supplying drinking water.	https://www.nature.org/media/california/california drinking- water-sources-2012.pdf
143	Water Resources	Flow modification	U.S. Geological Survey	This dataset estimates the probability of streamflow modification for every stream segment in the coterminous U.S. The assessment is based on the integration, modeling, and synthesis of monitoring data collected by the USGS and the U.S. Environmental Protection Agency at more than 7,000 streams and rivers across the conterminous United States from 1980 to 2014.	https://www.sciencebase.gov/catalog/item/5cab5419e4b0c3b0 0650cbd4
144	Water Resources	Impaired waterbodies - 303d listed water bodies	US Environmental Protection Agency	The term "303(d) list" or "list" is short for a state's list of impaired and threatened waters (e.g. stream/river segments, lakes). States are required to submit their list for EPA approval every two years. For each water on the list, the state identifies the pollutant causing the impairment, when known. In addition, the state assigns a priority for development of Total Maximum Daily Loads (TMDL) based on the severity of the pollution and the sensitivity of the uses to be made of the waters, among other factors (40 C.F.R. §130.7(b)(4)).	https://www.epa.gov/waterdata/waters-geospatial-data-downloads#CurrentStateGeospatialData

SoCal Greenprint

Proposed Data Layers for Inclusion

July Version (update 2)

	- I comprime			T	day voidin (apadio 2)
#	Theme	Data Name	Source	Description	Additional Information
145	Water Resources	Impaired waterways - 303d listed streams	US Environmental Protection Agency	The term "303(d) list" or "list" is short for a state's list of impaired and threatened waters (e.g. stream/river segments, lakes). States are required to submit their list for EPA approval every two years. For each water on the list, the state identifies the pollutant causing the impairment, when known. In addition, the state assigns a priority for development of Total Maximum Daily Loads (TMDL) based on the severity of the pollution and the sensitivity of the uses to be made of the waters, among other factors (40 C.F.R. §130.7(b)(4)).	https://www.epa.gov/waterdata/waters-geospatial-data-downloads#CurrentStateGeospatialData
146	Water Resources	Watersheds HUC10	US Geological Survey	The United States is divided and sub-divided into successively smaller hydrologic units which are classified into four levels: regions, subregions, accounting units, and cataloging units. The hydrologic units are arranged or nested within each other, from the largest geographic area (regions) to the smallest geographic area (cataloging units). Each hydrologic unit is identified by a unique hydrologic unit code (HUC) consisting of two to eight digits based on the four levels of classification in the hydrologic unit system.	https://www.sciencebase.gov/catalog/item/5696a727e4b03967 5d00a4ef
147	Water Resources	Groundwater Recharge	US Geological Survey	Water that penetrates below the root zone, infiltrating soils and potentially replenishing aquifers.	https://ca.water.usgs.gov/projects/reg_hydro/basin- characterization-model.html
148	Water Resources	Surface Water Quality Monitoring sites	US Geological Survey	The U.S. Geological Survey's (USGS) National Water Information System (NWIS) is a comprehensive and distributed application that supports the acquisition, processing, and long-term storage of water data. Nationally, USGS surface-water data includes more than 850,000 station years of time-series data that describe stream levels, streamflow (discharge), reservoir and lake levels, surface-water quality, and rainfall. The data are collected by automatic recorders and manual field measurements at installations across the Nation.	https://maps.waterdata.usgs.gov/mapper/index.html
149	Water Resources	Groundwater quality monitoring sites	US Geological Survey	The USGS National Water Information System (NWIS) contains extensive water data for the nation. The Groundwater database consists of more than 850,000 records of wells, springs, test holes, tunnels,drains, and excavations in the United States. Available site descriptive information includes well location information such as latitude and longitude, well depth, and aquifer. The USGS annually monitors groundwater levels in thousands of wells in the United States. Groundwater level data are collected and stored as either discrete field-water-level measurements or as continuous time-series data from automated recorders.	https://maps.waterdata.usgs.gov/mapper/index.html
150	Water Resources	Runoff	US Geological Survey	Water that flows over the surface of the land into streams and rivers	https://ca.water.usgs.gov/projects/reg hydro/basin- characterization-model.html

oCal (oCal Greenprint Proposed Data Layers for Inclusion July Version (up					
#	Theme	Data Name	Source	Description	Additional Information	
151	Habitat and Biodiversity	Areas of Conservation Emphasis (ACE), version 3.0, Terrestrial Connectivity	California Department of Fish and Wildlife	The Terrestrial Connectivity dataset is one of the four key components of the California Department of Fish and Wildlife's (CDFW) Areas of Conservation Emphasis (ACE) suite of terrestrial conservation information along with terrestrial Biodiversity, Significant Habitats, and Climate Resilience. The Terrestrial Connectivity dataset summarizes information on terrestrial connectivity by ACE hexagon including the presence of mapped corridors or linkages and the juxtaposition to large, contiguous, natural areas. This dataset was developed to support conservation planning efforts by allowing user to spatially evaluate the relative contribution of an area to terrestrial connectivity based on the results of statewide, regional, and other connectivity analyses.	https://wildlife.ca.gov/Data/Analysis/ACE	
152	Habitat and Biodiversity	Areas of Conservation Emphasis (ACE), version 3.0, Species Biodiversity	California Department of Fish and Wildlife	Species Biodiversity Summaries combine the three measures of biodiversity developed for ACE into a single metric. These three measures include: 1) native species richness, which represents overall native diversity of all species in the state, both common and rare, as well as climate vulnerable species and important game and sport fish species; 2) rare species richness, which represents diversity of rare species; and, 3) irreplaceability, which is a weighted measure of endemism that highlights areas that support unique species of limited range.	https://wildlife.ca.gov/Data/Analysis/ACE	
153	Habitat and Biodiversity	Areas of Conservation Emphasis (ACE), version 3.0, Terrestrial Native Species Richness	California Department of Fish and Wildlife	Native species richness is a measure of species biodiversity, and is one measurement used to describe the distribution of overall species biodiversity in California for the California Department of Fish and Wildlife (CDFW) Areas of Conservation Emphasis Project (ACE). Other measures of terrestrial species biodiversity included in the ACE terrestrial biodiversity summary are rare species richness and terrestrial endemism. Here, native species richness represents a count of the total number of native terrestrial species potentially present in each hexagon based on species range and distribution information. This dataset depicts the distribution of richness of all native species in the state, both common and rare. The data can be used to view patterns of species diversity, and to identify areas of highest native richness across the state and in each ecoregion. Users can view a list of species that contribute to the richness counts for each hexagon.	https://wildlife.ca.gov/Data/Analysis/ACE	
154	Habitat and Biodiversity	Coachella Valley Multiple Species Habitat Conservation Plan	Coachella Valley Conservation Commission	The Coachella Valley Multiple Species Habitat Conservation Plan is a shared regional vision for balanced growth to conserve Coachella Valley's natural resources while also building a strong economy vital to our future.	https://www.cvmshcp.org/	
155	Habitat and Biodiversity	Desert Renewable Energy Conservation Plan	Bureau of Land Management	The Desert Renewable Energy Conservation Plan (DRECP) is focused on 10.8 million acres of public	https://www.blm.gov/programs/planning-and-nepa/plans-in- development/california/desert-renewable-energy-conservation-	

Attachment: ATTACHMENT C - SoCal Greenprint Proposed Data Layer List (SoCal Greenprint Update)

lands in the desert regions of seven California counties plan - Imperial, Inyo, Kern, Los Angeles, Riverside, San

160

Habitat and

Biodiversity

Upper Santa Ana River Wash

Habitat Conservation Plan

Cal C	Greenprint		Proposed	d Data Layers for Inclusion	July Version (update
#	Theme	Data Name	Source	Description	Additional Information
				Bernardino, and San Diego. It is a landscape-level plan that streamlines renewable energy development while conserving unique and valuable desert ecosystems and providing outdoor recreation opportunities.	https://navigator.blm.gov/data?keyword=DRECP
156	Habitat and Biodiversity	Los Angeles County Significant Ecological Areas	Los Angeles County	Significant Ecological Areas (SEA) are officially designated areas within LA County with irreplaceable biological resources. The SEA Program objective is to conserve genetic and physical diversity within LA County by designating biological resource areas that are capable of sustaining themselves into the future.	https://planning.lacounty.gov/site/sea/
157	Habitat and Biodiversity	Lower Colorado River Multi-Species Conservation Program	Bureau of Reclamation	The Lower Colorado River Multi-Species Conservation Program (LCR MSCP) was created to balance the use of the Colorado River water resources with the conservation of native species and their habitats. The program works toward the recovery of species currently listed under the Endangered Species Act (ESA). It also reduces the likelihood of additional species listings.	https://www.lcrmscp.gov/
158	Habitat and Biodiversity	Conservation Assessment of Orange County	Orange County Transportation Authority	Priority Conservation Areas identified for the Conservation Assessment of Orange County, CA, complete by the Conservation Biology Institute for the Orange County Transportation Authority in 2009. Priority Conservation Areas (PCAs) identify lands based on biological criteria.	https://consbio.org/products/reports/conservation-assessmen of-orange-county (Data available through request)
159	Habitat and Biodiversity	Orange County Habitat Conservation Plan	Natural Communities Coalition	The County of Orange Environmental Management Agency (EMA) has prepared a Natural Community Conservation Plan and Habitat Conservation Plan (NCCP/HCP) for the Central and Coastal Subregion of the County of Orange. The NCCP/HCP was prepared in cooperation with the California Department of Fish and Game and U.S. Fish and Wildlife Service. The primary goal of the NCCP/HCP is to protect and manage habitat supporting a broad range of plant and animal populations that now are found within he Central and Coastal Subregion.	https://occonservation.org/about-ncc/

Attachment: ATTACHMENT C - SoCal Greenprint Proposed Data Layer List (SoCal Greenprint Update)

habitat enhancement.

The Upper Santa Ana River Wash Habitat

Conservation Plan (Wash Plan) is the culmination of two decades of coordination among Task Force partners to develop an integrated approach to permit and mitigate construction and maintenance activities within the Wash area, including water conservation, wells and water infrastructure, aggregate mining, transportation, flood control, agriculture, trails, and

San Bernardino Valley

Water Conservation District

https://www.sbvwcd.org/santa-ana-wash-plan

SoCal G	Greenprint		Proposed	Data Layers for Inclusion	July Version (update 2)
#	Theme	Data Name	Source	Description	Additional Information
161	Habitat and Biodiversity	USFWS Threatened & Endangered Species Active Critical Habitat	U.S. Flsh and Wildlife Service	Spatial data for active proposed and final critical habitat for FWS only and Joint FWS/NMFS threatened and endangered species. ECOS is a FWS-sponsored platform for FWS data. The ECOS critical habitat online mapper includes (some, not all of the) proposed and final critical habitat for species listed as Threatened and Endangered by the FWS, or that are jointly managed by FWS/NMFS.	https://ecos.fws.gov/ecp/report/table/critical-habitat.html
162	Habitat and Biodiversity	Western Riverside Habitat Conservation Plan	Riverside County Environmental Programs Division (EPD)	The Western Riverside County Multiple Species Habitat Conservation Plan (WR-MSHCP) is a comprehensive, multi-jurisdictional Habitat Conservation Plan (HCP) focusing on conservation of species and their associated habitats in Western Riverside County. The overall goal of this plan is to maintain biological and ecological diversity within a rapidly urbanizing region. The MSHCP allows Riverside and its Cities to better control local land-use decisions and maintain a strong economic climate in the region while addressing the requirements of the state and federal Endangered Species Acts.	https://rctlma.org/epd/WR-MSHCP
163	Habitat and Biodiversity	Integrated Regional Conservation and Development	California Strategic Growth Council and the California Biodiversity Council	RePlan is a core component of the California Strategic Growth Council's (SGC) Integrated Regional Conservation and Development (IRCAD) initiative. This online tool supports the development and implementation of a sustainable and balanced vision for regional conservation and economic development. RePlan integrates the latest environmental, social, and economic data with analytic and reporting tools to allow users to identify optimal locations for implementing California's conservation, resource management and development objectives. This tool helps to align regional planning and management activities in light of State and regional conservation, development, equity and resilience goals.	

SoCal Greenprint

Proposed Data Layers for Inclusion

July \	ersion ((update	2
--------	----------	---------	---

50Cai C	reenprint	1		Data Layers for inclusion	July Version (update 2)
#	Theme	Data Name	Source	Description	Additional Information
164	Habitat and Biodiversity	USFS Ecosystem Services Assessment	United States Forest Service	Healthy forest ecosystems are ecological life-support systems. Forests provide a full suite of goods and services that are vital to human health and livelihood, natural assets we call ecosystem services. Many of these goods and services are traditionally viewed as free benefits to society, or "public goods" - wildlife habitat and diversity, watershed services, carbon storage, and scenic landscapes, for example. This project quantifies and economically values the following ecosystem services on the landscape: 1) Water quantity and quality, including watershed capacity to regulate erosion and sedimentation 2) Recreation opportunities 3) Carbon sequestration The project also evaluates the legal obligations and responsibilities of the Forest Service pertaining to air quality, biodiversity, energy and minerals, and cultural, tribal, and spiritual services.	https://www.fs.fed.us/wwetac/brief/landscapes-SEVA5.php_(Data available through request)
165	Environmental Justice, Equity, and Inclusion	Urban Heat Island, Air Temperature	University of California, Davis and the Forest Service Pacific Southwest Research Station	Urban Heat Island, Air Temperature is reported by high and medium urban heat island threat classes from the source report. Large urban areas often experience higher temperatures, greater pollution, and more negative health impacts during hot summer months, when compared to more rural communities. This phenomenon is known as the urban heat island. Heat islands are created by a combination of heat-absorptive surfaces (such as dark pavement and roofing), heat-generating activities (such as engines and generators), and the absence of vegetation (which provides evaporative cooling).	https://escholarship.org/uc/item/8r83z5wb
166	Environmental Justice, Equity, and Inclusion	Tree Equity Score	American Forests	The Tree Equity Score tool calculates a score for all 150,000 neighborhoods and 486 municipalities in urban America. Each score indicates whether there are enough trees for everyone to experience the health, economic and climate benefits that trees provide. The scores are based on how much tree canopy and surface temperature align with income, employment, race, age and health factors.	https://www.americanforests.org/our-work/tree-equity-score/

	А	В	С	D	E	F	G	Н	l
1	Name	Agency	Please choose the theme of the data set you would like to comment on:	Please choose the dataset you would like to comment on:	Please provide any comments or feedback you have on this data set.	Please choose the theme of the data set you would like to comment on:	Please choose the dataset you would like to comment on:	Please provide any comments or feedback you have on this data set.	Please choose the theme of the data set you would like to comment on:
	Melanie Schlotterbeck	Friends of Harbors, Beaches and Parks	Agriculture and Working Lands; Built Environment; Context; Environmental Justice, Equity and Inclusion; Habitat and Biodiversity; Vulnerabilities and Resilience; Water Resources	Ventura County SOAR	This is an important dataset because there are no NCCP lands in Ventura County. Ensuring this public/voter-approved measure is captured in the County is critical.	Built Environment	Public Transit Lines	This dataset helps SCAG identify and achieve other infill and refill sites across the region. This aligns with existing goals in the SCAG RTP/SCS and should be retained as the transit lines are already included in other SCAG maps.	Vulnerabilities & Resilience
2									

	А	J	K	L	М	N	0	Р	Q	R
	Name	Please choose the	Please provide any	Please choose the	Please choose the	Please provide any	Please choose the	Please choose the		Please choose the
		dataset you would like	comments or feedback	theme of the data set	dataset you would like	comments or feedback	theme of the data set	dataset you would like	comments or feedback	theme of the data set
		to comment on:	you have on this data	you would like to	to comment on:	you have on this data	you would like to	to comment on:	¥	you would like to
			set.	comment on:		set.	comment on:		set.	comment on:
1										
	Melanie	Landscape Resilience -	These types of data	Context	Open Space	This layer is something	Environmental Justice,	Historic Redlining;	In an era of division, this	Habitat & Biodiversity
	Schlotterbeck	resilient areas; Coastal	layers are critical to our			we, other non-profits,	Equity and Inclusion	Publicly Accessible	type of information,	
		Habitat Vulnerability;	collective understanding			agencies, Resource		Recreational Lands	while difficult to view, is	
		Potential Future Habitat;	of how climate change			Conservation Districts,			very helpful to	
		Sea Level Rise	impacts may impact			NCCP/HCP managers			understanding the	
			wildlife and their ability			and others have relied			historic inequities and	
			to move across			on and contribute to			injustices in our	
			ecosystems. The Nature			understand the whole			communities. To	
			Conservancy is a leader			picture of conservation			overcome JEDI issues,	
			in the field and this type			at a regional level. This			this data layer makes	
			of data makes available			layer is the work of			more informed decisions	
			science for the public			multiple organizations			possible about how	
			and non-profits like			and is being used by the			communities are	
			ours.; This layer is			30x30 Campaign with CA			structured.; This layer is	
			important because most			Natural Resources			extremely important	
			governmental agencies			Agency to identify areas			especially in the context	
			are unable to provide			that are already			of healthy, sustainable	
			this level of risk as it may			conserved. It is			communities. The	
			be perceived to infringe			extremely value baseline			Pandemic has proven we	
			on property rights. Non-			data.			need access to natural	
			profits don't have that						areas. This can be a	
			same constraint and can						resource for many	
			offer difficult to release						individuals and	
			information that helps						organizationseven	
			decision makers and						Cities as they plan their	
			planners understand the						Trail Master Plans and	
			vulnerabilities.; This						Recreation/Open Space	
2			layer is important to our						Elements.	

	А	S	Ţ	U	V	W	X	Υ	Z
	Name	Please choose the	Please provide any	Please choose the	Please choose the	Please provide any	Please rate your understanding	Do you have any questions or	The SoCal
		dataset you would like	comments or feedback	theme of the data set	dataset you would like	comments or feedback	of the SoCalGreenprint:	concerns about the goal of the	Greenprint will
1		to comment on:	you have on this data set.	you would like to comment on:	to comment on:	you have on this data set.		SoCal Greenprint?	include:
<u> </u>	Melanie	Connectivity; Resilient	Another cutting edge	Water Resources	Municipal Drinking	This is a data set created	 High	This goal meets the needs of many	The SoCal Greenprint
	Schlotterbeck	Connected Network	layer that emphasizes a		Water Supply	using publicly available		stakeholders.; This is a needed tool	would be useful in my
		(All); Important Bird	scientific approach to		Watersheds; Pollutant	data. It is a no-brainer to		•	workflow
		• • •	understanding the		Loading (Greater LA	include this as a regional		covers important topics and is	
		Recreation/Conservation	_		County)	asset to help manage		inclusive.; This is an excellent goal.;	
		Organization;	connectivity/chokepoint			our water resources		This tool will be widely used and we	
		Conservation	s. The Nature			across Southern		are grateful SCAG has undertaken	
		Easements; California	Conservancy's creation			Californiaespecially as		this effort.; Ensuring transparency in	
		Natural Diversity	and use of this layer			we continue to face		outcomes and improved assurances	
		Database (CNDDB);	adds credibility to the			drought conditions.; The		to builders is a thoughtful approach.;	
		Conservation	mapping effort for			Nature Conservancy has		This goal seems fair, transparency,	
		Assessment of Orange	wildlife connectivity.;			provided a useful and		accessible and inclusive to all	
		County	This comprehensive data			substantive layer that		stakeholders about to use the tool.;	
			set against assimilates			will help stormwater and		This goal is appropriate.; These goals	
			information on a			water managers, as well		are in line with what we would	
			scientific basis that			as transportation		expect of a Greenprint. Good job.; No	
			furthers the			planners and developers		concerns. This seems appropriate	
			understanding of climate			because water pollution		and overlaps the different urban and	
			resiliency, climate			issues must be		natural environments well.; No, these	
			mitigations, and the			addressed as projects		goals have been well thought out.;	
			future adaptations. The			are constructed. This		This tool will be a useful and modern	
			Nature Conservancy is a			information provides		way to evaluate proposals and	
			widely trusted,			important detail that can		identify ways to meet the RHNA goals	
			scientifically motivated			improve understanding		and conservation goals regionally.;	
			organization with			of water quality for the		The goal is completely appropriate	
			subject matter			region.		and this data layer, plus the others,	
			expertise.; Audubon is					are helpful to understanding the	
2			the trusted source for all					intersectionality of the natural and	

	Α	AA	AB	AC	AD	AE	AF	AG	АН
1	Name	If you think the SoCal Greenprint will be useful to you or your colleagues, please elaborate on potential use- cases or planning processes that you think the SoCal Greenprint could support?	If you have any concerns about the SoCal Greenprint, please share those concerns.	How would you like	to further engage with	n the development of that apply)	the SoCal Greenprint	? (Select all	Any additional comments or questions?
	Melanie Schlotterbeck	water quality impacts, but this layer specifically will help us target where we can support water clean up efforts.; We plan to use information from this Greenprint to update the OC Green Vision Map as it relates to species and movement corridor specifics.; We plan to use the Greenprint in developing mitigation opportunities for land use and transportation projects in conjunction with our agency partners.; Yes, we already have a Greenprint we use and this will allow better use of our time with data sources in one location.; Yes, as organizations evolve with the times and become more technologically savvythis tool will provide a framework that allows collaboration and learning across the spectrum and the region.; Yes, we are constantly trying to use the most recently tools provided to us. This is a great collaboration opportunity and allows the	process has been underway for 18 months and on the docket for five years SCAG should meet its commitment to finishing this task.; No concerns.;; No concerns.; The only concern is ensuring SCAG meets its mitigation requirements under CEQA and NEPA.; The Greenprint should be completed by the end of the year. It has had 18 months of input and is required by the environmental documents.; None.; I have no concerns about the Greenprint, but wish to see it	a webinar to get a deeper look at what the Greenprint is planned to be and	I would like to dive in with a deeper engagement and help with the development and planning of the Greenprint	Beta Tester before the Greenprint is	I would like to stay e informed about progress and release dates		This project is months from completion and The Nature Conservancy should be allowed to finish the work it is contracted to do. Democracy is built on public engagement and this tool allows for engagement.
2		about building healthier, more	project should						

	А	В	С	D	E	F	G	Н	I
1	Name	Agency	Please choose the theme of the data set you would like to comment on:	to comment on:	, ·	Please choose the theme of the data set you would like to comment on:	Please choose the dataset you would like to comment on:	Please provide any comments or feedback you have on this data set.	Please choose the theme of the data set you would like to comment on:
	Anonymous		Habitat and Biodiversity		Consider including Level IV ecoregions layer so that connectivity opportunities within ecoregions/ecosystems can be considered. Also important for planning things like regional native plant lists. https://www.epa.gov/eco-research/level-iii-and-iv-ecoregions-continental-united-states - Also consider adding watershed and subwatershed information based on USGS Hydrological Unit Codes (HUC 8 and HUC 12). Finally, consider adding historic and current indigenous community affiliation for each region (even rough or general, if available)				
3									

A	J	K	L	М	N	0	Р	Q	R
Name 1	dataset you would like to comment on:	comments or feedback you have on this data	Please choose the theme of the data set you would like to comment on:	dataset you would like to comment on:		theme of the data set	to comment on:	comments or feedback you have on this data	
Anonymous									
3									

Λ	S	т	U	V	W	X	V	7
Name	_	Places provide any	Please choose the	Please choose the			I	The SoCal
name	dataset you would like to comment on:	comments or feedback you have on this data	theme of the data set	dataset you would like to comment on:	Please provide any comments or feedback you have on this data set.	Please rate your understanding of the SoCalGreenprint:	Do you have any questions or concerns about the goal of the SoCal Greenprint?	Greenprint will include:
Anonymous						4		The SoCal Greenprint would be useful in my workflow

	А	AA	AB	AC	AD	AE	AF	AG	АН
1	Name	If you think the SoCal Greenprint will be useful to you or your colleagues, please elaborate on potential usecases or planning processes that you think the SoCal Greenprint could support?	If you have any concerns about the SoCal Greenprint, please share those concerns.	How would you like	to further engage with	the development of t that apply)	the SoCal Greenprint?	(Select all	Any additional comments or questions?
	Anonymous			I would like to attend a webinar to get a deeper look at what the Greenprint is planned to be and what it will look like	I would like to attend office hours to ask questions and make recommendations				
3									

	Α	В	<u> </u>	D	F	F	G	Н	l 1
	Name	Agency	Please choose the	Please choose the	Please provide any	Please choose the	Please choose the	Please provide any comments or	Please choose the
			theme of the data set	dataset you would like	comments or feedback	theme of the data set	dataset you would like		theme of the data set
				to comment on:		you would like to	to comment on:		you would like to
			comment on:		set.	comment on:			comment on:
1									
	Arthur Levine	Pitzer College Redford	Agriculture and Working	Community Gardens	The SoCal Greenprint				
		Conservancy	Lands		would make accessing				
					the wonderful				
					community garden				
					resources in and around				
					communities easier by				
					showing where gardens				
					already are. We will also				
					be able to identify where				
					gardens are more				
					successful and where we				
					can prioritize placing				
					more gardens as the				
					local food movement				
4					grows.				
-	Carmen Ramirez	County Supervisor	Environmental Justice,	CalEnviroScreen	This is a very important				
		7 - 1		Pollution Burden	tool to assess where the				
			, ,		sacrifice zones are and				
					where people, especially				
					vulnerable, including				
					children have already				
					been exposed to				
					pollution. Life long				
					health consequences				
					that we will all pay for.				
5									

	Α.	<u> </u>	14	ı		, i	1 ^			<u> </u>
	A	Diagon change the	None provide any	Diagon change the	M Diagon change the	N Diagon provide any	O Diagon shapes the	Places shapes the	Q Diagon provide any	None share the
	Name	Please choose the			Please choose the	Please provide any	Please choose the	Please choose the	Please provide any	Please choose the
		dataset you would like	comments or feedback	theme of the data set	dataset you would like			dataset you would like		
			you have on this data			you have on this data			you have on this data	
			set.	comment on:		set.	comment on:		set.	comment on:
1										
	Arthur Levine									
4										
	Carmen Ramirez									
5										

	А	S	Т	U	V	W	X	Y	Z
1	Name	dataset you would like to comment on:	comments or feedback you have on this data		Please choose the dataset you would like to comment on:	Please provide any comments or feedback you have on this data set.	Please rate your understanding of the SoCalGreenprint:	Do you have any questions or concerns about the goal of the SoCal Greenprint?	The SoCal Greenprint will include:
	Arthur Levine						3	Why hasn't this already been implemented? Seems like an ideal resource for any member of the public to get a better sense of their surroundings.	The SoCal Greenprint would be useful in my workflow
5	Carmen Ramirez						4	no	The SoCal Greenprint would be useful in my workflow

	1 4	1	1 45	1 40	A.D.	1 45	1 45	4.0	A
-	A	AA	AB	AC	AD	AE	AF	AG (Calast all	AH
1	Name	If you think the SoCal Greenprint will be useful to you or your colleagues, please elaborate on potential use- cases or planning processes that you think the SoCal Greenprint could support?	If you have any concerns about the SoCal Greenprint, please share those concerns.	How would you like	to further engage with	that apply)	tne SoCal Greenprint?		Any additional comments or questions?
	Arthur Levine	We can use it to prioritize lands for conservation and development and lands that will optimize our ability to sequester carbon and grow food locally.	ecosystem values that	a webinar to get a	I would like to attend office hours to ask questions and make recommendations	I would like to dive in with a deeper engagement and help with the development and planning of the Greenprint	Beta Tester before the Greenprint is launched		Thank you for your work.
5	Carmen Ramirez	obstacles, current and future in building in particular areas. Helps to avoid destruction of natural habitats which are shrinking and in danger which are	It is a tool with information, no one should be afraid of it if it is based on information available and comports with science.	with the development	informed about progress and release				

	А	В	С	D	E	F	G	н	I
1	Name	Agency	Please choose the theme of the data set you would like to comment on:	Please choose the dataset you would like to comment on:		Please choose the theme of the data set you would like to comment on:	Please choose the dataset you would like to comment on:	Please provide any comments or feedback you have on this data set.	Please choose the theme of the data set you would like to comment on:
	Christy Weir	Ventura Tree Alliance	Built Environment	City Urban Restriction Boundary (CURB) - Ventura County	Ventura County would benefit by tightening the urban boundaries. Too much sprawl.				
6									
	Claire Schlotterbeck	Hills For Everyone	Vulnerabilities and Resilience; Habitat and Biodiversity	Landscape Resilience - refugia; Historic Wildfire Perimeters; Fire Hazard Severity Zone	•		Assessment of Orange County; USFWS Threatened & Endangered Species Active Critical Habitat; Los Angeles County Significant Ecological Areas; Connectivity	The creation of this assessment tool was foundational to the success of the Regional Advanced Mitigation Program established by the Orange County Transportation Authority. Its use provides a more accurate picture of Orange County.; California is home to more than 2,100 endemic species and many of those are threatened and endangered. Understanding where those species survive and thrive is important to landowners and conservation practitioners alike.; This layer was recently updated by the County of Los Angeles and provides a very real view of the important lands within the County. It gives an understanding to the public of what the County thinks is important.; Ensuring there is accurate representation on the ground of connectivity issues, chokepoints, and priorities is critical to strategic decisions of those doing the land conservation work. Without connected	
7					housing in places known to burn frequentlyand at an unnatural pace.			landscapes our habitats and the species within them will die off due to trophic cascade and inbreeding	

	1	Δ	<u> </u>	17	ı	1.4	N.I.	1 2			ъ
	N I	A	Diagon change the	Places provide and	Diagon shapes the	M Diagon change the	N Diago provide any	O Diagon change the	Places shows the	Q Places provide any	Ricean shapes the
	IN	ame	Please choose the dataset you would like	Please provide any	Please choose the	Please choose the		Please choose the			Please choose the
						dataset you would like			dataset you would like		
				you have on this data			you have on this data			you have on this data	
				set.	comment on:		set.	comment on:		set.	comment on:
_1	1										
	Cł	rristy Weir									
6	5										
\vdash	_	aire									
	30	hlotterbeck									
7	7										

А	S	Т	U	V	W	X	Y	Z
Name	Please choose the	Please provide any	Please choose the	Please choose the		Please rate your understanding	Do you have any questions or	The SoCal
1	dataset you would like to comment on:	comments or feedback you have on this data	theme of the data set you would like to comment on:	dataset you would like to comment on:		of the SoCalGreenprint:	concerns about the goal of the SoCal Greenprint?	Greenprint will include:
Christy Weir						Low		I would not use the SoCal Greenprint, but have no concerns
Claire Schlotterbeck						High	I look forward to this tool being available to the public.; This tool is essential to the intersection of conservation, land use and transportation.; This goal is admirable and is well thought out.; SCAG has been an advocate for Regional Advanced Mitigation Programs and this tool, this data set too, will aid in that goal.; This work should be allowed to continue as promised in the Program EIR/EIS.; I'm concerned this mitigation measure will be ignored due to the BIA's efforts to dismantle the work in final months of the project.; I support the completion of the SoCal Greenprint.	The SoCal Greenprint would be useful in my workflow

А	AA	AB	AC	AD	AE	AF	AG	АН
Name 1	If you think the SoCal Greenprint will be useful to you or your colleagues, please elaborate on potential usecases or planning processes that you think the SoCal Greenprint could support?	If you have any concerns about the SoCal Greenprint, please share those concerns.	How would you like		n the development of the that apply)	he SoCal Greenprint?	(Select all	Any additional comments or questions?
Christy Weir	Ventura County SOAR (preserving agricultural land) has been beneficial and perhaps the Greenprint could encourage other counties to enact similar measures.		I would like to stay informed about progress and release dates					
6 Claire		•						
Schlotterbeck	areas that may be more vulnerable to climate impacts and allow us to focus on those geographies first.; Yes, it will continue to benefit our work on wildfire analysis in the Puente-Chino Hills Wildlife Corridor.; Yes, it will continue to benefit our work on wildfire analysis in the Puente-Chino Hills Wildlife Corridor.; This information builds on our existing wildfire studies completed for Chino Hills State Park, but now can help us identify risky lands in the Puente Hills.; Yes, we have already used this data set to help with prioritizing conservation lands with positional attributes.; Our work spans 12 cities in Southern California for that reason having ONE tool we can rely on for baseline information is helpful to our success regionally.; Our work spans four counties and this tool spans six. There is considerable overlapespecially as it relates to conservation planning. Understanding a broader picture will help us achieve our mission.; We've already identified critical choke points in our 31-mile long wildlife corridor. This Greenprint will aid in our effort to	RTP/SCS and PEIR. The work should be allowed to continue and be completed.	a webinar to get a deeper look at what the Greenprint is planned to be and what it will look like	Beta Tester before the Greenprint is launched				

	А	В	С	D	E	F	G	Н	ı
1	Name	Agency	Please choose the theme of the data set you would like to comment on:		comments or feedback you have on this data	Please choose the theme of the data set you would like to comment on:	Please choose the dataset you would like to comment on:	Please provide any comments or feedback you have on this data set.	Please choose the theme of the data set you would like to comment on:
8	Eduardo Mendoza	Population Dynamics Research Group	Environmental Justice, Equity and Inclusion	Pollution Burden	Is there going to be a layer on Superfundsites, urban oil well sites, Oil designated landuse in zoning codes, and general places needed for soil remediation such as gasstations, autobody shops, etc?				
	Eric Johnson	Puente-Chino Hills Task Force of the Sierra Club	Habitat and Biodiversity	Barrier Priorities	This data is crucial to our understanding to the movement of animals within corridors to understand what lands are important to protect.				
9		InterCanyon League	Vulnerabilities and Resilience	Communities	Within five weeks we have had two mandatory evacuations with substantial property damage to our residents' homes. This area is of vital interest.				

		А	J	K	L	M	N	0	Р	Q	R
	Na	me	Please choose the	Please provide any	Please choose the	Please choose the	Please provide any	Please choose the	Please choose the	Please provide any	Please choose the
			dataset you would like	comments or feedback	theme of the data set	dataset you would like	comments or feedback	theme of the data set	dataset you would like	comments or feedback	theme of the data set
				you have on this data			you have on this data		to comment on:	you have on this data	
				set.	comment on:		set.	comment on:		set.	comment on:
1											
	Edu	uardo Mendoza									
8	-	- 1-1									
	Eric	c Johnson									
9											
	Fra	ncesca Duff									
10											

	T	A	S	т	U	l v	W	Х	l v	7
<u> </u>	N		Please choose the	Please provide any	Please choose the	Please choose the	Please provide any	Please rate your understanding	Do you have any questions or	The SoCal
				comments or feedback			comments or feedback	of the SoCalGreenprint:	concerns about the goal of the	Greenprint will
				you have on this data		to comment on:	you have on this data		SoCal Greenprint?	include:
				-	comment on:		set.		'	
١.	1									
H	<u>'</u>	duardo Mendoza						2		I need to learn more
	-	dual do Melidoza						2		to decide
										to decide
ş	8									
H		ric Johnson						3	No.	The SoCal Greenprint
	-	10 301113011						3	140.	would not be useful to
										me, but could be
										useful to colleagues
										and partners
										and partners
,	ا ۵									
H	9	ranaasaa Dff						2	SoCal Croopprint resets the	The CoCal Creammint
		ancesca Duff							SoCal Greenprint meets the	The SoCal Greenprint
									requirements of the environmental	would be useful in my
									documents adopted in 2020 and	workflow
									should be completed as promised.	
_										
1	0									

	А	AA	АВ	AC	AD	AE	AF	AG	AH
1		please elaborate on potential use- cases or planning processes that you	If you have any concerns about the SoCal Greenprint, please share those concerns.				ne SoCal Greenprint?	(Select all	Any additional comments or questions?
0	Eduardo Mendoza								
8	Eric Johnson	to the movement of animals within corridors to understand what lands are important to protect and on which to avoid development.	the public has had ample opportunities	I would like to stay informed about progress and release dates					
10			I am worried that SCAG's reputation for a fair, transparent and inclusive process will be lost if it decides to	deeper look at what the Greenprint is	I would like to stay informed about progress and release dates				

А	В	С	D	Е	F	G	н	I
Name	Agency	Please choose the	Please choose the	Please provide any	Please choose the	Please choose the	Please provide any comments or	Please choose the
1			dataset you would like to comment on:	comments or feedback you have on this data set.	theme of the data set you would like to comment on:	dataset you would like to comment on:	feedback you have on this data set.	theme of the data set you would like to comment on:
Francis Appiah	Caltrans	Habitat and Biodiversity	Wildlife Movement Barrier Priorities					
11								
Helen Higgins	FHBP; Friends of Harbors, Beaches & Parks		-	A robust economic is the backbone of any well functioning society. California is especially blessed in resources to offer so many opportunities for agritourism. We need tools like Greenprint to identify, monitor & protect resources that enhance agritourism.; Water is the #1 resource in California. We are in a catch-22 as continued drought and increase in number & scope of wildfires result in expansion of both conditions. It's crucial to have as many tools as possible, like the Greenprint, to determine all factors that contribute to climatic water deficit. An all encompassing tool like Greenprint shortens		2018 Noise Data	As density increases in SoCal, noise level sharply rises. Greenprint can help decision makers to balance all elements of a community.	

A	ı	K	ı	М	N	0	р	Q	R
Name	Please choose the	Please provide any	Please choose the				Please choose the		Please choose the
rame	dataset vou would like	comments or feedback	theme of the data set	dataset you would like	comments or feedback			comments or feedback	
	to comment on:	you have on this data	vou would like to		you have on this data			you have on this data	
			comment on:			comment on:			comment on:
1									
Francis Appiah									
Trancis Applan									
11									
Helen Higgins									
110.011111881113									
12									
12									

А	S	Т	U	V	W	X	Υ	Z
Name	Please choose the	Please provide any	Please choose the	Please choose the	Please provide any	Please rate your understanding	Do you have any questions or	The SoCal
	to comment on:	comments or feedback you have on this data set.	you would like to comment on:	to comment on:	you have on this data set.	of the SoCalGreenprint:	concerns about the goal of the SoCal Greenprint?	Greenprint will include:
Francis Appiah						High	When will the Socal Greenprint officially available to the public?	The SoCal Greenprint would be useful in my workflow
Helen Higgins						4	No.; No. I understand and support 100% the goal summarized above.	The SoCal Greenprint would not be useful to me, but could be useful to colleagues and partners;The SoCal Greenprint would be useful in my workflow

Α	AA	AB	AC	AD	AE	AF	AG	AH
Name	be useful to you or your colleagues, please elaborate on potential use- cases or planning processes that you	If you have any concerns about the SoCal Greenprint, please share those concerns.						Any additional comments or questions?
Francis Appiah	Transportation will know what is out there during the project scope and develop various alternatives and mitigation of various resources that may be impacted.		I would like to attend a webinar to get a deeper look at what the Greenprint is planned to be and what it will look like	I would like to be a Beta Tester before the Greenprint is launched				
1								
Helen Higgins	Greenprint can provide decision makers, builders and park/open space advocates with multiple data points for making the best decisions for community growth WITHOUT negatively subjecting residents to excessive noise.; The Greenprint will be a vital reference source in the appropriate planning of housing, infrastructure and park/open space. Many environmental organizations are not opposed to development but want to strive for the PROPER balance of building and open space.	NOTIE.	I would like to attend a webinar to get a deeper look at what the Greenprint is planned to be and what it will look like					

	А	В	С	D	E	F	G	Н	I
1	Name	Agency	theme of the data set	to comment on:	comments or feedback you have on this data	Please choose the theme of the data set you would like to comment on:	Please choose the dataset you would like to comment on:	feedback you have on this data set.	Please choose the theme of the data set you would like to comment on:
	Jan Dietrick	Rincon-Vitova Insectaries	Agriculture and Working Lands	Monitoring Program	A highly significant dataset is the use of pesticides that 1) decrease soil ecology and carbon sequestration, 2) affect farmworkers, 3) accumulate in the food supply				
13									

	А	J	K	L	М	N	0	Р	Q	R
	Name	Please choose the		Please choose the	Please choose the	Please provide any	Please choose the	Please choose the		Please choose the
			comments or feedback		dataset you would like			dataset you would like		
		to comment on:	you have on this data		to comment on:	you have on this data		to comment on:	you have on this data	
			set.	comment on:		set.	comment on:		set.	comment on:
1										
	Jan Dietrick									
4 ~										
13	3 [

А	S	Т	U	V	W	Х	Υ	Z
Name	Please choose the dataset you would like to comment on:	comments or feedback you have on this data		to comment on:		Please rate your understanding of the SoCalGreenprint:	Do you have any questions or concerns about the goal of the SoCal Greenprint?	The SoCal Greenprint will include:
Jan Dietrick						3	·	

	Α	AA	AB	AC	AD	AE	AF	AG	AH
1	Name	If you think the SoCal Greenprint will be useful to you or your colleagues, please elaborate on potential use- cases or planning processes that you think the SoCal Greenprint could support?	If you have any concerns about the SoCal Greenprint, please share those concerns.	How would you like	to further engage with	h the development of t that apply)	the SoCal Greenprint?	P (Select all	Any additional comments or questions?
	Jan Dietrick	My company provides biological alternatives to toxic pesticides; I also advocate to stop the unnecessary use of toxic pesticides. It is hard when the data about use is two years old before available and impacts on climate as well as farmworker and public health are ignored by state agencies in the climate and environmental justice assumptions, plans and policies. An incredible blind spot.	The lack of attention to toxic pesticide use.		I would like to stay informed about progress and release dates				
13									

	А	В	С	D	E	F	G	Н	I
1	Name	Agency	Please choose the theme of the data set you would like to comment on:	Please choose the dataset you would like to comment on:	Please provide any comments or feedback you have on this data set.	Please choose the theme of the data set you would like to comment on:	Please choose the dataset you would like to comment on:	Please provide any comments or feedback you have on this data set.	Please choose the theme of the data set you would like to comment on:
	Jennifer Savage	San Clemente	Built Environment; Context	Boundary (CURB) - Ventura County	You should include the City's open space areas, where which a zone change to non-open space requires approval of the voters of San Clemente.	Context	Open Space	The source for this layer does not include all open space, specifically lands that are locally protected for open space. Does local protection not deserve the same protection that state protected lands deserve?	
14									
15	Jim Hines	Sierra Club	Habitat and Biodiversity	Barrier Priorities	A plan needs to be developed to guide land developments away from natural wildlife corridors				
16	Joan Taylor		Habitat and Biodiversity	Network (All)	It is very important. It should include areas designated for wildlife connectivity in the desert.				

	А	J	K	L	М	N	0	Р	Q	R
1	Name	dataset you would like to comment on:	comments or feedback you have on this data	theme of the data set	dataset you would like to comment on:	comments or feedback you have on this data		dataset you would like to comment on:	comments or feedback you have on this data	
	Jennifer Savage									
14	Jim Hines									
15	Joan Taylor									

	Α	S	Т	U	V	W	Х	Y	Z
1	Name	dataset you would like to comment on:	comments or feedback you have on this data		Please choose the dataset you would like to comment on:		Please rate your understanding of the SoCalGreenprint:		The SoCal Greenprint will include:
	Jennifer Savage						High	Context should include all open space data of protected lands, not just CPAD lands.; Concern: the data does not contain city level data.	would be useful in my
14	Jim Hines						4		The SoCal Greenprint would be useful in my workflow
15	Joan Taylor						4	USA	The SoCal Greenprint would be useful in my workflow

	А	AA	AB	AC	AD	AE	AF	AG	АН
1	Name	be useful to you or your colleagues, please elaborate on potential use- cases or planning processes that you	If you have any concerns about the SoCal Greenprint, please share those concerns.	How would you like t	o further engage with	n the development of t that apply)	he SoCal Greenprint?	(Select all	Any additional comments or questions?
14	Jennifer Savage		opportunity to protect biological resources	I would like to attend office hours to ask questions and make recommendations					
15	Jim Hines	decisions by decision makers		I would like to stay informed about progress and release dates					
	Joan Taylor	Planning for development in the desert		I would like to stay informed about progress and release dates					

	А	В	С	D	E	F	G	Н	I
1	Name	Agency	theme of the data set	dataset you would like to comment on:		Please choose the theme of the data set you would like to comment on:	Please choose the dataset you would like to comment on:	Please provide any comments or feedback you have on this data set.	Please choose the theme of the data set you would like to comment on:
	Julie Coffey	UCI Nature		Linkages; Important Bird Areas; Wildlife Movement Barrier Priorities	This would be an invaluable tool for us to have access to as we think about improving linkages to our own reserves to bolster isolated animal populations.; I would use this dataset to inform land use and management decisions.; Repairing habitat connectivity is an essential piece of retaining ecosystem integrity, resilience, and biodiversity in Orange County as we face unprecedented challenges. I would use this layer to help inform land and habitat management decisions and priorities.				
17									

А	J	K	L	М	N	0	Р	Q	R
Name	Please choose the		Please choose the	Please choose the	Please provide any		Please choose the		Please choose the
		comments or feedback		dataset you would like				comments or feedback	
	to comment on:	you have on this data			you have on this data			you have on this data	
		set.	comment on:		set.	comment on:		set.	comment on:
1									
Julie Coffey									
17									

	А	S	Т	U	V	W	Х	Y	Z
1	Name	Please choose the dataset you would like to comment on:	comments or feedback you have on this data		to comment on:		Please rate your understanding of the SoCalGreenprint:	Do you have any questions or concerns about the goal of the SoCal Greenprint?	The SoCal Greenprint will include:
	Julie Coffey						3; 4	I think this is an excellent and exciting tool and an invaluable step in the right direction. For too long we have let development steer regional planning processes, with little regard for livability for all people and minimal thought of the impact on wild neighbors. Envisioning a greener future feels very needed right now, when what many see in the future is increasing fires, droughts, and heat waves.	would be useful in my
17									

	А	AA	AB	AC	AD	AE	AF	AG	AH
1	Name	If you think the SoCal Greenprint will be useful to you or your colleagues, please elaborate on potential use- cases or planning processes that you think the SoCal Greenprint could support?	If you have any concerns about the SoCal Greenprint, please share those concerns.	How would you like	to further engage with	n the development of t that apply)	he SoCal Greenprint	? (Select all	Any additional comments or questions?
	Julie Coffey	county.; Biodiversity layers such as this one would be highly useful in determining priority areas for restoration or mitigation, and conservation around	dragging their feet		I would like to attend office hours to ask questions and make recommendations	I would like to dive in with a deeper engagement and help with the development and planning of the Greenprint	Beta Tester before the Greenprint is	I would like to stay informed about progress and release dates	
17									

	А	В	С	D	E	F	G	Н	ı
1	Name	,	Please choose the theme of the data set you would like to comment on:	dataset you would like to comment on:	comments or feedback you have on this data			Please provide any comments or feedback you have on this data set.	Please choose the theme of the data set you would like to comment on:
		-		Park Access - Park Acres per Thousand		Habitat and Biodiversity		I have been a birder and volunteer surveyor of areas in OC since 1995 and submit all my data to eBird to aid in their conservation efforts and understanding of bird distribution and status	
19 20	María Elena Ramirez		Context	City Urban Restriction Boundary (CURB) - Ventura County		Context	Zoning - Ventura County		

	A	1	K	1	М	N	0	P	Q	R
	Name	Please choose the	Please provide any	Please choose the			Please choose the	Please choose the		Please choose the
		dataset you would like	comments or feedback	theme of the data set	dataset you would like	comments or feedback		dataset you would like	comments or feedback	theme of the data set
		to comment on:	you have on this data	you would like to		you have on this data			you have on this data	
			set.	comment on:		set.	comment on:		set.	comment on:
1										
	Lena Yee Hayashi									
10										
18	_									
	María Elena									
	Ramirez									
10										
19										
20										

		А	S	Т	U	V	W	X	Υ	Z
	Na	ame	Please choose the	Please provide any	Please choose the	Please choose the	Please provide any	Please rate your understanding	Do you have any questions or	The SoCal
			dataset you would like	comments or feedback	theme of the data set		comments or feedback	of the SoCalGreenprint:	concerns about the goal of the	Greenprint will
			to comment on:	you have on this data		to comment on:	you have on this data		SoCal Greenprint?	include:
				set.	comment on:		set.			
1										
	Le	na Yee Hayashi						4		The SoCal Greenprint
										would be useful in my
										workflow
10	,									
18	_	aría Flanc						2		I nood to leave vees
		aría Elena						2		I need to learn more
	Ka	ımirez								to decide
10										
19 20										
20)									

Name	If you think the SoCal Greenprint will	16						
	be useful to you or your colleagues, please elaborate on potential use-	If you have any concerns about the SoCal Greenprint, please share those concerns.	How would you like t		the development of t that apply)	he SoCal Greenprint?	•	Any additional comments or questions?
Lena Yee Hayashi	to put time into to protect from destruction.; Too often open space and degraded habitats are developed in heavily urban areas because low income housing is the critical issue. However, quality of life in those urban areas should be the priority, More housing makes for denser populated communities. Natural, passive parks in areas of open space provide the opportunity to enjoy fresh air and good health by getting out to explore within walking distance of their homes. Specifically the area at the mouth of the Santa Ana River which is the only open space left in the adjacent cities of Costa Mesa, Huntington Beach and Newport Beach.; Purchase, restore and maintain coastal wetlands, riparian and upland habitats especially where there are	in Orange County that are important for birds as described in Important Bird Areas of California by Dan Cooper. I would hope SoCal Greenprint will make sure such areas are protected, restored and maintained, as birds indicate how healthy the habitats are,; Concern that the mouth of the Santa Ana River will be further developed and destroy the environmentally and ecologically valuable 1,000 acres at the mouth of the SAR.; There is always the concern that the little open space and degraded habitats	a webinar to get a deeper look at what the Greenprint is planned to be and					
María Elena Ramirez 9			a webinar to get a deeper look at what the Greenprint is planned to be and				to stay informed about progress	
	8 María Elena	to put time into to protect from destruction.; Too often open space and degraded habitats are developed in heavily urban areas because low income housing is the critical issue. However, quality of life in those urban areas should be the priority, More housing makes for denser populated communities. Natural, passive parks in areas of open space provide the opportunity to enjoy fresh air and good health by getting out to explore within walking distance of their homes. Specifically the area at the mouth of the Santa Ana River which is the only open space left in the adjacent cities of Costa Mesa, Huntington Beach and Newport Beach.; Purchase, restore and maintain coastal wetlands, riparian and upland habitats especially where there are endangered and species of concern, both flora and fauna.	to put time into to protect from destruction.; Too often open space and degraded habitats are developed in heavily urban areas because low income housing is the critical issue. However, quality of life in those urban areas should be the priority, More housing makes for denser populated communities. Natural, passive parks in areas of open space provide the opportunity to enjoy fresh air and good health by getting out to explore within walking distance of their homes. Specifically the area at the mouth of the Santa Ana River which is the only open space left in the adjacent cities of Costa Mesa, Huntington Beach and Newport Beach.; Purchase, restore and maintain coastal wetlands, riparian and upland habitats especially where there are endangered and species of concern, both flora and fauna. María Elena Ramirez	to put time into to protect from destruction; Too often open space and degraded habitats are developed in heavily urban areas because low income housing is the critical issue. However, quality of life in those urban areas should be the priority, More housing makes for denser populated communities. Natural, passive parks in areas of open space provide the opportunity to enjoy fresh air and good health by getting out to explore within walking distance of their homes. Specifically the area at the mouth of the Santa Ana River which is the only open space left in the adjacent cities of Costa Mesa, Huntington Beach and Newport Beach.; Purchase, restore and maintain coastal wetlands, riparian and upland habitats especially where there are endangered and species of concern, both flora and fauna. María Elena Ramirez to put time into to protect from destruction; Too often open space and degraded habitats are important for birds as described in Important Bird Areas of California by Dan What it will look like to be and what it will look like to be and what it will look like to attend a re important for birds as described in Important Bird Areas of California by Dan What it will look like to be and what it will look like to deeper look at what the Greenprint is planned to be and what it will look like to attend are important for birds as described in Important Bird Areas of California by Dan What it will look like to be and what it will look like to attend are important for birds as described in Important Bird Areas of California by Dan What it will look like to be and what it will look like to attend are important for the ferenprint is planned to be and what it will look like are important for California by Dan What it will look like to attend are important for California by Dan What it will look like to attend are important for California by Dan What it will look like to attend are important for California by Dan What it will look like to be and what it will look like are important for California by Dan What it will loo	to put time into to protect from destruction.; Too often open space and degraded habitats are developed in heavily urban areas because low income housing is the critical issue. However, quality of life in those urban areas should be the priority, More housing makes for denser populated communities. Natural, passive parks in areas of open space provide the opportunity to enjoy fresh air and good health by getting out to explore within walking distance of their homes. Specifically the area at the mouth of the Santa Ana River which is the only open space left in the adjacent cities of Costa Mesa, Huntington Beach and Newport Beach.; Purchase, restore and maintain coastal wetlands, riparian and upland habitats especially where there are endangered and species of concern, both flora and fauna. María Elena Ramirez María Elena Ramirez	to put time into to protect from destruction.; Too often open space and degraded habitats are developed in heavily urban areas because low income housing is the critical issue. However, quality of life in those urban areas should be the priority, More housing makes for denser populated communities. Natural, passive parks in areas of open space provide the opportunity to enjoy fresh air restored and and good health by getting out to explore maintained, as birds within walking distance of their homes. Specifically the area at the mouth of the Santa Ana River which is the only open space left in the adjacent cities of Costa Mesa, Huntington Beach and Newport Beach.; Purchase, restore and maintain coastal wetlands, riparian and upland habitats especially where there are endangered and species of concern, both flora and fauna. María Elena Ramirez María Elena Ramirez	to put time into to protect from destruction; Too often open space and degraded habitats are developed in heavily urban areas because low income housing is the critical issue. However, quality of life in those urban areas should denser populated communities. Naturally denser populated communities. Naturally denser populated communities. Naturally denser populated to poportunity to enjoy fresh air restored and and good health by getting out to explore space left in the adjacent cities of Costa Mesa, Huntington Beach and Newport Beach.; Purchase, restore and maintain coastal wetlands, riparian and upland habitats especially where there are endangered and species of concern, both flora and fauna. María Elena Ramirez To put time into to protect from the incomes should be designated by a well as a weblinar to get a deeper look at what the Greenprint is planned to be and what it will look like Greenprint will what is will look like of the Greenprint will what is will look like of the Greenprint will what is will look like of the Greenprint will what it will look like of the Greenprint will what it will look like of the Greenprint will what it will look like of the Greenprint will what it will look like of the Greenprint will what it will look like of the Greenprint will what it will look like of the Greenprint will what it will look like on the Greenprint is planned to be and what it will look like open and what it will look like open and what it will look like on the Greenprint is planned to be and what it will look like open and what it will	to put time into to protect from destruction;. Too often open space and destruction;. Too often open space and degraded habitats are developed in heavily urban areas because low income housing is the critical issue. However, quality of life in those urban areas should denser populated communities. Natural, make sure such areas passive parks in areas of open space a provide the opportunity to elopion fresh air restored and and good health by getting out to explore within walking distance of their homes. Specifically the area at the mouth of the Santa Ana River which is the only open space and habitats especially where there are endangered and species of concern, both flora and fauna. Maria Elena Ramirez Maria Ele

	А	В	С	D	Е	F	G	Н	I
	Name	Agency	Please choose the	Please choose the	Please provide any	Please choose the	Please choose the	Please provide any comments or	Please choose the
			theme of the data set		comments or feedback			feedback you have on this data set.	
			you would like to	to comment on:	you have on this data	you would like to	to comment on:		you would like to
			comment on:		set.	comment on:			comment on:
1									
	Moises Cisneros	Sierra Club	Habitat and Biodiversity	Wildland Carbon	A complicating factor in				
					desert carbon modeling				
					is an assumption that				
					inorganic carbon cannot				
					be included in carbon				
					modeling because we				
					are unable to increase				
					inorganic carbon, and				
					therefore we cannot				
					plan to manage it. While				
					it is true that we cannot				
					increase inorganic				
					carbon stores, we				
					certainly can degrade				
					the capacity for carbon				
					sequestration and storage in desert soils by				
					land management				
					practices that allow for				
					vegetation removal and				
					soil disturbance.				
					Another complicating				
					factor is that the desert				
					ecosystem is not				
					homogeneous, but				
					instead is a mix of varied				
					topographic and geologic				
21					features, habitats,				

А	J	K	L	М	N	0	Р	Q	R
Name			Please choose the	Please choose the	Please provide any	Please choose the	Please choose the	Please provide any	Please choose the
	dataset you would like			dataset you would like	comments or feedback	theme of the data set		comments or feedback	theme of the data set
	to comment on:	you have on this data		to comment on:	you have on this data		to comment on:	you have on this data	
		set.	comment on:		set.	comment on:		set.	comment on:
1									
Moises Cisneros									
21									

	А	S	Т	U	V	W	Χ	Y	Z
1	Name	to comment on:	comments or feedback you have on this data		Please choose the dataset you would like to comment on:		Please rate your understanding of the SoCalGreenprint:	Do you have any questions or concerns about the goal of the SoCal Greenprint?	The SoCal Greenprint will include:
21	Moises Cisneros						3	This can be a great tool! Thank you for your hard work and efforts. We encourage you to include input from scientists who have a niche understanding of below-ground carbon sequestration such as Dr. Michael Allen, and Robin Kobaly.	would be useful in my

	А	AA	AB	AC	AD	AE	AF	AG	АН
1	Name	think the SoCal Greenprint could support?	concerns.	How would you like	to further engage with	the development of that apply)	the SoCal Greenprint?		Any additional comments or questions?
	Moises Cisneros	Environmental groups want to work with	Existing datasets do not convey the complexity of the carbon sequestration happening below ground.	a webinar to get a deeper look at what	I would like to attend office hours to ask questions and make recommendations	I would like to dive in with a deeper engagement and help with the development and planning of the Greenprint	Beta Tester before the Greenprint is launched	I would like to stay informed about progress and release dates	
2	<u>' </u>								

	А	В	С	D	E	F	G	Н	I
1	Name	Agency	theme of the data set		Please provide any comments or feedback you have on this data set.	Please choose the theme of the data set you would like to comment on:	Please choose the dataset you would like to comment on:	Please provide any comments or feedback you have on this data set.	Please choose the theme of the data set you would like to comment on:
	Nina Danza	- None -	Vulnerabilities and Resilience		100 and 500 year FEMA Flood Insurance Rate Maps have failed to provide flood protection for the last 25 years and damages are increasing dramatically with larger more frequent storm events due to climate change. DO NOT USE FIRM MAPS for determining flood protection. DELINEATE historic and accurate floodplain and STOP BUILDING IN IT. RECONNECT floodplain to their river/stream. RESTORE built floodplain to unbuilt conditions.				
22	Norman Powell	Laguna Canyon Conservancy		Land Owned by Recreation/Conservation Organization					
23		County of Ventura	Agriculture and Working Lands		I believe that SOAR is what sets Ventura County apart from its sister counties. Protecting farmland and securing green space allows our County to remain a leader in agriculture and farming.				
24	1								

	Т	ı	l v	ı	M	N	0	Р	Q	D
	Name	Please choose the	Please provide any	Please choose the			Please choose the	•		Please choose the
	Namo	dataset you would like	comments or feedback	theme of the data set	dataset you would like	comments or feedback	theme of the data set	dataset you would like	comments or feedback	theme of the data set
		to comment on:	you have on this data	vou would like to	to comment on:	you have on this data	vou would like to	to comment on:	you have on this data	vou would like to
				comment on:			comment on:			comment on:
			301.	Comment on.		301.	COMMITTEE ON.		301.	Comment on.
1	=									
	Nina Danza									
22										
	Norman Powell									
23										
	Robert O'Riley									
24	1									

	A	S	Т	U	V	W	X	Y	Z
1		dataset you would like to comment on:	comments or feedback you have on this data		to comment on:		Please rate your understanding of the SoCalGreenprint:	Do you have any questions or concerns about the goal of the SoCal Greenprint?	The SoCal Greenprint will include:
	Nina Danza						2		I need to learn more to decide
	Norman Powell						3		The SoCal Greenprint would not be useful to me, but could be useful to colleagues and partners
23	Robert O'Riley								The SoCal Greenprint would be useful in my workflow

А	AA	AB	AC	AD	AE	AF	AG	АН
Name	If you think the SoCal Greenprint will be useful to you or your colleagues, please elaborate on potential use- cases or planning processes that you think the SoCal Greenprint could support?	If you have any concerns about the SoCal Greenprint, please share those concerns.	How would you like t		the development of t that apply)	he SoCal Greenprint?	' (Select all	Any additional comments or questions?
Nina Danza		Too much planning, not enough action to reduce CO2 emissions NOW. There is enough known to make measurable steps NOW. MORE zero emissions transportation, more protected bike infrastructure. MORE nature based flood protection. NOT MORE PLANS.	I don't want to be further engaged					
23 Robert O'Riley	In order to protect, restore or enhance any area, I think it would be good to know not only where it is but also it is important to know the makeup of the area.		I would like to attend a webinar to get a deeper look at what the Greenprint is planned to be and what it will look like I would like to attend a webinar to get a deeper look at what the Greenprint is planned to be and what it will look like					

	Α	В	С	D	E	F	G	Н	
1	Name	Agency	Please choose the theme of the data set you would like to comment on:	Please choose the dataset you would like to comment on:		Please choose the theme of the data set you would like to comment on:		Please provide any comments or feedback you have on this data set.	Please choose the theme of the data set you would like to comment on:
25	Ruth Lorentz	City of Big Bear Lake	Habitat and Biodiversity	Recreation/Conservation	Please include Big Bear area land owned by conservation trusts				
_	Scott Breeden	Inter-Canyon League	Context		Open space data would be very useful as part of understanding land use issues and responding appropriately to proposed changes.				

	А	J	K	L	М	N	0	Р	Q	R
1	Name	dataset you would like to comment on:	comments or feedback you have on this data	theme of the data set	dataset you would like to comment on:	comments or feedback you have on this data		to comment on:	comments or feedback you have on this data	
25	Ruth Lorentz									
	Scott Breeden									

Name	2	5						
1		dataset you would like to comment on:	comments or feedback you have on this data	theme of the data set	to comment on:	Please rate your understanding of the SoCalGreenprint:	Do you have any questions or concerns about the goal of the SoCal Greenprint?	The SoCal Greenprint will include:
Ruth L	Lorentz					4		The SoCal Greenprint would be useful in my workflow
—	Breeden					3		The SoCal Greenprint would be useful in my workflow

	А	AA	AB	AC	AD	AE	AF	AG	АН
1	Name	be useful to you or your colleagues, please elaborate on potential use- cases or planning processes that you	If you have any concerns about the SoCal Greenprint, please share those concerns.	How would you like		the development of t that apply)	he SoCal Greenprint?	•	Any additional comments or questions?
25	Ruth Lorentz			I would like to stay informed about progress and release dates					
	Scott Breeden	the impact of existing or proposed land use regulations on our community's rural environment.	by any efforts to throw away or	I would like to stay informed about progress and release dates					
26									

А	В	С	D	Е	F	G	Н	ı
Name 1	Agency	Please choose the theme of the data set you would like to comment on:	to comment on:	set.	Please choose the theme of the data set you would like to comment on:	Please choose the dataset you would like to comment on:	Please provide any comments or feedback you have on this data set.	Please choose the theme of the data set you would like to comment on:
Steven W Nash	Retired	Water Resources		As a layperson I am extremely concerned about the groundwater basins overseen by the Fox Canyon Groundwater Management Agency. As the SGMA grinds its way forward I still foresee continued depletion of the pertinent aquifers with associated ground subsidence, seawater intrusion and degradation of the existing groundwater in terms of TDS and other contamination from surface sources, particularly those generated by agricultural and hydrocarbon extraction processes.				
Susan Skinner	SCPMG	Agriculture and Working Lands; Built Environment; Vulnerabilities and Resilience	Projected Change in Climate Water Deficit	Please include this.	Built Environment	Desert Renewable Energy Conservation Plan (DRECP) Development Focus Areas & Variance Lands		Vulnerabilities and Resilience

	ТА		ı	ν	1	M	NI	0	p		Р
	Name		Please choose the	Please provide any	Please choose the		N Please provide any	Please choose the	!	Q Please provide any	Please choose the
	INAIIIE		dataset vou would like	comments or feedback	theme of the data set	dataset you would like	comments or feedback	theme of the data set	dataset you would like	comments or feedback	theme of the data set
				you have on this data			you have on this data			you have on this data	
					comment on:		set.	comment on:		set.	comment on:
				301.	COMMITTEE ON.		301.	Comment on.		301.	COMMINGINE ON.
1											
	Steven W N	Nash									
27											
	Susan Skinn	ner	Projected High Heat								
			Days (100 degrees, mid								
			century, slow action);								
			Sea Level Rise								
28											
20	' I										

		А	S	Т	U	V	W	X	Y	Z
-	Na	me	Please choose the	Please provide any	Please choose the	Please choose the	Please provide any	Please rate your understanding	Do you have any questions or	The SoCal
			dataset you would like	comments or feedback	theme of the data set	dataset you would like	comments or feedback	of the SoCalGreenprint:	concerns about the goal of the	Greenprint will
			to comment on:	you have on this data	you would like to	to comment on:	you have on this data		SoCal Greenprint?	include:
				set.	comment on:		set.			
1										
	Ste	ven W Nash								I need to learn more
										to decide
27	7									
	_	san Skinner						3	United States	The SoCal Greenprint
	Jus	Jan Janner						<u> </u>	omica states	would not be useful to
										me, but could be
										useful to colleagues
										and partners; The
										SoCal Greenprint
										would be useful in my
20	,									workflow
28	5									

А	AA	AB	AC	AD	AE	AF	AG	АН
Name	If you think the SoCal Greenprint will be useful to you or your colleagues, please elaborate on potential use- cases or planning processes that you	If you have any concerns about the SoCal Greenprint,		o further engage with			(Select all	Any additional comments or questions?
Steven W Nash			I would like to stay informed about progress and release dates					
Susan Skinner			I don't want to be further engaged					

Ι Δ			Е	•	G	Н	<u>'</u>
Name Agency	Please choose the theme of the data set you would like to comment on:	Please choose the dataset you would like to comment on:		Please choose the theme of the data set you would like to comment on:	Please choose the dataset you would like to comment on:	Please provide any comments or feedback you have on this data set.	Please choose the theme of the data set you would like to comment on:
Terry Welsh, MD Banning Ranch Conservancy	Context; Environmental Justice, Equity and Inclusion; Habitat and Biodiversity; Vulnerabilities and Resilience; Water Resources	Coastal Habitat Vulnerability; Sea Level Rise	It is important to understand where the vulnerable locations are along the coast. Millions of dollars have been invested in conservation projects there and knowing what needs to be done to offset those vulnerabilities is critical. We are pleased to see that The Nature Conservancy has offered this layer for this tool.; This is an important data layer as those organizations, like ours, are working to create climate resilient projects along the coast that provide for mitigation as the sea levels rise.	Context	Land Use - Orange County; California Coastal Zone	Similar to our comments on Land Use - Orange County, this layer sets expectations and provides a fact-based view of what may be possible on a property. It is important to have this information easily available.; Understanding land uses as it relates to property is critical to setting expectations and helps project applicants know what is and isn't feasible. This layer is important to include.; The property our organization works to protect sits within the CA Coastal Zone. Having this information early in the planning process will aid decision makers, planners, and developers understand where potential constraints may exist. We support its inclusion.	Equity and Inclusion

	А	J	K	L	М	N	0	Р	Q	R
	Name	Please choose the	Please provide any	Please choose the	Please choose the	Please provide any	Please choose the	Please choose the	Please provide any	Please choose the
		•	comments or feedback		dataset you would like			dataset you would like	comments or feedback	
		to comment on:	*	you would like to	to comment on:		you would like to	to comment on:	•	you would like to
			set.	comment on:		set.	comment on:		set.	comment on:
1										
	Terry Welsh, MD	Disadvantaged	Understanding where	Habitat & Biodiversity		The property we are	Water Resources	Mapped Stream Course	The property we aim to	
		Communities	disadvantaged		•	working to conserve			conserve sits at the	
			communities exist and		•	includes critical habitat			mouth of the Santa Ana	
			how we can apply that			for state and federally			River. There is also a	
			knowledge through			endangered species. This			Santa Ana River	
			planning to reduce		County; National	layer is helpful			Conservancy that will be	
			inequities is of vital		• •	especially to developers	<u>-</u>		funding acquisition and	
			important to our work.		Vernal Pools; Important				restoration projects. This	
						agency expectations			layer will aid in both	
						may be as it relates to			efforts.	
						on or off site mitigation				
						for the impacts of proposed development.;				
						This overall assessment				
						of conservation				
						opportunities has been a				
						helpful tool related to				
						mitigation completed by				
						the Orange County				
						Transportation				
						Authority. We believe it				
						adds a significant benefit				
						to this project.; All along				
						the Orange County Coast				
						are protected wetlands				
						thanks to state agencies				
						and non-profits. This				
29						inventory will help plan				

А	S	T	U	V	W	Х	Υ	Z
Name 1	Please choose the dataset you would like to comment on:	Please provide any comments or feedback you have on this data set.		to comment on:		Please rate your understanding of the SoCalGreenprint:	Do you have any questions or concerns about the goal of the SoCal Greenprint?	The SoCal Greenprint will include:
Terry Welsh,	MD					3	This goal spans the spectrum of topics and is inclusive of diverse interests.; This Greenprint is a great collaborative effort!; Great goal.; The fact that is has such a wide target audience speaks to the comprehensive nature of the effort. We are glad to see it so thoughtfully approached.; The importance of this tool is that it integrates information in a way that makes it relatable, reliable, and ready for use.; This Greenprint is a great collaborative effort!; This tool links together common topics into one resources-we like it!; This tool appears to provide certainty for projects as they are assessed through the environmental and planning review processes.; This goal meets what was described in the RTP/SCS EIR/EIS.; This goal aligns with what was written in the Natural and Farmlands Appendix.; Having a one-stop shop of information will serve the greater community. Thank you for taking this on.; The goals recognize the intersection of land use,	

	А	AA	AB	AC	AD	AE	AF	AG	АН
1	Name	If you think the SoCal Greenprint will be useful to you or your colleagues, please elaborate on potential use- cases or planning processes that you think the SoCal Greenprint could support?	If you have any concerns about the SoCal Greenprint, please share those concerns.		o further engage with	n the development of t that apply)	he SoCal Greenprint?	•	Any additional comments or questions?
	Terry Welsh, MD	data related to our conservation work.; Yes, we plan to use the Greenprint to aid in meeting our mission.; We are already working with groups that have Greenprints, but don't have the software/expertise ourselves. We plan to use this tool frequently.; We believe the understanding of regional context for our conservation work will aid the entire effort and bring forward possible conservation opportunities that may not otherwise be aligned right now.; We don't currently have a GIS program, so this tool will make creating maps and understanding layers very beneficial to our work.; This tool will provide us an opportunity comprehensively look at how our area compares to other coastal properties that are already conserved.;	getting this done, actually occur.; This tool should be completed this Fall as promised in the 18 month schedule released to the public nearly two years ago.; We are excited to use this tool.; We hope SCAG holds true to its commitment for completing this project.; We'd like to see SCAG honor is commitment to this Greenprintas promised in the	I would like to stay informed about progress and release dates					
29		are working (with willing sellers) to conserve.; Because the property we are							

А	В	С	D	E	F	G	Н	1
Name 1	Agency	Please choose the theme of the data set you would like to comment on:	to comment on:	Please provide any comments or feedback you have on this data set.		Please choose the dataset you would like to comment on:	Please provide any comments or feedback you have on this data set.	Please choose the theme of the data set you would like to comment on:
Tina San	Associate Transportation Planner, Caltrans District 7		•	Percentile	Although still in draft form, would the data be more accurate referencing the draft CalEnviroScreen 4.0?			
30								

А	J	K	L	М	N	0	Р	Q	R
Name			Please choose the	Please choose the	Please provide any	Please choose the	Please choose the		Please choose the
	dataset you would like			dataset you would like	comments or feedback	theme of the data set	dataset you would like	comments or feedback	theme of the data set
		you have on this data			you have on this data			you have on this data	
		set.	comment on:		set.	comment on:		set.	comment on:
1									
Tina San									
30									

А	S	Т	U	V	W	Х	Y	Z
Name	Please choose the	Please provide any	Please choose the	Please choose the	Please provide any	Please rate your understanding	Do you have any questions or	The SoCal
	dataset you would like	comments or feedback			comments or feedback	of the SoCalGreenprint:	concerns about the goal of the	Greenprint will
	to comment on:	you have on this data		to comment on:	you have on this data		SoCal Greenprint?	include:
		set.	comment on:		set.			
1								
Tina San						4		The SoCal Greenprint
								would be useful in my
								workflow
30								
5U								

А	AA	АВ	AC	AD	AE	AF	AG	AH
Name	think the SoCal Greenprint could support?	If you have any concerns about the SoCal Greenprint, please share those concerns.			h the development of that apply)	f the SoCal Greenprint	? (Select all	Any additional comments or questions?
Tina San	In my work preparing transportation planning scoping information documents for projects, it will be useful to have this data to gain more insight into the context of the area in terms of land use, proximity to disadvantaged communities, and surrounding areas of interest or concern. E.g. being able to quickly see if there are any local county trails or parks that could be linked to a new proposed bikeway would support increased connectivity and accessibility.		I would like to attend a webinar to get a deeper look at what the Greenprint is planned to be and what it will look like	I would like to stay informed about progress and release dates				
80								

	Α	В	С	D	Е	F	G	Н	I
	Name	Agency	Please choose the		Please provide any	Please choose the	Please choose the	Please provide any comments or	Please choose the
			theme of the data set	dataset you would like		theme of the data set	•	feedback you have on this data set.	
			you would like to	to comment on:	M	you would like to	to comment on:		you would like to
			comment on:		set.	comment on:			comment on:
	Walter Lamb	Ballona Wetlands Land	Vulnerabilities and	Sea Level Rise	Sea level rise mapping				
		Ttust	Resilience		tools are incredibly				
					important not only for				
					environmental				
					sustainability, but for				
					community planning.				
					This data layer subset				
					will be extremely				
					valuable.				
_									
3	1								

	,	K	L	M	N	0	Р	Q	R
		•	Please choose the						Please choose the
	•								
		*			•	i i		*	
		set.	comment on:		set.	comment on:		set.	comment on:
/alter Lamb									
		dataset you would like to comment on:	dataset you would like to comment on: comments or feedback you have on this data set.	dataset you would like to comment on: comments or feedback you would like to you have on this data set you would like to comment on:	dataset you would like to comment on: comments or feedback theme of the data set you would like you would like to comment on: comment on: comment on:	dataset you would like to comment on: to comment on: by theme of the data set you would like to you have on this data set. theme of the data set you would like to comment on: comment on: comments or feedback you would like to comment on: set. comments or feedback you would like to comment on: set.	dataset you would like to comment on: dataset you would like comments or feedback you have on this data set. to comment on: dataset you would like to comment on: dataset you would like to comment on: dataset you would like to comment on: set. dataset you would like to comments or feedback you would like to comment on: set. comments or feedback theme of the data set you would like to comment on: set. comments or feedback theme of the data set you would like to comment on: set.	dataset you would like to comment on: dataset you would like to comment on: set. dataset you would like to comment on: set. dataset you would like to comment on: set.	dataset you would like to comment on: comments or feedback you would like to comment on: comments or feedback you would like to comment on: dataset you would like to comment on: set. dataset you would like to comment on: set. dataset you would like to comment on: set. comments or feedback to comment on: set. comments or feedback to comment on: set. comments or feedback to comment on: set. comment on: set.

	A	S	Т	U	V	W	X	Υ	Z
	Name			Please choose the			Please rate your understanding	Do you have any questions or	The SoCal
			comments or feedback				of the SoCalGreenprint:	concerns about the goal of the	Greenprint will
			you have on this data	Market Control of the		you have on this data		SoCal Greenprint?	include:
			set.	comment on:		set.			
1									
	Walter Lamb						4		The SoCal Greenprint
									would be useful in my
									workflow
3	1 [

	А	AA	АВ	AC	AD	AE	AF	AG	АН
1	Name	If you think the SoCal Greenprint will be useful to you or your colleagues, please elaborate on potential use- cases or planning processes that you think the SoCal Greenprint could support?	If you have any concerns about the SoCal Greenprint, please share those concerns.	How would you like	to further engage with	the development of t that apply)	he SoCal Greenprint?	•	Any additional comments or questions?
31	Walter Lamb	As an environmental conservation organization, mapping tools that provide regional context for such issues as sea level rise, future habitats, and water resources will be essential.		I would like to stay informed about progress and release dates					

	А	В	С	D	Е	F	G	Н	I
	Name	Agency	Please choose the	Please choose the	Please provide any	Please choose the	Please choose the	Please provide any comments or	Please choose the
			theme of the data set	dataset you would like	comments or feedback	theme of the data set	dataset you would like	feedback you have on this data set.	theme of the data set
			you would like to	to comment on:	you have on this data	you would like to	to comment on:		you would like to
			comment on:		set.	comment on:			comment on:
1 1									
F	Yvette Lopez-	The Wilderness Society	Environmental Justice,	Park Access - No Park	My comment is not in				
	Ledesma	,		Within Half-mile	relation to the data later				
			, ,		itself, it's more to the				
					point that I'd like to				
					commend the SoCal				
					Greenprint team for				
					taking an inclusive				
					approach to addressing				
					the variety of issues				
					illustrated by all of the				
					data. There can not be a				
					planning effort related to				
					the future of this region				
					without centering				
					Environmental Justice,				
					Equity and Inclusion. The				
					issue of park access				
					intersects with all of				
					these issues and the data				
					that was produced by				
					L.A. County Dept. of				
					Parks and Recreation				
					clearly illustrates this. I				
					fully support the				
					Greenprint and hope to				
					see it come to fruition as				
					the helpful tool/resource				
3	4				it is intended to be.				
			Agriculture and Working		Both URL are incorrect				
3.	4			Monitoring Program					
			•		The description states				
			Equity and Inclusion	Percentile	CalEnviroScreen 3.0. Will				
					it be appropriate to use				
					CalEnviroScreen 4.0,				
_					although it is still in a				
34	4				draft version?				
			Agriculture and Working		Thank you for including				
3.			Lands	Monitoring Program	this layer.				

	А	J	K	L	М	N	0	Р	Q	R
	Name	Please choose the	Please provide any		Please choose the	Please provide any	Please choose the	Please choose the	Please provide any	Please choose the
		dataset you would like	comments or feedback	theme of the data set	dataset you would like	comments or feedback	theme of the data set	dataset you would like	comments or feedback	theme of the data set
			you have on this data			you have on this data			you have on this data	
			set.	comment on:		set.	comment on:		set.	comment on:
1										
	Yvette Lopez-									
	Ledesma									
32										
33	_									
34	4									
35										

	А	S	Т	U	V	W	X	Y	Z
	Name	Please choose the	Please provide any		Please choose the	Please provide any	Please rate your understanding	Do you have any questions or	The SoCal
		dataset you would like	comments or feedback	theme of the data set		comments or feedback	of the SoCalGreenprint:	concerns about the goal of the	Greenprint will
			you have on this data set.	comment on:	to comment on:	you have on this data set.		SoCal Greenprint?	include:
			SG1.	Comment on.		36t.			
	Yvette Lopez-						l High	I fully support the So Cal Greenprint.	The SoCal Greenprint
	Ledesma							,,	would be useful in my
									workflow
3	2								
	,								
3									
3	1								
3	5								

	А	AA	AB	AC	AD	AE	AF	AG	АН
1		be useful to you or your colleagues, please elaborate on potential use- cases or planning processes that you	If you have any concerns about the SoCal Greenprint,	How would you like		the development of that apply)	the SoCal Greenprint?	? (Select all	Any additional comments or questions?
	Ledesma	We work on a lot of policy and planning as it relates to access to parks and open space in So. Cal and the data in this report is very helpful.		I would like to stay informed about progress and release dates					
33	1								
34	1								

Dataset	Source Organization	Description	Link	Theme	Reason removed
Multispecies map of probable suitable habitat for rare plants in the California desert (Mojave Desert)	uses	The multispecies map of probable suitable habitat combines data from all 26 species for which probable suitable habitat was mapped and indicates the number of species for which probable suitable habitat is predicted at each tocation. Data are presented at a spatial resolution of 10 m pixels, which was required to harmonize the original model inputs. However, maps of suitable habitat should be used at a resolution no smaller than 360 m (i.e., 36 pixels, 35 pixels), which corresponds with the resolution of the coarsest model input. This product can be used to inform future conservation, planning, and management actions in the California desent. Complete methods and other additional information are provided in the journal article associated with this data release (Reese and others, 2019).	https://www.sciencebase.gov/catalog/item/5c994bace4b0b8a7f6289055	Habitat and Biodiversity	In the rapid assessment process we heard that modeled data are confusing and difficult to understand. Replaced with ACE III data from CDFW.
Species Distribution Model - amphibians	CDFW	Dataset of current distribution of suitable habitat for amphibian species in California based on species modeling for 153 reptile and amphibian species. This data was created using Maxert (Philips et al. 2006) to model distribution for each individual species, using information on species occurrences and recent climatic conditions. The modeled habitat was then summed to calculate the number of species with suitable habitat in each 1x1 km cell across the state.	https://nrm.dfg.ca.gov/FileHandler.ashx?DocumentID=83972	Habitat and Biodiversity	In the rapid assessment process we heard that species distribution models are confusing and difficult to understand. Replaced with ACE III data from CDFW.
Species Distribution Model - Birds	Point Blue Conservation Science	Dataset of the current distribution of summed suitable habitat for birds in California, based on the suitability index from species distribution modeling for 199 species of birds. This data was created using Maxent modeling (Phillips et al. 2009) to model habitat suitability, relating bird data to vegetation and other environmental layers under recent climate conditions (1971-2000).	http://climate.calcommons.org/dataset/14	Habitat and Biodiversity	In the rapid assessment process we heard that species distribution models are confusing and difficult to understand. Replaced with ACE III data from CDFW.
Species Distribution Model - Mammals	CDFW	Dataset of the current distribution of summed suitable habitat for mammals in California, based on the suitability index from species distribution modeling for 181 species of mammals. This data was created using Maxer (Phillips et al. 2009; to model suitable habitat for each individual species, combining information on species occurrences, and cimitate variables with 100km of occurrences. The suitability indices were then summed across species.	https://nrm.dfg.ca.gov/FileHandler.ashx?DocumentID=135825&inline	Habitat and Biodiversity	In the rapid assessment process we heard that species distribution models are confusing and difficult to understand. Replaced with ACE III data from CDPW.
Species Distribution Model - plant richness	Kling et al. 2018	Dataset of the current distribution of summed suitable habitat for plants in California, based on the suitability index from species distribution modeling for 5.221 species of plants. This data was created using Maxert modeling (Philips et al. 2006) to model habitat suitability based on climate variables, but also incorporates distances to species occurrences (which reflects processes like dispersal intration, edaphic specialization and source-sink dynamics) as well as landscape infactness (Degagne et al. 2016).	https://rovalsocietypublishing.org/doi/full/10.1098/rstb.2017.0397	Habitat and Biodiversity	In the rapid assessment process we heard that species distribution models are confusing and difficult to understand. Replaced with ACE III data from CDFW.
Species Distribution Model - reptiles	CDFW	Dataset of current distribution of suitable habitat for reptile species in California based on species modeling for 153 reptile and amphibian species. This data was created using Maxent (Philips et al. 2006) to model distribution for each individual species, using information on species occurrences and recent climatic conditions. The modeled habitat was then summed to calculate the number of species with suitable habitat in each 1x1 km cell across the state.	https://nrm.dfg.ca.gov/FileHandler.ashx?DocumentID=83972	Habitat and Biodiversity	In the rapid assessment process we heard that species distribution models are confusing and difficult to understand. Replaced with ACE III data from CDFW.
USFS Tree mortality (aerial surveys)	USFS	Insects and diseases are integral components of forest ecosystems. They play a critica role in shaping forest lands, nutrient recycling, and smal-scale disturbance. Disturbances result in changes in the ecosystem function which often means mortality of trees. Tree mortality and other forest damage is detected by annual aerial surveys over forested indo. The primary purpose of the aerial survey is to create sketch maps of areas containing current year confer and hardwood mortality, defoliation, and other damage. Number of trees and acress with damage are calculated for areas surveyed and reported annually using the methodology described here.	https://www.fs.usda.gov/detail/s/forest-grasslandhealth/?cidefseprd658624 https://www.fs.usda.gov/detail/s/forest-grasslandhealth/?cidefsbdev3_046696.	Habitat and Biodiversity	Tree mortality data is only for national forest lands so may be potentially confusing to include and this information is not likely to be of primary importance Greenprint users.
Airport Boundaries	Caltrans, DRISI, Department of Aeronatics	"Airport Boundaries" GIS dataset was created to display California public use airport boundaries that can be viewed by the public.	https://gisdata-caltrans.opendata.arcgis.com/datasets/a65054bafb5345fb9884cce83c0dfe88_0/explore?location=37.231250%2C-119.324150%2C6.81	Built Environment	Buffered airport point locations are included instead of airport boundaries
Precipitation	Northwest Alliance for Computational Science and Engineering - USDA	water that falls into an area + water that flows into an area, relevant for on-site water capture for human or plant use.	https://prism.oregonstate.edu/recent/.	Water Resources	Science advisors who specialize in water resources emphasized that precipitation data is difficult to understand runoff and recharge are more meaningful measures
Important habital for Threatened & Endangered Vertebrates	Urban Footprint	Data underlying the conservation module of Urban Footprint. This data is compiled from data that support reproduction, cover, and feeding of thretened and endagered vertebrates.	https://urbanfootprint.com/wp-content/uploads/2019/05/Conservation-Module-Methodology.pdf	Habitat and Biodiversity	We decided to exclude this dataset because of confusion surrounding communicating these results and it is not publicly available.
Growth Projections	Connect SoCal	Connect SoCal will be adopted at the jurisdictional-level, and directly reflects the population, household and employment growth projections that have been reviewed and refined with feedback from local jurisdictions trucyll SCAG's Bottom-Up Local liquit and Envisioning Process. The growth forecast maintains these locally informed projected jurisdictional growth totals, meaning future growth is not reallocated from one local jurisdiction to another.	https://scag.ca.gov/sites/main/files/file-attachments/0303fconnectsocal_demographics-and-prowth-forecast.pdf_	Built Environment	Removed per conversations with the BIA with concerns about local growth.
Faults active in the quaternary	CA Dept of Conservation	The map shows locations of known faults that can be portrayed at 1:750,000 scale and indicates the latest age when displacements took place, according to available data. The displacements may have been associated with earthquakes or may have been the result of gradual creep aingoing the flux surface. The faults are separated into expensive for categories: historic, Holocene, late Quaternary, Quaternary, and pre-Quaternary.	https://databasin.org/datasets/de61016e429d41099a4bda10cbae86b4/	Climate Vulnerabilities and Resilience	Alquist-Priolo fault zones and liquefaction zones are included in the greenprint instead of this fault map, because of their ties to regulatory procedures
Land Use - Specific Plan	SCAG Open Data Portal	To aid in forecasting land supply and demand for the SCAG region and to be used as a planning tool. To provide GIS users with regional specific plan boundary coverage (November 2018 version).	https://gisdata-scag.opendata.arcgis.com/datasets/specific-plan-boundary-scag.	Context	During the rapid assessments users said they did not use this data
RETI 2.0 Proposed Transmission Assessment Focus Areas	CA Energy Commission	Operational, Proposed, and Proxy Renewable Energy Projects location points were clustered at Five, Seven and Ten mile distances. A one mile buffer was applied to the resulting point clusters, to identify project clusters. This data set is intended to identify potential areas of commercial interest.	https://reti.databasin.org/maps/e3616f36144849a9bdc724dc655bc0f9/active/	Built Environment	Superceded by more recent local planning processes

Geothermal Resource Areas	Bureau of Land Managemen	Operational, Proposed, and Proxy Renewable Energy Projects location points were clustered at Five, Seven and Ten mile distances. A one mile buffer was applied to the resulting point clusters, to identify project clusters. This data set is intended to identify potential areas of commercial interest.	https://reti.databasin.org/maps/e3616f36144849a9bdc724dc655bc0f9/active/	Built Environment	Superceded by more recent local planning processes
Transmission Assessment Focus Areas (TAFA) Refinement - Project Clusters	CEC, CPUC, CAISO	Operational, Proposed, and Proxy Renewable Energy Projects location points were clustered at Five, Seven and Ten mile distances. A one mile buffer was applied to the resulting point clusters, to identify project clusters. This data set is intended to identify potential areas of commercial interest.	https://reti.databasin.org/maps/e3616f36144849a9bdc724dc655bc0f9/active/	Built Environment	Superceded by more recent local planning processes
Inyo SEDA	CA Energy Commission	Zoning data produced by the Planning Dept. This is the 2014 version.	https://reti.databasin.org/maps/e3616f36144849a9bdc724dc655bc0f9/active/	Built Environment	Removed because it is not part of the SCAG region
Building footprints (LA County)	LA County Planning	LA County Building Footprints	https://egis-lacounty.hub.arcgis.com/datasets/lariac4-buildings-2014	Built Environment	Replaced with statewide building footprint dataset
Coastal Resilience Hubs	NFWF	The primary final product of this Assessment is the Resilience Hubs analysis, which is the result of a landscape suitability assessment guided by the Community Exposure Index and the Fish and Wildlife Index. Resilience Hubs are intended to detertly optimal sites for restoration or conservation actions. These include open areas where natural analysis good to the resilience of the product of the product of the resilience of conserved to potentially increase nearly community resilience to find the product of the p	https://www.nfwf.org/sites/default/files/coastairesilience/Documents/regional-coastai-resilience-assessment.pdf	Vulnerabilities and Resilience	Does not cover the entire SCAG region
Important Plant Areas	CNPS	Important Plant Areas (IPAs) are the places in California which are crucial to the conservation of the State's botanical heritage.	https://www.cnps.org/conservation/important-plant-areas	Habitat and Biodiversity	Data will not be available at time of build for the tool
ParkScore	Trust for Public Land	The Trust for Public Land's ParkScore index is the national gold-standard comparison of park systems across the 100 most populated cities in the United States. Published annually, the index measures park systems according to five categories: access, investment, amenities, acreage, and—new for 2021, equity	https://www.tpl.org/parkscore	Environmental Justice, Equity and Inclusion	The index only covers some cities in the SCAG region. We've replaced this with data from the Parks for all Californians tool from CA State Parks
PVEG	CALFIRE-FRAP	An accurate depiction of the spatial distribution of habitat types within California is required for a variety of legislatively-mandated povernment functions. The California plantment of proserty and Fire Protections CALFIETE Fire and Resource Assessment Program (FRAP), in cooperation with California Department of Fish and Wildlife VegCamp program and extensive use of USDA Forest Service Regions S Remote Sensing Laboratory (RSL) data, has compiled the "best available" land cover data available for California into a single comprehensive statewide data set. The data span a period from approximately 1990 to 2014. Typically the most current, detailed and consistent data were collected for various regions of the state. Decision rules were developed that controlled which layers were given priority in areas of overlap. Crosswalks were used for compile the various sources into the common classification scheme, the California Wildlife Habitat Relationships (CWHR) system.	https://map.dfg.ca.gov/metadata/ds1327.html	Habitat and Biodiversity	Removed as duplicative of NLCD
Orange County community gardens	UC ANR	Orange County community gardens	http://mgorange.ucanr.edu/General-Gardening/Community_Gardens/Orange_County_Community_Gardens/_	Agriculture and Working Lands	Removed as SCAG Civic SPARK Fellows created a comprehensive list of community gardens in the SCAG Region
Urban Agriculture - Los Angeles	Cultivate Los Angeles	Urban agricultural sites in LA County	https://cultivatelosangeles.org/2013/07/16/mapping-3/	Agriculture and Working Lands	Removed as SCAG Civic SPARK Fellows created a comprehensive list of community gardens in the SCAG Region
Air Pollution	EPA	Annual concentration at each air quality monitor, metro area, and county (1980-2020) (ozone, pm2.5, pm10, SO2, etc.)	https://ags.epa.gov/agsweb/airdata/download_files.html https://www.epa.gov/outdoor-air-quality-data/air-data-daily-air-quality-tracker-pdf-report_	Environmental Justice, Equity and Inclusion	SCAG recommended to not include and we instead include CalEnviroScreen Pollution burden as a measure of multiple types of pollution across the SCAG region
PM2.5 aggregate 1998-2016	NASA Socioeconomic Data and Applications Center (SEDAC), Kevin Butler (Esri)	This layer shows particulate matter in the air sized 2.5 micrometers of smaller (PM 2.5). The data is aggregated from NASA Socioeconomic Data and Applications Center (SEDAC) gridded data into state, outly, congressional district (116th) and 50 km hex bins. The unit of measurement is micrograms per cubic meter. The data is averaged for each year and over the the 19 years to provide an overall picture of air quality in the United States.	https://www.arcgis.com/home/item.html?id=6f250198d8e4461db70a1b5f055172fb	Environmental Justice, Equity and Inclusion	Aggregated data was harder to understand. We heard in the rapid assessment that many users are already using the CalEnviroScreen tool and the pollution burden layer captures a more comprehensive understanding of pollution.
South Coast Air Quality data tables (2000-2019)	South Coast AQMD	Historical records of air quality measures for a variety of pollutants in the SCAQMD management area.	http://www.agmd.gov/home/air-quality/historical-air-quality-data/historical-data-by-year_	Environmental Justice, Equity and Inclusion	SCAQMD doesn't cover the entire SCAG region (missing Imperial and Ventura County). Used CalEnviroScreen Pollution burden score instead
Libraries	LA County	Locations of libraries in LA County	https://public.gis.lacounty.gov/public/rest/services/LACounty_Dynamic/LMS_Data_Public/MapServer/90_	Environmental Justice, Equity and Inclusion	Only covers LA county and this data is not strongly linked to the goal of the SoCal Greenprint
Native California - museums and cultural centers	Native California	California Indian tribal, health, legal, artistic, cultural, linguistic and media resources	https://newsfromnativecalifornia.com/resources/	Environmental Justice, Equity and Inclusion	Data is not strongly linked to the goal of the SoCal Greenprint. Team recommends including this in a "resource" section highlighting information unique to the region.
Proximity to grocery stores	SCAG HELPR	By using region-wide data and measuring distances on a street network, SCAC has developed a rudimentary location score for each parcel in the SCAC region. Infol.SA. business establishment data (2015) provide the locations of business code as grocery stores and healthcare provider offices, while the California Protected Areas Database (2017) was used to find open spaces such as parks and beaches. Since open space varies in size, street network data was used to convert this into a rough approximation of "units" of open space, which are equivalent to a city block's worth of open space. This unit is not consistent across the region. This dataset includes the number of grocery stores, healthcare provider offices, and units of open space which can be reached in one mile on the street network from each parcel in the region. Since accessibility of groceries, healthcare offices, and one open space varies greatly across the region, HELPR's documentation indicates the minimum, median, mean, and maximum number of these destinations which can be reached from parcels in each local jurisdiction. For example, demonstrating that a potential site has better than a jurisdiction's express accessibility for groceries may be helpful in demonstrating its suitability. Please note that this analysis has many limitations including the versoly and or the data and the methodology used and is intended to provide only an illustration of how one might demonstrate accessibility.	https://mags.scag.ca.gov/helps/	Environmental Justice, Equity and Inclusion	Data is not strongly linked to the goal of the SoCal Greenprint and already present in other SCAG tools more focused on development

Proximity to healthcare facilities	SCAG HELPR	By using region-wide data and measuring distances on a street network, SCAG has developed a rudimentary location score for each parcel in the SCAG region. InfoUSA business establishment data (2016) provide the locations of business coded as grocery stores and healthcare provider offices, while the California Protected Areas Database (2017) was used to find open spaces such as parks and beaches. Since open space varies in size, sirce network data was used to convert his into a rough approximation of 'units' of open space, which are equivalent to a city block's worth of open space. This unit is not consistent across the region. This dataset includes the number of grocery stores, healthcare provider offices, and units of open space which can be reached in one mile on the steet network from each parcel in the region. Since accessibility to groceries, healthcare offices, and open space varies greatly across the region, HELPR's documentation indicates the minimum, median, mean, and the condition of the control of th		Environmental Justice, Equity, and Inclusion	Data is not strongly linked to the goal of the SoCal Greenprint and already present in other SCAG tools more focused on development
Connect SoCal Constrained Areas	SCAG	There are inherent constraints to expansive regional growth and Connect SoCal recognizes locations that are susceptible to natural hazards and a changing climate. Options have been emphasized that conserve important farmland, resource areas and hablata corridors, while envisioned growth on lands that see will be decreased. The growth constraints outlined below are used to articulate where future growth is not encouraged. Although these constraints were used for modeling purposes, for implementation the decision of where to permit growth is determined by each local land use authority.	https://scag.ca.gov/sites/main/files/file-attachments/0903fconnectsocal_sustainable-communities-strategy.pdf?1606002097_		
Outdoor lighting systems (LA city)	City of Los Angeles	This geographic layer shows the location and characteristics of the City of Los Angeles Street Lights. This data is maintained by the Bureau of Street Lighting.	https://www.arcgis.com/home/item.html?id=cd87e5a63d1745f481f8eafc3d89731d_	Built Environment	Only covers the city of LA, switched to global light pollution map
Airport noise contours	LA County	Airport Noise Contours - for airports in Los Angeles County.	https://egis-lacounty.hub.arcgis.com/datasets/airport-noise-contours-1	Built Environment	Switched to Bureau of Transportation Statistics Noise map which includes passenger rail, aviation, and road noise
Higher opportunity area	SCAG HELPR	Filters based on 2020 Opportunity Scoring from the 2020 HCD/TCAC opportunity indicators. In order to further objectives related to Affirmatively Furthering Fair Housing (AFFH), HCD has emphasized access to opportunity as a criteria for siting lower-income housing. A simple yet straightforward analytical approach is to use the HCD/TCAC opportunity soon greasures, which identify census tracts based on a variety of indicators. HELPR has pinned these data to individual parcels, this filter identifies parcels based on whether they are in a highest, high, moderate/changing, moderate, low resource, or high segregation/poverty tract.	https://maps.scag.ca.gov/helpr/	Built Environment	We included the HCD/TCAC opportunity map instead
Broadband access	CA Public Utilities Commission	The CPUC collects data once a year to provide California residents a means to look up information about the broadband services available to them via the California Interactive Broadband Map. The data also provides a first look at area eligibility for california Advanced Services Fund (ASSF) applicants. Equally important, the data inform public policies intended to make sure broadband is available throughout California, and to promote digital literacy and broadband usage.	https://www.broadbandmap.ca.gov/	Built Environment	We heard that this information was not particularly useful to users during the rapid assessment process and it was unclear how they could use this information
Popuation density by Census Tract	Census/ACS by Tract	Population density	httos://data.census.gov/cedsci/	Environmental Justice, Equity, and Inclusion	It was challenging which demographic information would be useful in a tool like the Greenprint. We instead plan to link out to the Census website and will have reporting by census block so users can look at the full suite of demographic data from the census website.
Highway Climate Vulnerability Assessment	CalTrans	The Caltrans Vulnerability Assessment Statewide Summary Report provides an overview and synthesis of the results of the 12 District Vulnerability Assessment Summary Reports and highlights Caltrans' planned next steps. Advancing these next steps will enable Caltrans to incorporate climate change assessments into project development and nitigrate such considerations from multiple aspects of agency decisions: These efforts will culminate in a resilient highway network for the State of California.	https://doi.ca.gov/-imedia/dot-media/programs/transportation-planning/documents/office-of-smart-mobility-and-climate-change/caltrans-climate-change-vulnerability-assessment-statewide-summary-feb2021-a11y.pdf	Built Environment	Removed because we have riskalresilience for climate driven disasters and we have miles of road so you can get a rough estimate of impact
Regional transit projects 2040 line	Connect SoCal	Expected regional transit projects for 2040.	https://scag.ca.gov/connect-socal_	Built Environment	Removed and instead include transit priority areas and high quality transit areas.
Probabilistic Seismic Hazard Assessment	usgs	The 2018 Update of the U.S. National Seismin Hazard Model defines the potential for sattlequake ground shaking for verticus probability levels across the contentional United States and is applied in Seismin provision of building codes, insurancer at structures, risk assessments, and other public policy. The updated model represents are successful to the best available science in earthquake hazards and incorporates new findings on earthquake ground shaking, seismicity, and long-period amplification over deep sedimentary basins. The win model repress an update of the seismic hazard model; previous versions were developed in 1996, 2002, 2008, and 2014.	https://www.usgs.gov/natural-hazards/earthquake-hazards/seismic-hazard-maps-and-site-specific-data_	Vulnerabilities and Resilience	Replaced with earthquake shaking potential from the CA Geological Survey
Forest structure and fuels (Surface Fuels and Ladder Fuels)	Forest Observatory	Describes forest canopy characteristics and landscape level fuel characteristics to understand their potential contributions to fire.	https://forestobservatory.com/	Vulnerabilities and Resilience	Removed because we have fire severity maps from CalFire and it require some interpretation to create a fire risk severity index.
Drinking Water System Area Boundaries	CA Water Board	Intended to assist the public with identifying a public water system (PWS) serving a specified area, a government agency who regulates the water system and other	https://gispublic.waterboards.ca.gov/portal/apps/webappviewer/index.html?id=272351aa7db14435989647a86e6d3ad8	Water Resources	We instead included water districts and drinking water supply watersheds.

Foundable Control (1997) Foundable Control (19						
100 per foodpan Febron 100 60 year foodpan 100 febron control of the control of t	Forest Carbon	Christopher W.; Griffith, Douglas M. 2013. Forest carbon stocks of the contiguous United States (2000-2009). Newfown Square, PA: U.S. Department of Agriculture, Forest Service, Northern Research Station. https://doi.org/10.2737/RDS-	forest carbon density were developed for the contiguous United States using the annual forest inventor, conducted by the USDA Forest Service Forest Inventory and Analysis (FIA) program, MODIS satellite imageny, and annilary geospatial datasets. This data was processed to include live tree shoveground forest carbon, fivers down dead carbon, forest little carbon, forest standing dead carbon, and forest carbon forest carb	https://apps.fs.usda.gov/fsgisx01/rest/services/RDW_ForestEcology/FIA_AboveGroundForestCarbon/ImageServer_	Habitat and Biodiversity	We already include a carbon layer from the California Air Resources Board
Particular Par	100-year floodplain	Fathom	The 500 year flood zone is a designated area with a 1 in 100, or 1-percent, chance of a flood at that level occurring in any given year	https://www.fathom.global/fathom-us	Vulnerabilities and Resilience	Replaced with FEMA flood maps because we heard in the rapid assessment process that the FEMA maps are the preferred maps for CEQA evaluation
SCAG HELPR Communication Strategy (PTPPSCS) provides agreed in access position from the content of the content	500-year floodplain	Fathom		https://www.fathom.global/fathom-us_	Vulnerabilities and Resilience	Replaced with FEMA flood maps because we heard in the rapid assessment process that the FEMA maps are the preferred maps for CEQA evaluation
Communities Strategy (RTPGSS), prioritizes growth in areas included and phylicality transfer area (2045) sead on their ability is apport sudrainable transportation. Correct SCGI also de-emptation growth contracts and or included in priority growth areas and clusters. It is a priority of the contract	Job centers		Communities Strategy (RTP/SCS), prioritizes growth in areas including job centers, ineighborhood mobility areas, and high-quality transal rease (2045) based on their ability to support sustainable transportation. Connect SoCal also de-emphasizes growth constraint areas based on environmental factors—these were broken into absolute constraints and variable constraints based on severity. See the Connect SoCal Socializable Communities Strategy Technical Report Orientals, size ordering the Socializable Communities Strategy Technical Report Orientals, size ordering and provided the social		Environmental Justice, Equity, and Inclusion	Included in priority growth areas
Farmland Under Threat American Farmland Trust American Farmland Under Threat American Farmland Trust Aprical fure and Working Lands Aprical fure and Explain Septiments Aprical fure and Septiments	Neighborhood mobility areas	SCAG HELPR	Communities Strategy (RTPiSCS), prioritizes growth in areas including job centers, neighborhood mobility areas, and high-quality transal tames (2465) based on their ability to support sustainable transportation. Connect SoCal also de-emphasizes growth constraint areas based on environmental factors—these were broken into absolute constraints and variable constraints based on severity. See the Connect SoCal Sustainable Communities Strategy Technical Report for details; also note that the decision of where to permit growth is determined by local land use authorities and not		Environmental Justice, Equity, and Inclusion	Included in priority growth areas
Native Land Digital A global map of native and indigenous territories https://matve-land.ca/ Tribal Land US Census 2019 Tribal Land Boundaries https://www.z.census.gov/geo/tiger/TIGER2019/AIANNH/ Tribal Land PAD-US 2020 Tribal Land Boundaries https://www.x.census.gov/geo/tiger/TIGER2019/AIANNH/ Environmental Justice, Equity, Native American Heritage Commission's Digital native Air Research Ai	Farmland Under Threat	American Farmland Trust	extent, diversity, location, and quality of agricultural land in the continental U.S.—as well as the threats to this land from expanding commercial, industrial, and residential	https://csp-fut.appspot.com/		Only shows areas that have been converted, the CA FMMP data captures the agricultural data in the state better.
Tribal Land US Census 2019 Tribal Land Boundaries https://www.ac.eersus.gov/geo/tiger/TIGER2019/AANNH/ Services and Inclusion Instant. Tribal Land PAD-US 2020 Tribal Land Boundaries https://www.sciencebase.gov/catalog/item/5f186a2082cef313ed843257 Environmental Justice, Equity, Native American Heritage Commission's Digital Autority of Commission's Digital Auto	Native Lands	Native Land Digital	A global map of native and indigenous territories	https://native-land.ca/		Stakeholders we talked to recommended using the Ca Native American Heritage Commission's Digital Atlas instead.
Tribal Land PAD-US 2020 Tribal Land Boundaries https://www.sciencebase.gov/catalog/item/5f186a2082cef313ed843257 and Inclusion instead. Tribal Land Boundaries https://www.sciencebase.gov/catalog/item/5f186a2082cef313ed843257 and Inclusion instead. Mildille Road Kills - hotspots Shilling. 2017) and hotspot analysis (Shilling. and Shilling. 2017) and hotspot just those reported to CHP or by the "public", which for us is mostly agency biologists. just those reported to CHP or by the "public", which for us is mostly agency biologists.	Tribal Land	US Census 2019	Tribal Land Boundaries	https://www2.census.gov/geo/tiger/TIGER2019/AIANNH/	Environmental Justice, Equity, and Inclusion	Stakeholders we talked to recommended using the C. Native American Heritage Commission's Digital Atlas instead.
Wildlife Road Kills - hotspots Shilling, 2017) and hotspot analysis (Shilling and the great proported to CHP or type the "public", which for a decision was analysis (Shilling and the great proported to CHP or type the "public" which for a decision was analysis (Shilling and the great proported to CHP or type the "public" which for a decision was analysis (Shilling and the great proported to CHP or type the "public" which for a decision was analysis (Shilling and the great proported to CHP or type the "public" which for a decision was analysis (Shilling and the great proported to CHP or type the "public" which for a decision was analysis (Shilling and the great proported to CHP or type the "public" which for a decision was analysis (Shilling and the great proported to CHP or type the "public" which for a decision was analysis (Shilling and the great proported to CHP or type the "public" which for a decision was analysis (Shilling and the great proported to CHP or type the "public" which for a decision was analysis (Shilling and the great proported to CHP or type the "public" which for a decision was analysis (Shilling and the great proported to CHP or type the "public" which for a decision was analysis (Shilling and the great proported to CHP or type the "public" which for a decision was analysis (Shilling and the great proported to CHP or type the "public" which for a decision was analysis (Shilling and the great proported to CHP or type the "public" which for a decision was analysis (Shilling and the great proported to CHP or type the "public" which for a decision was a decision was analysis (Shilling and the great proported to CHP or type the "public" which for a decision was a decisio	Tribal Land	PAD-US 2020	Tribal Land Boundaries	https://www.sciencebase.gov/catalog/item/5f186a2082cef313ed843257		Stakeholders we talked to recommended using the Condition American Heritage Commission's Digital Atlas instead.
	Wildlife Road Kills - hotspots	Shilling, 2017) and hotspot analysis (Shilling and	These data include large mammal WVC for 2009 to 2018, but do not include all WVC, just those reported to CHP or by the "public", which for us is mostly agency biologists.	https://roadecology.ucdavis.edu/hotspots/map.	Habitat and Biodiversity	Not directly tied to the goals of the Greenprint

Attachment: ATTACHMENT F - Correspondence from Margaret Sohagi, Esq regarding CEQA(SoCal Greenprint Update)

MARGARET MOORE SOHAGI NICOLE HOEKSMA GORDON R. TYSON SOHAGI

MARK J.G. DESROSIERS MILJA M. MIRIC PAIGE E. SAMBLANET

ALBERT I. HERSON ANNE C.H. LYNCH

OF COUNSEL



The Sohagi Law Group, PLC 11999 San Vicente Boulevard Suite 15° Los Angeles, California 9004°

Sacramento Office 1104 Corporate Way Sacramento, California 9583

> 310.475.5700 1 310.418.2105 (msohagi@sohagi.com [

MEMORANDUM

TO: Jason Greenspan,

Manager, Sustainable and Resilient Development

Southern California Association of Governments ("SCAG")

FROM: Margaret M. Sohagi, Esq.

SUBJECT: SoCal Greenprint

DATE: September 30, 2021

I. PURPOSE OF MEMORANDUM

Certain stakeholders assert the SoCal Greenprint ("Greenprint") tool could be used to challenge a project's compliance with the California Environmental Quality Act (Pub. Resources Code, § 21000 et seq., hereafter, "CEQA"; Title 14 Cal. Code Regs., § 15000 et seq., hereafter "CEQA Guidelines"). SCAG has asked if the Greenprint *by itself* is evidence of "significant" or "substantial" new information triggering recirculation or subsequent environmental review under CEQA.

II. CONCLUSION

The Greenprint tool, once fully developed, will allow users to create maps and reports using existing data and information. As such, the Greenprint does not disrupt the traditional CEQA process in any way, nor does it interfere with a public agency's exercise of discretion when evaluating projects under CEQA. Specifically, the Greenprint is not, by itself, evidence of new information that would trigger additional CEQA review. And while nothing can prevent project opponents from filing a CEQA lawsuit, the Greenprint by itself does not increase their chances of succeeding in court.

III. PROJECT BACKGROUND

The Greenprint is a part of SCAG's larger Geographic Information Services ("GIS") program, which was initiated in the 1980's to provide information to all

Jason Greenspan SOUTHERN CALIFORNIA ASSOCIATION OF GOVERNMENTS September 30, 2021 Page 2

stakeholders in the Southern California region¹. The Greenprint is an online regional mapping tool that, when fully developed and operational, will provide public access to multiple data layers that already exist and are available to the public². Specifically, "The SoCal Greenprint will compile more than one hundred existing data sources into interactive maps that help stakeholders visualize how to better integrate nature into future growth and development. The Greenprint is not a 'plan,' nor is it intended to produce any new data; rather it will aggregate data from existing public sources to support local jurisdictions, transportation agencies, developers, non-profits and other stakeholders..." (https://scag.ca.gov/pod/socal-greenprint-proposed-data-layer-list). For example, the Greenprint includes frequently used databases such as the California Natural Diversity Database ("CNDDB") published by California Fish and Wildlife Service, the Fire Hazard Severity Zones Maps published by Cal Fire, coastal zone boundaries mapped by the California Coastal Commission and data already published via SCAG's open portal. The Greenprint does not modify the data that is available as part of the tool.

IV. THE GREENPRINT DOES NOT CONSTRAIN PUBLIC AGENCY DISCRETION UNDER CEQA

A key step in the CEQA process is to identify whether a proposed project has a significant effect on the environment, meaning a substantial, or potentially substantial, adverse change in the environment. (Pub. Resources Code, §§ 21002.1(a) and 21068; CEQA Guidelines, §§ 15002, and 15382(b).) Determining whether an impact is significant requires more than the mere presentment of data. Rather, it requires discretion on the part of the public agency that reviews the project. "The determination of whether a project may have a significant effect on the environment calls for careful judgment on the part of the public agency involved, based to the extent possible on scientific and factual data. An ironclad definition of significant effect is not always possible because the significance of an activity may vary with the setting. For example, an activity which may not be significant in an urban area may be may significant in a rural area." (CEQA Guidelines, § 15064(b)(1); Jensen v. City of Santa Rosa (2018) 23 Cal.App.5th 877, 887.) A critical step for this analysis involves applying "thresholds of significance" to determine significant environmental effects. (CEQA Guidelines, § 15064.7(b)(2);

¹ The Greenprint also implements Connect SoCal, its certified Program Environmental Impact Report and Addendum, including mitigation measures SMM AG-2 and SMM Bio-2.

² This memorandum's conclusions are premised on the understanding, as represented in the staff report, that all data sets in the Greenprint tool are existing and publicly available. Public availability is not precluded merely because a data source may require a user to acknowledge license restrictions, or may require certain software to retrieve data.

Jason Greenspan

SOUTHERN CALIFORNIA ASSOCIATION OF GOVERNMENTS

September 30, 2021

Page 3

Mission Bay Alliance v. Office of Community Investment & Infrastructure (2016) 6 Cal. App.5th 160, 192 ["The lead agency has substantial discretion in determining the appropriate threshold of significance to evaluate the severity of a particular impact."].)

Therefore, as an initial matter, while data is needed for CEQA analysis, it is important to note that data, by itself, is not an "analysis." And the Greenprint, a standalone tool that provides users the ability to map data layers from sources that are available to the public, does not impinge on a jurisdiction's discretion to analyze projects under CEQA, nor does the Greenprint modify a jurisdiction's CEQA review process. (See CEQA Guidelines, § 15121(b) [stating that "information in the EIR does not control the agency's ultimate discretion on the project" and noting that the lead agency has discretion to "decide whether or how to approve or carry out the project."].)

V. THE GREENPRINT IS NOT EVIDENCE OF "SIGNIFICANT NEW INFORMATION" TRIGGERING RECIRCULATION OF A CEQA DOCUMENT

Some stakeholders suggest project opponents may inundate a project record with information containing multiple data layers from the Greenprint prior to project approval, resulting in an agency's need to counter such information with substantial evidence. They further suggest that, in turn, this will lead to recirculation of the CEQA document, project delays and greater litigation exposure. Stakeholders asserting this position point to an urgent need for local jurisdictions to approve housing elements and housing projects as prime examples of projects that could be constrained.

Concerns about delays and an enhanced risk of litigation are unfounded. Any data proffered by project opponents already exists outside of the Greenprint and can readily be submitted into the project record prior to project approval – regardless of whether the Greenprint is developed. Nothing about the Greenprint modifies CEQA protocols; agencies will proceed with their standard practice of reviewing the evidence submitted within the agency's established timeframes and respond as appropriate. Similarly, the longstanding test triggering recirculation of a CEQA document has not changed. The California Supreme Court has made clear that recirculation is intended to be the *exception*, not the rule. (*Laurel Heights Improvement Assn. v. Regents of University of California* (1993) 6 Cal.4th 1112, 1130; see also *Environmental Council of Sacramento v. City of Sacramento* (2020) 45 Cal.App.5th 1020, 1034 [recirculation was not required when the EIR adequately discussed greenhouse gas impacts and petitioners did not meet their burden of showing that the EIR underestimated traffic impact.].) CEQA only requires recirculation in specific situations such as when, for example:

Jason Greenspan SOUTHERN CALIFORNIA ASSOCIATION OF GOVERNMENTS September 30, 2021 Page 4

- 1. A new significant environmental impact would result from the project or from a new mitigation measure proposed to be implemented;
- 2. A substantial increase in the severity of an environmental impact would result unless mitigation measures are adopted that reduce the impact to a level of insignificance;
- 3. A feasible project alternative or mitigation measure considerably different from others previously analyzed would clearly lessen the environmental impacts of the project, but the project's proponents decline to adopt it;
- 4. The draft EIR was so fundamentally and basically inadequate and conclusory in nature that meaningful public review and comment were precluded. (*Mountain Lion Coalition v. Fish and Game Com.* (1989) 214 Cal.App.3d 1043) ...
- (b) Recirculation is not required where the new information added to the EIR merely clarifies or amplifies or makes insignificant modifications in an adequate EIR.

(Pub. Resources Code, § 21092.1; CEQA Guidelines, §§ 15088.5(a), (b).)

Nothing about the Greenprint, or the data layers that will be available to users as part of the Greenprint, increases the legal necessity to recirculate CEQA documents under this test because the data already exists and is available.

Contrary to the assertions from some stakeholders, an articulated purpose of the Greenprint is to assist in *expediting* the CEQA compliance process by providing a tool that is readily available at the outset of the CEQA process. All stakeholders, including environmental consultants tasked with document preparation for public agencies and project applicants, can avail themselves of the data early-on. "Late hit" comments and "data drops" become even more inexcusable. (See *Citizens for Responsible Equitable Environmental Development v. City of San Diego* (2011) 196 Cal.App.4th 515, 530 [finding that petitioner failed to "fairly present information" to City council when petitioner submitted a DVD containing thousands of pages of documents and data to City clerk on the day of the noticed public hearing, and thus failed to satisfy the exhaustion doctrine.].) And while nothing prevents project opponents from filing a CEQA lawsuit, nothing about the Greenprint tool itself creates or unleashes viable, new claims.

Jason Greenspan

SOUTHERN CALIFORNIA ASSOCIATION OF GOVERNMENTS

September 30, 2021

Page 5

VI. THE GREENPRINT IS NOT EVIDENCE OF "SUBSTANTIAL NEW INFORMATION" TRIGGERING SUPPLEMENTAL REVIEW

Some stakeholders also express concern that once a project, such as a specific plan, is approved in compliance with CEQA, parties may use the Greenprint tool to trigger additional environmental review for later implementing actions, such as tentative maps or use permits. Not so. CEQA includes a strong presumption against requiring additional environmental review after a CEQA document has been approved. This presumption was adopted to implement the legislative policy favoring prompt resolution of challenges to the decisions of public agencies regarding land use. (*Citizens for a Megaplex-Free Alameda v. City of Alameda* (2007) 149 Cal.App.4th 91, 111.) In fact, public agencies are *prohibited* from conducting supplemental review unless one of these narrow exceptions apply:

- 1. Substantial changes in the project are proposed;
- 2. Substantial changes occur in circumstances with respect to the circumstances under which the project is undertaken that will require major revisions in the EIR or Negative Declaration;
- 3. New information of substantial importance to the project that was not known and could not have been know when the EIR or Negative Declaration is adopted becomes available and shows any of the following:
- (A) The project will have one or more significant effects not discussed in the previous EIR or negative declaration;
- (B) Significant effects previously examined will be substantially more severe than shown in the previous EIR;
- (C) Mitigation measures or alternatives previously found not to be feasible would in fact be feasible, and would substantially reduce one or more significant effects of the project, but the project proponents decline to adopt the mitigation measure or alternative;
- (D) Mitigation measures or alternatives which are considerably different from those analyzed in the previous EIR would substantially reduce one or more significant effects on the environment, but the project proponents decline to adopt the mitigation measure or alternative.

Jason Greenspan

SOUTHERN CALIFORNIA ASSOCIATION OF GOVERNMENTS

September 30, 2021

Page 6

(Pub. Resources Code, § 21166; CEQA Guidelines, § 15162(a).)

Most relevant here is whether the Greenprint qualifies as "significant new information" under number 3 above. The answer is "No." The "new information" trigger requires, among other things, that the information "could not have been known." The Greenprint simply permits existing data to be viewed on maps or in reports, and the existing data is already available to the public. Thus, the data is already known. Most relevant is *Citizens for a Responsible Equitable Environmental Development v. City of San Diego, supra*, 196 Cal.App.4th at 531, in which the court held an agency's determination that impacts relating to global warming caused by greenhouse gas emissions were not "new information" because that information had been available at the time the EIR was certified. (See also *A Local & Reg'l Monitor (ALARM) v. City of Los Angeles* (1993) 12 Cal.App.4th 1773, 1802 [letter in question merely quantified a conclusion implicit in the original traffic study.].)

Furthermore, even without the benefit of the statutory presumption against supplemental environmental review, courts regularly conclude that new technical information is not grounds for recirculation or additional analysis. For example, in *Planning and Conservation League v. Castaic Lake Water Agency* (2009) 180 Cal.App.4th 210, appellants contended the EIR improperly relied upon an outmoded hydrological model. The court concluded that the updated model did not need to be utilized in the EIR. Similarly, in *Bay Area Citizens v. Association of Bay Area Governments* (2016) 248 Cal.App.4th 966, 1017, the court concluded that new regulatory requirements under the Pavley II standards did not need to be utilized in the Draft EIR, as it would not have been feasible because they were released four months prior to the EIR's release. (See also *Santa Clarita Organization for Planning the Environment v. County of Los Angeles* (2007) 157 Cal.App.4th 149, 161.) Significantly, unlike the cited cases, the proposed Greenprint is not a new model or new data, it simply allows users to create maps and reports with existing information.

At bottom, well-established CEQA law disfavors additional environmental review after a project has been approved. The Greenprint by itself does not trigger the narrow exceptions to this rule.

W:\C\320\005\00681150.DOCX

Attachment G

SoCal Greenprint Outreach, Data Vetting Process, Use, and Documentation

This document describes (1) stakeholders involved that informed the initial selection of data layers for the SoCal Greenprint; (2) how proposed data layers in the SoCal Greenprint were selected; (3) how the data elements would be utilized in the tool and displayed; and (4) how data elements will be documented within the SoCal Greenprint website.

1) SoCal Greenprint Outreach

The planning process for the SoCal Greenprint was launched in 2019 and has included input from a diverse group of stakeholders in the fields of planning, land development, transportation, infrastructure, conservation, and community organization. The project's first year entailed extensive, targeted outreach to stakeholders to gain insight on the tool's potential key users, uses, main themes, and the most useful datasets to include. More than 60 organizations, representing every county in the SCAG region, have participated in the development process.

SCAG and The Nature Conservancy (TNC) have also assembled an advisory Steering Committee to provide SCAG staff with ongoing guidance on the development of the tool. Steering Committee members attend monthly meetings with SCAG, TNC, and GreenInfo Network (GIN) to provide feedback and assist with outreach and identifying key contacts. Steering Committee participants have included representatives from Audubon California, East Yard Communities for Environmental Justice, Friends of Harbors Beaches and Parks, Nature for All, Tataviam Land Conservancy, and UCLA Institute of the Environment and Sustainability, among others.

TNC and SCAG also assembled a Strategic Advisory Committee and a Science and Methods Advisory Committee that include experts and external stakeholders from the building industry, local governments, infrastructure and natural resource agencies, conservation organizations, community organizations, landowners, parks and open space districts, scientists, and academia. Committees were assembled to reflect the diversity of people, landscapes, and experiences within the SCAG region to help the tool be meaningful for key users. Committee participants are asked to contribute actively in meetings and provide feedback to SCAG and the TNC team at key inflection points throughout the data gathering, development, and refinement process.

Strategic Advisory Committee Membership:

First Name	Last Name	Organization
Francis	Appiah	Caltrans
Merrill	Berge	Climate First: Replacing Oil and Gas
Jessica	Cervantes	From Lot to Spot
Danielle	Dolan	Local Government Commission
Amanda	Fagan	Ventura County Transportation Commission
Jennifer	Ganata	Communities for a Better Environment
Kara	Heckert	American Farmland Trust
Andrew	Henderson	The Henderson Law Firm
Lesley	Hill	Orange County Transportation Authority

Thuy	Hua	Los Angeles County Department of Regional Planning
Natasha	Keefer	Clean Power Alliance of Southern California
Tanvi	Lal	ICF
Josh	Lee	San Bernardino County Transportation Authority
Yvette	Lopez-Ledesma	The Wilderness Society
Luis	Olmedo	Comite Civico Del Valle, Inc.
Monica	Palmeira	California Public Utilities Commission
Silvia	Paz	Alianza
Daniel	Peeden	Assemblymember Gomez Reyes
Paolo	Perrone	Trust for Public Land
Tracy	Quinn	Metropolitan Water District & Natural Resources Defense Council
Brittany	Rivas	LAANE
Carlos	Rodriguez	BIA Baldy View Chapter
Ali	Sahabi	Optimum Group LLC
Karen	Schmidt	Ventura County Resident
Emily	Tibbott	Strategic Growth Council
Marybeth	Vergara-Garcia	Rivers and Mountains Conservancy
		Building Industry Association of Southern California - Orange County
Adam	Wood	Chapter
Cameron	Yee	CAUSE
Lucas	Zucker	CAUSE

Science and Methods Advisory Committee Membership:

First Name	Last Name	Organization
Katie	Barrows	Coachella Valley Association of Governments
Derek	Booth	University of California, Santa Barbara
Jon	Christensen	University of California, Los Angeles
Frank	Davis	University of California, Santa Barbara
Sabrina L.	Drill	University of California, Cooperative Extension, Los Angeles
Melodie	Grubbs	University of Southern California, Sea Grant Program
Rick	Halsey	Chaparral Institute
Megan	Jennings	San Diego State University
Travis	Longcore	UCLA/LandIQ
Chris	McDonald	UC Cooperative Extension, San Bernardino County
Beatriz	Nobua-Behrmann	UC Cooperative Extension, Los Angeles & Orange County
Miguel	Ordenana	Los Angeles County Natural History Museum
Diana	Ruiz	Riverside-Corona Resource Conservation District
Matt	Shapero	UC Cooperative Extension, Ventura County/Santa Barbara County
Eric	Stein	Southern California Coastal Water Resource Project
Eric	Wood	California State University, Los Angeles
Tiffany	Yap	Center for Biological Diversity
Sam	Young	California Native Plant Society

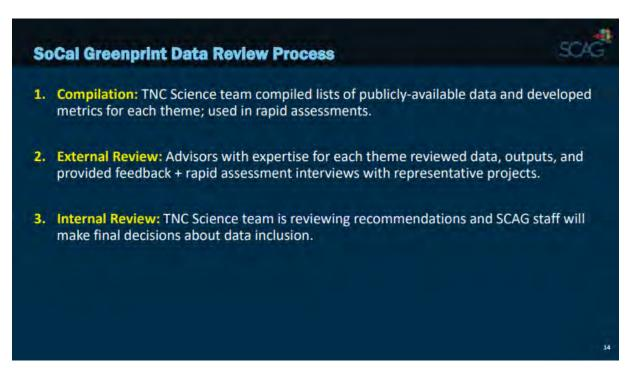
This includes:

- Connecting with regional stakeholders who should be engaged or might provide additional expertise;
- Providing input on themes and data outputs, and identifying sources of data;
- Providing feedback on data communication and interpretation; and
- Supporting developing case studies and participating in beta testing of the Greenprint tool.

An important element of the project entails interviews with key stakeholders, including members of the building and development community. "Rapid Assessment" sessions have been conducted with various organizations to identify their priorities and walk individual stakeholders through potential data outputs for inclusion in the Greenprint. These sessions have been held with representatives of the Building Industry Association of Southern California (BIASC), Los Angeles County Planning Department, Riverside Corona Resource Conservation District, Sierra Club, Clean Power Alliance, and San Bernardino County Transportation Authority (SBCTA). Additional invitations for Rapid Assessment sessions were extended to local jurisdictions, county transportation commissions, subregions, community-based organizations, and local conservancies.

2) SoCal Greenprint Data Vetting Process

The SoCal Greenprint utilizes an established data vetting process that builds on stakeholder feedback, and is reflected in the <u>slides shared with Regional Council</u> at the July 1st meeting (slide 14):



Data Compilation:

• Since the SoCal Greenprint launched in January 2020, SCAG and The Nature Conservancy (TNC) have done active outreach to understand what datasets are available across the SCAG region.

- Through multiple meetings with individual scientists (agency, academic, and non-profit) as well as outreach to a wide array of stakeholders, the team has solicited advice on datasets to include.
- Following the first advisors meeting in May 2020, SCAG and TNC solicited feedback via a survey asking for recommendations of datasets and planning tools to integrate into the SoCal Greenprint. The team tracked all data recommendations from advisors and reviewed statewide and SCAG datasets related to the themes guiding the organization of the Greenprint. After the second advisory committee meeting in December 2020, we again solicited advisors for feedback and recommendations for data to guide the development of the Greenprint.

External Review:

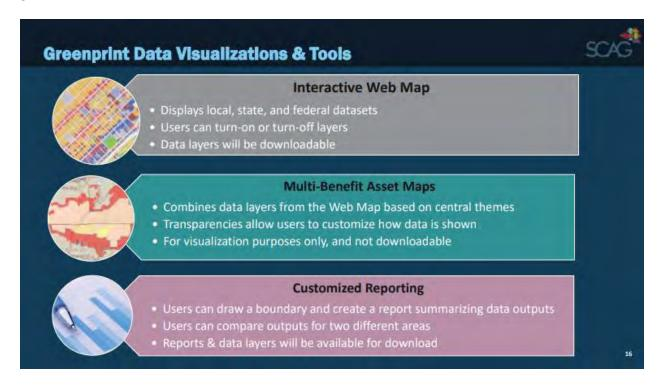
- SCAG and TNC then included recommended and public agency datasets to support the Rapid
 Assessment process in early 2021. Rapid Assessments are a dedicated session for specific
 stakeholders to understand data elements useful for their work, and how the SoCal Greenprint
 could best support decision-making in the conservation space. Based on feedback from Rapid
 Assessment partners (including representatives from the Building Industry Association), the team
 further refined which datasets to include and added additional datasets.
- From there, we solicited feedback from over 30 scientists and stakeholders across the SCAG region in an open review period, and hosted a dedicated workshop where participants were given an in-depth overview of the data and technical aspects of the tool and had an extended question and answer period with SCAG and TNC Staff.
- The six data themes for the project were created based stakeholder feedback, taking into account the data that was recommended, and were subsequently vetted with project advisors. These themes are Agriculture_& Working Lands, Biodiversity & Habitat, Built Environment, Environmental Justice, Equity and Inclusion, Vulnerabilities and Ecological Resilience, and Water Resources. Most proposed data layers fall distinctly in one theme. For layers that could fall within more than one area, stakeholder feedback helped to identify what data elements should be associated with each theme.
- In general, datasets that covered the entire region, were already existing, publicly available, and supported the goals of the Greenprint were included. Where datasets were redundant, the team chose the dataset that stakeholders cited as using most frequently or most important to their work. When data was found to be incomplete, potentially biased, or outside the scope of the Greenprint, it was removed.
- For datasets that are reflective of policy decisions from a government authority (e.g. general plan land use, high quality transit areas, etc.), these data elements are included if they are reflective of existing or planned outcomes and are relevant to inform future development projects. Parcel-based general plan land use, for instance, is a data-driven manifestation of policies in a general plan. Since the prescribed and allowable use for each parcel is distinct, enforceable, and represent a concrete data element, this information is relevant to the tool since land use restrictions are extremely important for informing future development projects.

Internal Review:

• Finally, the SoCal Greenprint Steering Committee, Science Committee, and Advisory Committee will be reviewing recommendations, and SCAG staff will make final decisions about data inclusion.

3) Use of Data in the SoCal Greenprint Tool

Each dataset will be used in the same way on the SoCal Greenprint platform, which will allow users to view data by one of several methods. As shared with Regional Council on July 1 (refer to slide 16), these methods include: (1) interactive web maps with individual layers for viewing, (2) multi-benefit asset maps that combine data layers by theme, and (3) customized reporting that explain data outputs for a usergenerated area:



- 1. An interactive webmap function will allow users to view any individual data layer on its own, or a combination of layers. The map allows users to turn on and turn off layers and adjust transparencies so that data is presented in a customizable and easy to use fashion. Layers will be shown in their native versions, and will not be altered. The fashion in which attributes from layers will be depicted is informed by the science advisors and other project stakeholders. For additional details on what information from each data element will be depicted, please refer to the descriptions included on the SoCal Greenprint Proposed Data Layer List.
- 2. Multi-benefit asset maps combine data layers along a common theme (Agriculture & Working Lands, Biodiversity & Habitat, Built Environment, Environmental Justice, Equity and Inclusion, Vulnerabilities and Ecological Resilience, and Water Resources), and are used for visualization purposes. The application of this data is flexible and priorities are user driven, as users can toggle transparencies to see how benefits within that data theme vary by area based on what's important to them. This enables users to view data based on their unique needs and perspectives.
- 3. Users can access customized summary reports for an area by drawing boundaries in the application or adding a shapefile with boundaries. The tool will generate reports summarizing underlying data elements in the area, and users can compare two areas side-by-side if desired. Reports and the underlying data will be available for download.

4) <u>Documentation of Data & Use Limitations in the SoCal Greenprint Tool</u>

Consistent with SCAG's past and current practice, all data layers included in the SoCal Greenprint will feature individual background information on methods, limitations, sourcing, as well as guidance on their proper use, including:

- A narrative glossary definition explaining what the measure is in user-friendly terms;
- A description of the methodology used to include the data. If any more complex formulas were used, those will be detailed;
- Names, URLs, and last-updated date for data source(s). Usually a single source, but in rare
 instances one measure might draw on two data sources. In all cases, URLs will link back to the
 original source of the data; and
- Minimum reporting size. Where data is accurate at larger areas but not smaller, we will display
 the minimum reporting size alongside the glossary entry. (Note that this reporting threshold will
 be used in the tool to hide reporting for measures that are not precise enough for a given area of
 interest report).

Further, layers will be combined in a single database for external use through an Automated Programming Interface (API), and the database will include metadata consistent with the Geospatial Metadata Standards and Guidelines established by the Federal Geographic Data Committee (FGDC), as such:

- Identification Information (originator, publication date, title, abstract, purpose, time period for content, currentness, progress, maintenance, etc.);
- Data Quality Information (attribute accuracy, completeness, positional accuracy, etc.);
- Spatial Data Organization Information (indirect spatial reference for locating data without using coordinates);
- Spatial Reference Information (geographic coordinate system, latitude and longitude, etc.);
- Entity and Attribute Information (detailed description of dataset, overview description, attribute domain values, etc.);
- Distribution Information (contact information for the individual or organization that distributes the data, a statement of liability assumed by the distributing individual or organization); and,
- Metadata Reference Information (date metadata was written, contact information for the metadata author, metadata standard, metadata access constraints, metadata use constraints).

Attachment: PowerPoint Presentation - SoCal Greenprint Hearing (SoCal Greenprint Update)

Greenprint Public Hearing

October 7, 2021 12:30 PM



www.scag.ca.gov

Agenda

Welcome, Introduction and Open the Public Hearing Hon. Clint Lorimore, SCAG President

Public Comment

Greenprint Overview Presentation
Jason Greenspan, Manager, Sustainable and Resilient Development

Questions from the Regional Council

Close Public Hearing

Regional Council Discussion and Potential Action



Welcome and Introduction



Open Public Hearing for Public Comment Period

Verbal Public Comment Instructions



- If participating via Zoom during the Public Comment Period, use the "raise hand" function on your computer and wait for SCAG staff to announce your name/phone number.
- For those who have joined the meeting by phone, if you wish to raise your hand to be recognize to speak, please press *9 and wait for SCAG staff to announce your name/phone number.
- Please unmute yourself when directed.
- Limit oral comments to <u>2 minutes</u>, or as otherwise directed by staff. A 30 second warning will be provided.
- Members of the public will be allowed to only speak once.
- Please use the chat box for any technical concerns or issues.

SoCal Greenprint Public Hearing

Overview Presentation October 7th, 2021

Jason Greenspan Manager, Sustainable and Resilient Development Department




www.scag.ca.gov

What is a Greenprint?

A tool to help users make better land use and transportation infrastructure decisions and support conservation investments based on the best available scientific data.







Implementation Pause & Subsequent Activities


On July 1st, 2021 the Regional Council voted to pause implementation on the SoCal Greenprint for at least 30 days and to hold a public hearing for further discussion, permitting staff to engage in further outreach with stakeholders.

Outreach since Pause Implementation:

- Proposed Data List & Survey
- August 24th Public Hearing
- Presentations to TWG and GLUE Council
- One-on-One Stakeholder meetings

Goals of the SoCal Greenprint





- Implement Connect SoCal
- Balance growth with conservation
- Accommodate infrastructure while protecting natural resources
- Address the lack of consistent, regional data and tools
- Better prioritize lands for mitigation investments
- Resource for our member agencies and stakeholders

The SoCal Greenprint will







Help decision makers plan for development with nature in mind



 Encourage and highlight conservation efforts that provide multiple benefits for nature and people



 Function as open resource for conservation information that anyone can access

Key Users of the SoCal Greenprint







Practitioners





Developers



Regional Policy: Connect SoCal

Connect SoCal - Core Vision

- Maintain and better manage the transportation network
- Expand mobility choices & locate housing/jobs/transit closer together
- Increase investment in transit and complete streets

Regional Goals

- Promote conservation of natural and agricultural lands & restoration of habitats
- Balance with regional housing production
- Natural & Farm Lands Conservation Technical Report

Climate Emergency (Resolution 21-628-1)

- Regional Council adopted January 2021
- Greenprint tool to highlight the benefits of natural lands, water and agricultural lands

Regional Policy: Sustainable Communities Strategies

Sustainable Communities Strategies

- Climate adaptation, hazard mitigation, & community resiliency support
- Renewable energy production, urban heat island, and carbon sequestration support
- Local food production
- Resource efficient development
- Regional wildlife connectivity
- Reduce consumption of resource areas, including agricultural land
- Public park space access



Connect SoCal PEIR

Mitigation Measures

- SMM AG-2: "SCAG shall use the Greenprint to identify priority conservation areas in support of advanced mitigation efforts in the region"
- SMM BIO-2: "New regional tools like the Greenprint will provide an easily accessible resource to help municipalities, conservation groups, developers and researchers prioritize lands for conservation based on the best available scientific data"

Lead agencies may use, amend, or not use measures identified in the PEIR as appropriate to address project-specific conditions. The determination of significance and identification of appropriate mitigation is solely the responsibility of the lead agency.

What is a Greenprint?

- A data tool that can help to advance the pace and scale of voluntary conservation in a region.
- A data tool that identifies landscape features that are important to residents and communities, like recreation, habitat, water resources, habitat, climate change resiliency or community.
- A data tool that illustrates how conservation values may work in concert with each other and with other values, like climate resilience.
- A resource that helps stakeholders understand factors in a specific area to help facilitate collaboration.
- An information tool to support data-driven decision making for infrastructure investments.

A Greenprint is <u>not...</u>

- A regulation, policy document, report, plan, or manual.
- An acquisition map or regulatory plan that puts constraints on land use for any public or private entity.
- A complete inventory of everything important within an area or new data set.
- A comprehensive solution for natural resource protection.
- A requirement that stakeholders engage in projects.
- An effort to subvert private property rights.

Project Outreach Priorities - Overview





- Project Committees
- 60+ advisors/4 interactive workshops
 - Direct stakeholder meetings
- 8 Rapid assessment interviews
- Developed 6 user profiles
- Consultation with SCAG's Regional Planning Working Groups

Summary of Feedback from August 24th Public Hearing



- 34 total speakers
- 41% expressed support
- 41% expressed concerns
- 9% expressed support and concerns
- 9% had general feedback or questions

Written Comments

- 39 total letters, 35 unique respondents/letters
- 74% expressed support
- 26% expressed concerns
- 17% of letters addressed specific data layers and 2 letters requested including additional data layers

Summary of Proposed Data Layer List Survey



4,200+

Stakeholders invited to take survey



33

Survey respondents



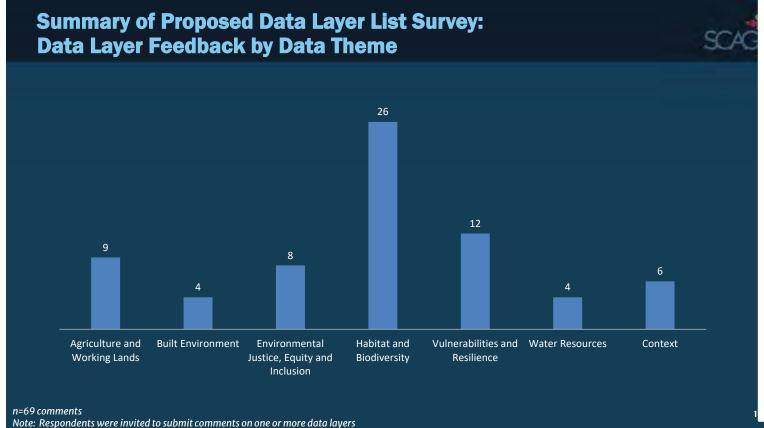
69

Comments on individual data layers



45

Data layers commented on



Attachment: PowerPoint Presentation - SoCal Greenprint Hearing (SoCal Greenprint Update)

Summary of Proposed Data Layer List Survey: Data Layer Feedback



Survey Question: "Please provide any comments or feedback you have on this data set."

75%

13%

9%

3%

0%

of comments were generally supportive of the data layer(s)

of comments offered suggestions to improve the data layer(s) or consider additional data of comments were
neutral with
respect to the data
layer(s)

of comments
expressed
concern over
the data layer(s)

of comments
requested
exclusion of the
data layer(s)

Supportive

Opposed

n=69 comments

Note: Respondents were invited to submit comments on one or more data layers

Summary of Proposed Data Layer List Survey: Sentiment on Project Goal



Survey Question: "... Do you have any questions or concerns about the goal of the SoCal Greenprint?"

0%

12%

53%

18%

of respondents expressed concern about the goal of the project of respondents expressed concern over <u>pausing or</u> <u>not completing</u> the project of respondents
expressed
no concern
about the
goal of the
project

of respondents expressed <u>other</u> <u>concerns</u> about the project

n=17 respondents

Note: Not all survey respondents provided an answer to this question; n includes 3 null responses

Attachment: PowerPoint Presentation - SoCal Greenprint Hearing (SoCal Greenprint Update)

Summary of Proposed Data Layer List Survey: General Project Concerns



Survey Question: "If you have any concerns about the SoCal Greenprint, please share those concerns."

27% 47%

13%

13%

of respondents expressed concern over the data content

of respondents expressed concern over <u>pausing or</u> not completing the project

of respondents expressed other of respondents expressed no

n=15 respondents Note: Not all survey respondents provided an answer to this question

Summary of Proposed Data Layer List Survey: Utility of the SoCal Greenprint



Survey Question: "... would the SoCal Greenprint be useful to your work?"

67%

3%

13%

of respondents reported "the **SoCal Greenprint** would be useful in my workflow"

of respondents reported "the SoCal Greenprint would not be useful to me, but could be useful to my colleagues and partners"

of respondents reported "I the SoCal Greenprint, but

of respondents reported "I need to learn more to decide"

of respondents reported "I have concerns about the SoCal Greenprint"

Useful

Have Concerns

Note: Not all survey respondents provided an answer to this question; n includes 2 null responses

Frequently Cited Questions, Comments and Concerns



- Land use authority & general plans inclusion
- Data alignment
- Intergovernmental Review Program (IGR)
- Dataset use
- Specific datasets
- Inoperable/misdirected links repaired
- Project timeline
- Consultant selection
- Connect SoCal Mitigation Measures
- Pertinence of California Environmental Quality Act (CEQA)

Data Vetting Criteria

- Data must be publicly available, meaning that existing datasets are available online or can be accessed if requested and/or licensed;
- Data was vetted for inclusion by science advisors; and,
- Data would support decision-making from the five key user groups identified through the planning process (planners, infrastructure agencies, developers, community-based organizations, and conservation organizations) based on suggestions and feedback from Science and Strategic Advisors;

20

Proposed Next Steps to Address Stakeholder Concerns

- Removal and/or replacement of certain data layers
- **Expanded Stakeholder Engagement and User Testing**
 - SCAG's Technical Working Group (TWG)
 - Scientific Advisors
 - Advisory Committee
- Disclosure and User Acknowledgement
- **User Acceptance Testing**
- Regional Council & Energy and Environment Committee Tool Demonstration

Staff Recommendation

- 1. Proceed with developing the Greenprint as identified in Connect SoCal and its associated Program Environmental Impact Report (PEIR);
- 2. Include features in the tool to convey limitations and foster its proper use, such as a disclosure statement and mandatory user acknowledgement feature;
- 3. Conduct an open advisory meeting for further review and revision of data layers;
- 4. Remove datasets for inclusion in the tool if they are not publicly available (i.e. layers are accessible for download online, or are downloadable via request and/or license to the author or custodian of the data);

Staff Recommendation (continued)

- SCAC
- 5. Complete prospective user testing with at least ten stakeholders representing the diverse array of potential users to ensure that the tool is working and functional as developed with targeted audiences
- 6. Engage in continued public outreach as described at the July 1, 2021 RC meeting; and
- 7. Return to the Regional Council and Energy & Environment Committee once prospective user testing is complete to demonstrate the tool and seek feedback prior to public launch.

Questions from the Regional Council

31

Close Public Hearing



3

Thank you!



www.scag.ca.gov



AGENDA ITEM 7

REPORT

Southern California Association of Governments Remote Participation Only October 7, 2021

To: Energy & Environment Committee (EEC)

EXECUTIVE DIRECTOR'S

APPROVAL

Transportation Committee (TC)

Community, Economic and Human Development Committee (CEHD)

From: Sarah Jepson, Director of Planning

213-236-1955, jepson@scag.ca.gov

Subject: Regional Early Action Program (REAP) 2021 Draft Program Development

Framework

RECOMMENDED ACTION FOR CEHD, EEC and TC:

Information Only – No Action Required.

STRATEGIC PLAN:

This item supports the following Strategic Plan Goal 1: Produce innovative solutions that improve the quality of life for Southern Californians. 2: Advance Southern California's policy interests and planning priorities through regional, statewide, and national engagement and advocacy. 4: Provide innovative information and value-added services to enhance member agencies' planning and operations and promote regional collaboration. 7: Secure funding to support agency priorities to effectively and efficiently deliver work products.

EXECUTIVE SUMMARY:

The Regional Early Action Planning Grant Program for 2021 (REAP 2021) was established as a part of AB 140 for the FY 21-22 budget to support transformative and innovative projects that implement a region's sustainable communities strategy and help achieve goals of more housing and transportation options that reduce reliance on cars. REAP 2021 will provide grants to regional entities, primarily metropolitan planning organizations (MPOs), through a combination of formula and competitive-based programs. The SCAG region's formula share is estimated to be \$246 million.

In preparation for the release of the Notice of Funding Availability in January 2022, SCAG staff has prepared a Draft REAP 2021 Program Development Framework to seek early feedback from the Policy Committees and stakeholders on funding priorities. The Draft Framework includes a set of core objectives that are aligned with the REAP 2021 priorities, the Connect SoCal Implementation Strategy and the EAC Strategic Work Plan. The framework outlines three (3) main programmatic areas to advance these core objectives. The REAP 2021 Program Framework, when finalized with





clearer guidance from the State on program guidelines, will guide the funding application staff brings forward for Regional Council approval in early 2022.

BACKGROUND:

REAP 2021 was established as a part of AB 140 for the FY 21-22 budget. Approximately \$600 million is available statewide to support transformative and innovative projects that implement a region's sustainable communities strategy and help achieve goals of more housing and transportation options that reduce reliance on cars. Approximately \$500 million of these funds are from Federal American Recovery PA funding and the balance is State General Funds. These new funds will be provided as grants to regional entities, primarily metropolitan planning organizations (MPOs) such as SCAG. The SCAG region's formula share is estimated to be \$246 million, of which an initial allocation of 10 percent of funds are available starting January 1, 2022. All funds are to be obligated by June of 2024 and expended by June 2026. The final closeout report is due June 2026.

The California Housing and Community Development Department (HCD) is the lead for the program and will work collaboratively with the Strategic Growth Council (SGC), Governor's Office of Planning and Research (OPR), and State Air Resources Board (CARB), to develop detailed guidelines for implementation. Per the most recent guidance from HCD, current understanding is that a limited set of guidelines and related application will be released in mid to late December 2021. SCAG will be able to apply for 10% of its allocated funding, primarily to fund staffing and early efforts to develop the full program. The full program guidelines are anticipated later in January 2022, and SCAG will develop a comprehensive application in 2022. It is not yet clear how much time SCAG will have to develop the complete application.

Program Development Framework

Given the intent of REAP 2021 to support transformative and innovative projects that implement a region's sustainable communities strategy, staff proposes to use the Connect SoCal Implementation Strategy as the framework and starting point for developing REAP 2021 funding programs for the SCAG region. The Implementation Strategy was developed in response to the supplemental engagement process for Connect SoCal conducted last summer and was adopted by the Regional Council as a companion piece to Connect SoCal. The Implementation Strategy outlines a series of activities for SCAG to pursue in partnership with others to implement Connect SoCal while also advancing pandemic recovery priorities.

In addition to aligning with the Connect SoCal Implementation Strategy, program development will be aligned with the goals established by the Executive Administration Committee's Strategic Work Plan to guide SCAG's *Leadership in Resource Deployment*, including to be the leader in resource deployment and convenor of biggest challenges and best practices, to lead and accelerate housing



production across Southern California, to be leaders in the roll out of technologies to communities and to be good innovators in our region.

Application of the aforementioned goals to REAP 2021 have been further articulated in a set of core objectives and Draft Proposed Program Areas as follows:

Core Objectives

- o Support transformative planning and implementation activities that realize Connect SoCal objectives
- Leverage and augment the Connect SoCal Implementation Strategy to support activities that are can be implemented quickly and in line with community-driven, pandemic recovery priorities
- o Build regional capacity to deliver housing that realizes 6th cycle RHNA goals
- o Represent best practices in vehicle miles traveled reduction
- o Establish that projects are shovel ready and shovel worthy
- o Demonstrate consistency with Equity Early Action Plan
- o Promote infill development in Connect SoCal identified Priority Growth Areas

DRAFT Proposed Program Areas

To meet these core objectives, staff is preliminarily considering three (3) main programmatic areas that we would bring to our stakeholders for discussion once we have clearer guidance from the State on program guidelines (anticipated in January 2022):

- 1. Early Action Initiatives: Staff will look to expand some existing programs in the Connect SoCal Implementation Strategy to support cities in implementing Connect SoCal, including the Sustainable Communities Program (SCP) Call for Projects, which funds GHG/VMT reducing planning activities and demonstration projects in local jurisdictions throughout the SCAG region.
- 2. County Transportation Commission (CTC) Partnership Program: Staff anticipates creating a new partnership program with the region's six County Transportation Commissions, to fund the development of plans, programs, pilot projects, and even some signature GHG/VMT reducing capital projects.
 - Guidelines will be developed in January of 2022 with the intent to align with Key Connection strategies included in Connect SoCal to advance new concepts for reducing VMT.
 - Key Connections focus on advancing expanded mobility ecosystems and management strategies using innovative policy and/or technology to realize regional planning goals, and account for 30% of the GHG reduction needed to meet SCAG's SB 375 requirements.



- Examples include mobility as a service/shared mobility, congestion pricing studies and pilots, transit recovery and integration pilot projects, dedicated lanes and other tactical transit solutions to improve transit travel time and reliability, micro-transit and other mobility-on-demand services providing first/last mile connections, Regional Advanced Mitigation Program (RAMP) or VMT Mitigation Bank.
- Staff has initiated some early outreach with CTC staff to gauge opportunities for partnership and anticipate continued dialogue in developing the regional program.
- **3.** Housing Supportive Infrastructure Program The primary priority of the this new program would be investments in the utilities (sewer, gas, electric, broadband) needed to environmentally clear, entitle and ultimately build the housing needed to meet the region's 6th cycle RHNA goals, and in the Priority Growth areas identified in Connect SoCal.
 - This funding for infrastructure must be flexible to meet cities, counties, and utility providers where they are in the planning and delivery stage.
 - A secondary focus of this infrastructure funding could be on parking, in particular opportunities to develop shared parking and reduce the cost of parking delivery in Priority Growth Areas as well as other housing supportive infrastructure such as open space, community facilities, food markets and childcare facilities.
 - Other components of the housing program may include promoting wealth building through alternate homeownership models, supporting financing mechanisms to deliver housing and supporting housing development on publicly owned land.

The *Draft* REAP 2021 Program Development Framework is intended to serve as a tool to start conversations and gain early feedback from the Policy Committees and stakeholders on funding priorities and potential program areas. Further refinement and finalization of the Framework is dependent upon clearer guidance from the State on program guidelines, which will be forthcoming in January 2022.

Next Steps

Anticipated next steps include:

- Refining Draft REAP 2021 Program Development Framework based on feedback from SCAG's Policy Committees.
- Sharing the draft REAP 2021 Program Development Framework with CALCOG, HCD and its state agency partners as they work to develop the Notice of Funding Availability for the program.
- Continuing conversations with key regional partners including the County Transportation Commissions and the Subregional Councils of Governments to further refine the approach and program areas.





- Developing a methodology for allocating resources to each of the program areas based on NOFA requirements, potential impact/contribution to SCS implementation and project readiness/worthiness.
- Report back to the Policy Committees and seek approval from the EAC and Regional Council
 on a refined REAP 2021 Program Development Framework and initial funding application in
 early 2022.

FISCAL IMPACT:

None identified at this time.

ATTACHMENT(S):

1. PowerPoint Presentation - REAP 2021 Program Development Framework

Regional Early Action Program REAP 2021 Draft Program Development Framework

Planning Division October 7, 2021

www.scag.ca.gov



Regional Early Action Planning Grant 2021 (REAP 2021)

- AB140 FY21–22 state budget
- ~ \$600 million statewide
- ~ \$500 million from Federal American Recovery
- Implement regional Sustainable Communities Strategy (SCS)
- More housing and transportation options / reduce reliance on cars
 SCAG Region
- ~ \$246 million SCAG region's formula share,
- 10 percent of funds available January 1, 2022.
- All funds obligated June of 2024 / expended by June 2026
- Final closeout June 2026.



Executive Administration Committee Strategic Work Plan



Leadership in Resource Deployment

- To be the leader in resource deployment and convenor
- To lead and accelerate housing production across Southern California
- · To be leaders in the roll out of technologies to communities
- To be good innovators in our region

Draft Program Development Framework Core Objectives



Core Objectives

- Support transformative planning that realize Connect SoCal
- Leverage and augment activities that can be implemented quickly and in line with community-driven, pandemic recovery priorities
- Build regional capacity to deliver 6th cycle RHNA goals
- Represent best practices in VMT reduction
- Establish that projects are shovel ready & shovel worthy
- Demonstrate consistency with Equity Early Action Plan
- Promote infill in Connect SoCal Priority Growth Areas

Draft Program Development Framework



Program Areas

- Early Action Initiatives Connect SoCal Implementation Strategy
- County Transportation Commission Partnership Program (NEW)
- Housing Supportive Infrastructure Program (NEW)

DRAFT Program Areas



- 1. Early Action Initiatives
 - Enhance and Expand on Connect SoCal Implementation Strategy
 - Ex: Sustainable Communities Program (SCP) Call for Projects
 - GHG/VMT reducing planning activities and demonstration projects
- 2. CTC Partnership Program
 - Guidelines will be developed in January of 2022
 - Align with Key Connections expanded mobility ecosystems and management strategies using innovative policies and/or technologies
 - Ex: solutions to improve transit travel time and reliability, micro-transit and other mobility-on-demand services, VMT mitigation bank and exchange programs, etc.
 - Outreach with CTCs to gauge opportunities for partnership

DRAFT Program Areas



- 3. Housing Supportive Infrastructure Program
 - Primary focus investments in underlying infrastructure
 - utilities (sewer, gas, electric, broadband)
 - Flexibility to meet cities, counties and utility providers' capacity and augment existing plans and programs
 - Incorporate sustainability and climate adaption strategies
 - Secondary focus parking and other supportive infrastructure such as open space
 - Will require extensive outreach and listening sessions to develop the program

Program Development Framework Next Steps



Anticipated next steps include:

- Share REAP 2021 Program Development Framework with CALCOG, HCD and state agency partners as they develop Notice of Funding Availability (NOFA).
- Initiate conversations with key regional partners including the County Transportation Commissions and the Subregional Councils of Governments to further refine the approach.
- Report back on REAP 2021 Program Development to Policy Committees in January 2022

Thank You.



www.scag.ca.gov



AGENDA ITEM 8

REPORT

Southern California Association of Governments Remote Participation Only

October 7, 2021

To: Community Economic & Human Development Committee (CEHD)

Energy & Environment Committee (EEC)

Transportation Committee (TC)

Regional Council (RC)

From: Anita Au, Senior Regional Planner

(213) 236-1874, au@scag.ca.gov

Subject: Environmental Justice/Communities of Concern Update

Kome Ajise

EXECUTIVE DIRECTOR'S

APPROVAL

RECOMMENDED ACTION FOR CEHD, TC AND RC:

Receive and File.

RECOMMENDED ACTION FOR EEC:

Information Only – No Action Required.

STRATEGIC PLAN:

This item supports the following Strategic Plan Goal 2: Advance Southern California's policy interests and planning priorities through regional, statewide, and national engagement and advocacy.

EXECUTIVE SUMMARY:

In July 2020 SCAG's Regional Council adopted Resolution No. 20-623-2, affirming its commitment to advancing justice, equity, diversity, and inclusion throughout Southern California. The Regional Council subsequently adopted the Racial Equity Early Action Plan (EAP) in May 2021 outlining goals, strategies, and actions to advance its commitments. SCAG's Environmental Justice (EJ) Program, which is guided by the policy direction of the Energy & Environment Committee, plays a central role in advancing two of the primary goals of the EAP which are to: 1) center racial equity in regional policy and planning and bring equity into SCAG's regional planning functions, and 2) encourage racial equity in local planning practices by promoting racial equity in efforts involving local elected officials and planning professionals.

This staff report and presentation are intended to lay the foundation for future policy discussions on advancing the EAP goals through enhancement of SCAG's EJ policies, analysis and programs as part of the development of the 2024 Connect SoCal—SCAG's Regional Transportation Plan and Sustainable Communities Strategy, its Environmental Justice Technical Report, and other related efforts.



BACKGROUND:

The concept of environmental justice (EJ) is about public outreach, engagement, early and meaningful participation of EJ communities in decision making process, and equal and fair access to a healthy environment with the goal of protecting minority and low-income communities from incurring disproportionately adverse environmental impacts. The consideration of EJ in the transportation process stems from Title VI of the Civil Rights Act of 1964, and further enhanced by Executive Order 128982 which establishes the need for transportation agencies to disclose to the general public the benefits and burdens of proposed projects on minority and low-income populations. Executive Order 12898 (1994) amplified Title VI by providing protections based on income in addition to race and ordered all federal agencies to consider environmental justice during the planning and decision-making process for all federally funded projects. Minority and lowincome populations have historically and continue to face disadvantage and underinvestment due to their background and socioeconomic status. According to SCAG's Racial Equity: Baseline Conditions Report, published in March 2021, people of color currently comprise about 70 percent of the region's population and are expected to make up an even larger share by 2045, when people of color will comprise nearly 80 percent of the population. However, the highest rates of poverty are experienced by Black (22 percent), Native American (19 percent) and Hispanic (Latino) (19 percent) communities. In addition, there is a disproportionate burden of poverty on people of color relative to their white counterparts with 41 percent of people of color living in poverty across the region and the percentage of residents that fall under the two hundred percent (200%) federal poverty level³ is significantly higher in every county for people of color than for white populations.

As a MPO that receives federal funding, SCAG is required to conduct early and meaningful outreach with EJ communities and an EJ analysis for its regional transportation plans. In addition to federal requirements, SCAG must also comply with California Government Code Section 11135⁴ which

¹ Title VI states that "No person in the United States shall, on the ground of race, color or national origin, be excluded from participation in, be denied the benefits of, or be subjected to discrimination under any program or activity receiving Federal financial assistance."

² Federal Actions To Address Environmental Justice in Minority Populations and Low-Income Populations, February 11, 1994. https://www.archives.gov/files/federal-register/executive-orders/pdf/12898.pdf

³ The Federal Poverty Level (FPL) is a measurement of the minimum amount of annual income that is needed for individuals and families to pay for essentials, such as room and board, clothes, and transportation. The FPL takes into account the number of people in a household, their income, and the state in which they live. The percentage of the population living below the indicated federal poverty threshold based on their family income, size, and composition. The federal poverty threshold in 2017 for a family of four with two children was about \$25,000 per year (thus, 200% of the federal poverty threshold was about \$50,000). In California, 200% of the federal poverty line was \$52,400 for a family of four. (PolicyLink, USC Equity Research Institute n.d.) (Covered California, Medi-Cal 2021)

⁴ California Government Code Section 11135 states "no person in the State of California shall, on the basis of race, national origin, ethnic group identification, religion, age, sex, sexual orientation, color, or disability, be unlawfully denied full and equal access to the benefits of, or be unlawfully subjected to discrimination under, any program or





mandates fair treatment of all individuals for all state-funded programs and activities. To comply with the federal and state regulations, SCAG has conducted extensive outreach and robust EJ analyses on various populations using a plethora of performance indicators to ensure that if disproportionately adverse environmental impacts on vulnerable, or EJ populations are identified, SCAG proposes mitigation measures or considers alternative approaches.

Defining Vulnerable, or EJ Populations

The most recently adopted regional transportation plan's (2020 Connect SoCal or the Plan) Environmental Justice Technical Report analyzed potential impacts of the Plan on vulnerable populations and examined historical trends related to EJ throughout the region. Per federal and state requirements, the technical analysis focused on minority populations and low-income households. Executive Order 12898, U.S. Department of Transportation, and Federal Highway Administration Orders on EJ define "minority" as persons belonging to any of the following groups, as well as "other" categories that are based on the self-identification of individuals in the Census: African American, Hispanic, Asian/Pacific Islander, and Native American and Alaskan Native.

The poverty classification is a federally established income guideline used to define persons who are economically disadvantaged as outlined by the U.S. Department of Health & Human Services guidelines. The poverty level applicable to the SCAG region is chosen based on regional average household size for a given census year. In 2016, a family of three earning less than \$19,105 was classified as living in poverty (U.S. Census Bureau; Historical Poverty Thresholds; Retrieved from U.S. Census Bureau website). In addition to minority and low-income populations, SCAG also included some analysis on other vulnerable populations like young children (ages 4 and under), seniors (ages 65 and above), disabled/mobility limited individuals, non-English speakers, individuals without a high school diploma, foreign born population and households without a vehicle.

Defining Vulnerable, or EJ Communities

To determine if there are disproportionate high and adverse impacts on vulnerable, or EJ communities, SCAG focused on three specific areas:

- (1) Environmental Justice Areas (EJAs) which are Transportation Analysis Zones (TAZs) (similar to census track block groups) that have a higher concentration of minority population or low-income households than is seen in the region as a whole (the inclusion of this geography fulfills SCAG's Title VI requirements and other state and federal EJ guidelines; map provided in Attachment 1);
- (2) Senate Bill 535 Disadvantaged Communities (DACs) which are Census tracts that have been identified by the California Environmental Protection Agency (Cal/EPA) as DACs based on the requirements set forth in SB 535, which seek to identify areas disproportionately

activity that is conducted, operated, or administered by the state or by any state agency that is funded directly by the state, or receives any financial assistance from the state."



- burdened by and vulnerable to multiple sources of pollution (map provided in Attachment 2); and
- (3) Communities of Concern (COC) which are Census Designated Places (CDP) and the City of Los Angeles Community Planning Areas (CPA) that fall in the upper one-third of all communities in the SCAG region for having the highest concentration of minority population and low-income households (map provided in Attachment 3).

It is worth noting that while across the SCAG region as a whole, approximately 15% of households report incomes below the poverty rate, in Communities of Concern more than 24% of households live in poverty. People of color are far more likely to live in Communities of Concern, where on average 92% of the population are minorities. Additionally, these communities experience higher rates of exposure to a wide range of environmental hazards than the region as a whole, including PM 2.5 concentrations in air, elevated levels of drinking water contaminants, higher traffic density, elevated diesel particulate matter emissions, increase groundwater threats, prevalence of toxic cleanup sites, impaired water bodies, locations of hazardous waste facilities and generators, and ozone concentrations.

Evaluating Connect SoCal Impacts

Building on the success of previous Plan EJ analyses, SCAG identified 18 performance indicators in the 2020 Connect SoCal to conduct analyses of existing and future social and environmental equity in the region. These 18 performance indicators have evolved and been refined over the past few Plan cycles based on input received during extensive public and stakeholder outreach. The 18 performance indicators are also further categorized into four EJ-focused questions to make the indicators more relatable. The table below provides summaries of each performance indicator in its applicable EJ-focused question.

Connect SoCal Environmental Justice Performance Indicators		
How will this impact quality of life?		
Jobs-Housing Imbalance	Comparison of median earnings for intra-county and intercounty commuters for each county; analysis of relative housing affordability and jobs throughout the region	
Neighborhood Change and Displacement	Examination of historical and projected demographic and housing trends for areas surrounding rail transit stations	
Accessibility to Employment and Services	Share of employment and shopping destinations reachable within 30 minutes by automobile or 45 minutes by transit during evening peak period	
Accessibility to Parks and Educational Facilities	Share of park acreage reachable within 30 minutes by automobile or 45 minutes by transit during evening peak period	



How will this impact health and safety?		
Active Transportation Hazards	Analysis of population by demographic group for areas that experience highest rates of bicycle and pedestrian collisions	
Climate Vulnerability	Population analysis by demographic group for areas potentially impacted by substandard housing, sea level rise, wildfire risk, or extreme heat effects related to climate change	
Public Health Analysis	Summary of historical emissions and health data for areas with high concentrations of minority and low-income population	
Aviation Noise Impacts	Descriptive analysis of aviation noise in terms of trends in passenger demand and aircraft operations	
Roadway Noise Impacts	Comparison of Plan and Baseline scenarios, identification of areas that are low performing due to Connect SoCal investments; breakdown of population for impacted areas by ethnicity and income	
Emissions Impacts Analysis (PM _{2.5} and CO)	Comparison of Plan and Baseline scenarios; identification of areas that are lower performing as a result of the Plan, including a breakdown of demographics for those areas	
Emissions Impacts Along Freeways	Comparison of Plan and Baseline scenarios and demographic analysis of communities in close proximity to freeways and highly traveled corridors	
How will this impact the commute?		
Travel Time & Travel Distance Savings	Assessment of comparative benefits received as a result of Connect SoCal investments by demographic group in terms of travel time and travel distance savings	
Rail-Related Impacts	Breakdown of population by demographic group for areas in close proximity to rail corridors and planned grade separations	
How will this impact transportation costs?		
Share of Transportation System Usage	Comparison of transportation system usage by mode for low income and minority households relative to each group's regional population share	
Connect SoCal Revenue Sources in Terms of Tax Burdens	Proportion of Connect SoCal revenue sources (taxable sales, income, and gasoline taxes) generated from low income and minority populations	
Connect SoCal Investments vs.	Analysis of Connect SoCal investments by mode (bus, HOV	





Benefits	lanes, commuter/high speed rail, highways/arterials, and
	light/heavy rail transit)
Geographic Distribution of Transportation Investments	Evaluation of Connect SoCal transit, roadway, and active transportation infrastructure investments in various communities throughout the region
Impacts from Funding Through Mileage-Based User Fees	Examination of potential impacts from implementation of a mileage-based user fee on low-income households in the region

Moving Forward

In light of recent Regional Council commitments, specifically, Resolution 21-628-1 affirming the climate change crisis, and the adoption of the Racial Equity Early Action Plan, staff are evaluating ways to strengthen future EJ outreach and analysis to advance the EAP's goals to: 1) center racial equity in regional policy and planning and bring equity into SCAG's regional planning functions, and 2) encourage racial equity in local planning practices by promoting racial equity in efforts involving local elected officials and planning professionals. Several of the "early actions" identified in the EAP rely heavily on SCAG's EJ analysis and programs, including an amendment made to SCAG's Bylaws in May 2021 to expand Policy Committee membership to include additional representatives from EJ defined Communities of Concern to create a more inclusive governance structure. In addition, the EAP called for creating an Equity Working Group, which staff initiated in June expanding upon SCAG's EJ Working Group to function as a resource for SCAG stakeholders as they work to center racial equity in policy and planning as well as provide feedback on regional analysis and policies. Also, per direction in the EAP, SCAG is working to provide resources to local jurisdictions and community groups through the Sustainable Communities Program to promote civic engagement, equity and environmental justice so that funded projects and programs will benefit vulnerable communities.

SCAG's Environmental Justice (EJ) Program, including expanded efforts to address EAP goals, will continue to be guided by the policy direction of the Energy & Environment Committee. Working with the Chair and Co-Chair, SCAG staff anticipates organizing presentations from outside experts and practitioners over the next several meetings to more deeply explore disproportionate adverse environmental impacts on vulnerable, or EJ populations, and discuss policy solutions that advance equity and environmental justice. Staff will also continue to provide periodical updates on the development of EJ and equity efforts and seek direction on funding guidelines and strengthened approaches for analyzing and addressing inequities across populations and places in the region through development of the principles and policies guiding the development of 2024 Connect SoCal, its Environmental Justice Technical Report, and other related efforts.

FISCAL IMPACT:

Work associated with this item is included in the current Fiscal Year 2021/22 Overall Work Program

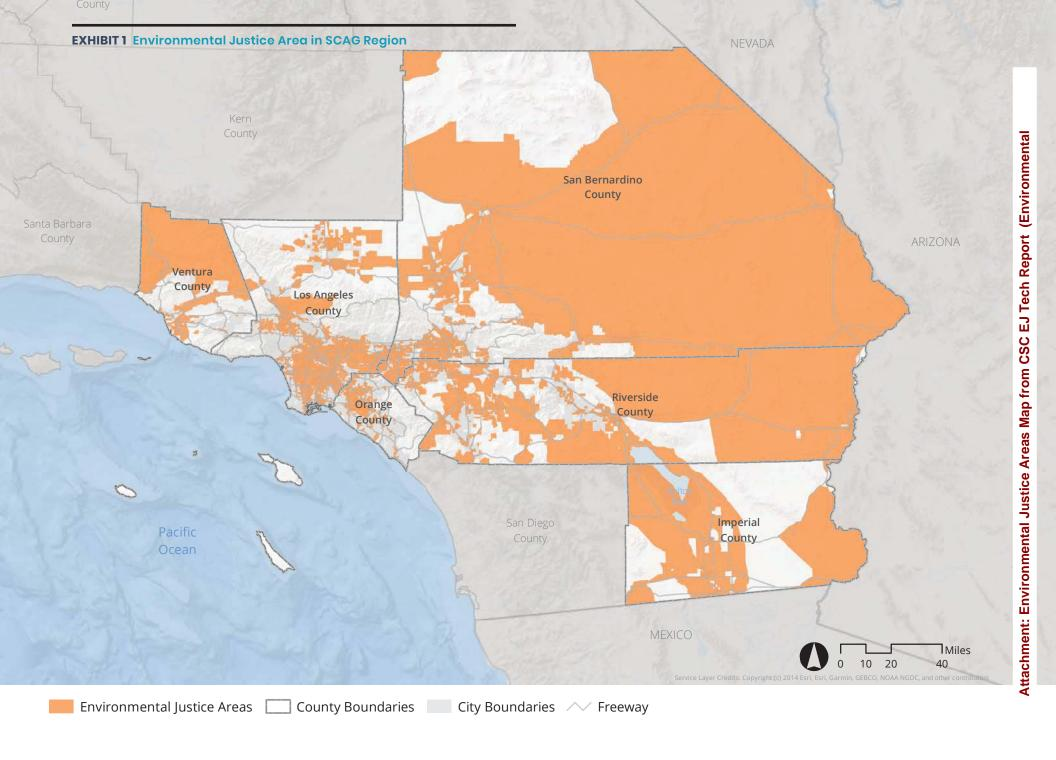


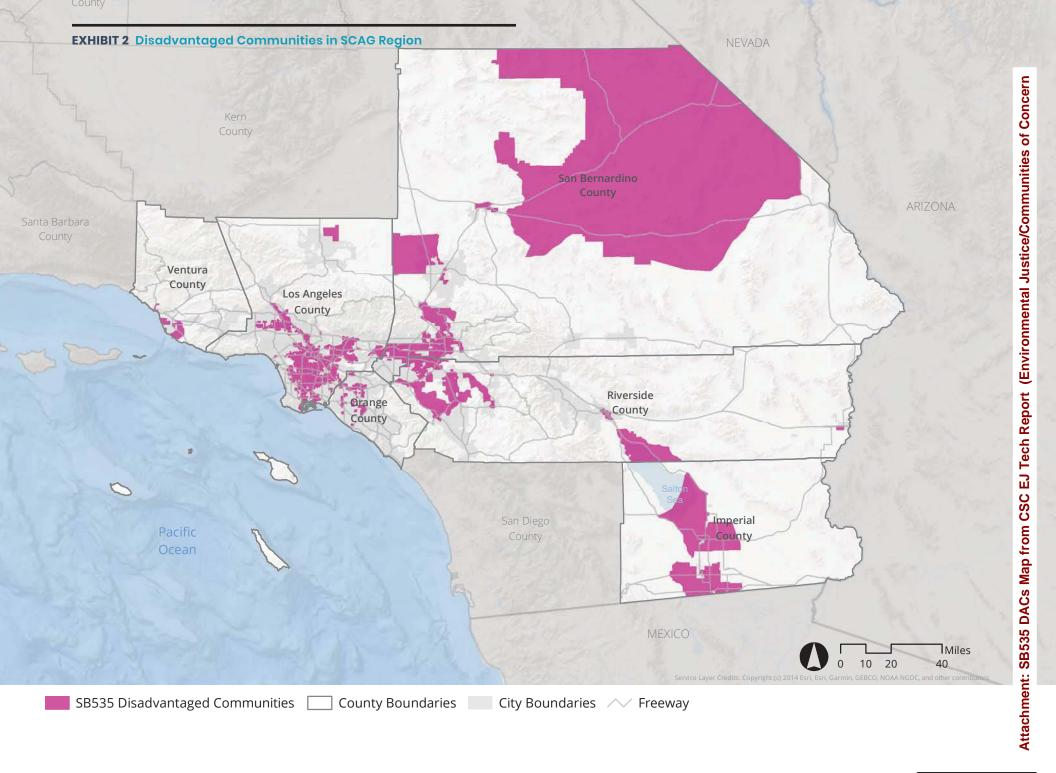


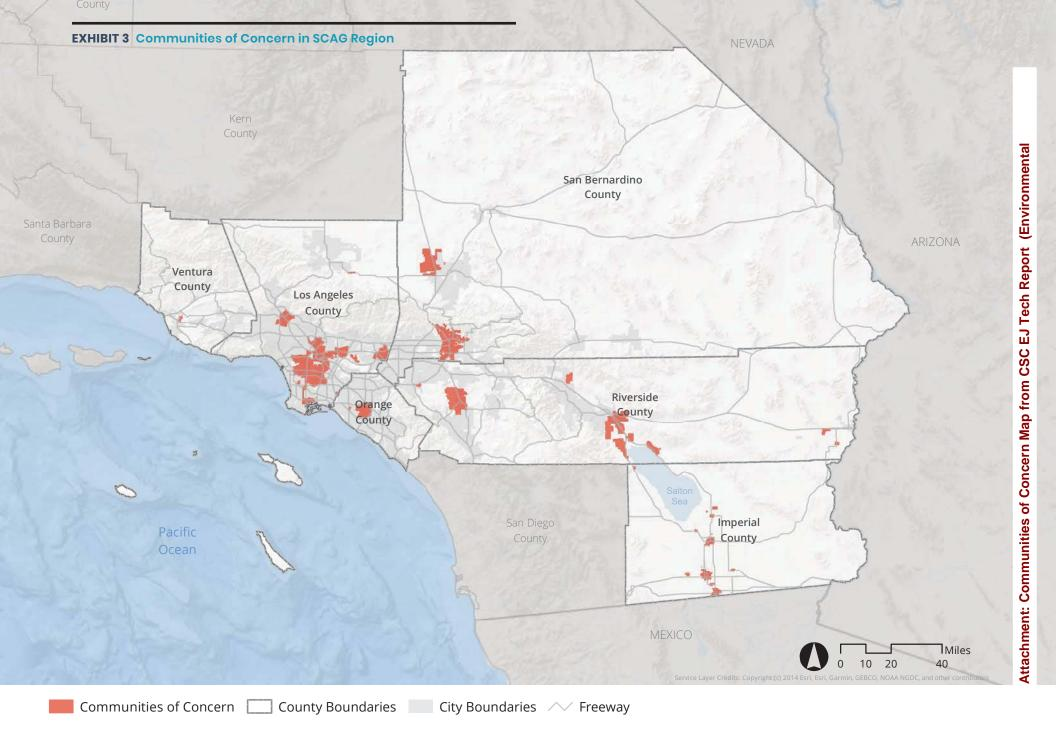
(22-020.0161.06: Environmental Justice Outreach and Policy Coordination).

ATTACHMENT(S):

- 1. Environmental Justice Areas Map from CSC EJ Tech Report
- 2. SB535 DACs Map from CSC EJ Tech Report
- 3. Communities of Concern Map from CSC EJ Tech Report
- 4. PowerPoint Presentation EJCOC Update







Environmental Justice/Communities of Concern Update

Anita Au, Senior Regional Planner Energy and Environment Committee October 7, 2021

www.scag.ca.gov



Environmental Justice

Environmental justice is about public outreach, engagement, early and meaningful participation of EJ communities in the decision-making process, and equal and fair access to a healthy environment with the goal of protecting minority and low-income communities from incurring disproportionately adverse environmental impacts.

Federal Requirements



Title VI of the Civil Rights Act of 1964

 "No person in the United States shall, on the ground of race, color or national origin, be excluded from participation in, be denied the benefits of, or be subjected to discrimination under any program or activity receiving Federal financial assistance."

Executive Order 12898 (1994)

 Amplifies Title VI by providing protections based on income in addition to race and orders all federal agencies to consider environmental justice during the planning and decision-making process for all federally funded projects

State Requirements



California Government Code Section 11135

"No person in the State of California shall, on the basis of race, national origin, ethnic group identification, religion, age, sex, sexual orientation, color, or disability, be unlawfully denied full and equal access to the benefits of, or be unlawfully subjected to discrimination under, any program or activity that is conducted, operated, or administered by the state or by any state agency that is funded directly by the state, or receives any financial assistance from the state."

Defining Vulnerable/EJ Populations



- African American
- Hispanic
- Asian/Pacific
 Islander
- Native American and Alaskan Native
- Other

Low-Income Households

- Poverty level based on regional average size for a given census year
- Family of three earning less than \$19,105 in 2016

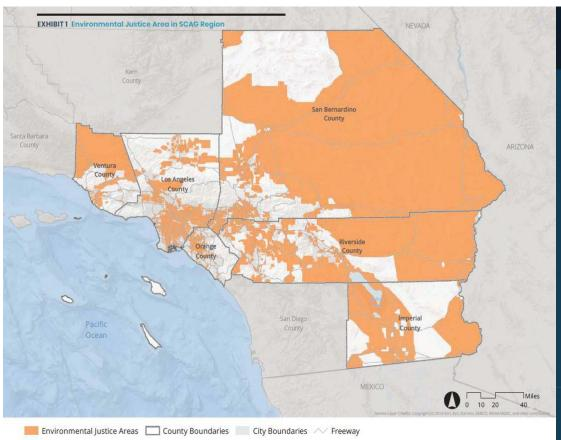
Other Populations

- Young Children (ages 4 and under)
- Seniors (ages 65+)
- Disabled/Mobility Limited
- Non-English Speakers
- w/o High School Diploma
- Foreign Born
- Households w/o a Vehicle

Defining Vulnerable/EJ Communities

Environmental Justice Areas

Transportation Analysis Zones (TAZs) (similar to census track block groups) that have a higher concentration of minority population or low-income households than is seen in the region as a whole

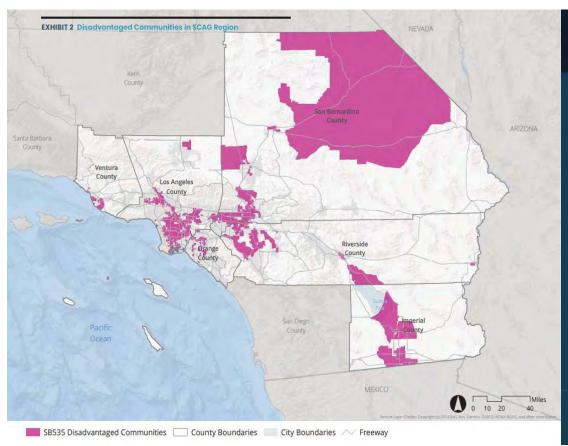




Defining Vulnerable/EJ Communities

SB 535 Disadvantaged Communities

Census tracts that have been identified by the California Environmental Protection Agency (Cal/EPA) as DAC based on the requirements set forth in SB 535, which seek to identify areas disproportionately burdened by and vulnerable to multiple sources of pollution



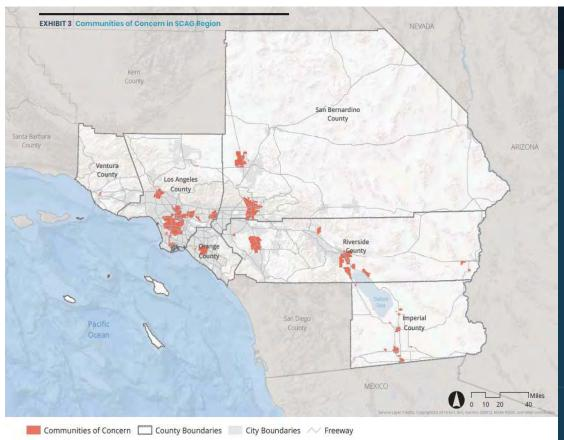


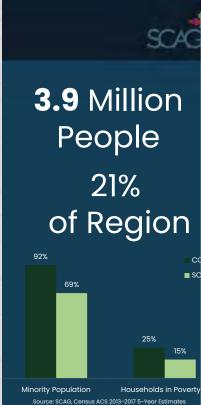
Defining Vulnerable/EJ Communities

Communities of Concern

Census Designated Places (CDP) and the City of Los Angeles Community Planning Areas (CPA) that fall in the upper one-third of all communities in the SCAG region for having the highest concentration of minority population <u>and</u> low-income households

٠





*In 2016, per Census, a family of three earning less thar \$19,105 was classified as living in poverty.

Evaluating Impacts

Connect SoCal Environmental Justice Performance Indicators

How will this impact quality of life?



Jobs-Housing Imbalance



Neighborhood Change & Displacement



Accessibility to Employment & Services



Accessibility to Parks and Educational Facilities

1

Evaluating Impacts

Connect SoCal Environmental Justice Performance Indicators

How will this impact health and safety?



Active Transportation Hazards



Climate Vulnerability



Public Health Analysis



Aviation Noise Impacts



Roadway Noise Impacts



Emissions Impacts Analysis



Emissions Impacts Along Freeways

Evaluating Impacts

Connect SoCal Environmental Justice Performance Indicators

How will this impact the commute?



Travel Time & Travel Distance Savings



Rail-Related Impacts

Evaluating Impacts



Connect SoCal Environmental Justice Performance Indicators

How will this impact transportation costs?



Share of Transportation System Usage



Revenue Sources in Tax Burden



Investments vs.
Benefits



Geographic
Distribution of Trans.
Investments



Impacts from Funding Through Mileage-Based User Fees

Advancing Equity at SCAG



SCAG's commitment to advancing equity

- Adopting Resolution 21-628-1 affirming the climate change crisis
- · Adopting the Racial Equity Early Action Plan

Resulting in:

- Expanding Policy Committee membership to include Communities of Concern Representatives
- Convening an Equity Working Group
- Centering civic engagement, equity and environmental justice in Sustainable Communities Program Call 4

1

Moving Forward



Staff is committed to enhancing SCAG's EJ and equity efforts

Lay a foundation for future discussions

Strengthen approach for analyzing inequities

Showcase "Equity-in-Action" within the region Engage EEC in policy development of 2024 Connect SoCal

Thank you!

Anita Au, Senior Regional Planner
au@scag.ca.gov
(213) 236-1874
www.scag.ca.gov





AGENDA ITEM 9

REPORT

Southern California Association of Governments Remote Participation Only October 7, 2021

To: Energy and Environment Committee (EEC)

EXECUTIVE DIRECTOR'S

APPROVAL

From: Jaimee Lederman, Senior Regional Planner

(213) 236-1948, lederman@scag.ca.gov

Subject: Mobility Innovations & Pricing: An Initiative to Elevate Equity in Planning

RECOMMENDED ACTION:

Information Only – No Action Required.

STRATEGIC PLAN:

This item supports the following Strategic Plan Goal 1: Produce innovative solutions that improve the quality of life for Southern Californians. 2: Advance Southern California's policy interests and planning priorities through regional, statewide, and national engagement and advocacy.

EXECUTIVE SUMMARY:

The Mobility Innovations and Pricing (MIP) initiative focuses on the potential equity implications of road pricing and other innovative transportation policies in the six-county Southern California Association of Governments (SCAG) region. The MIP initiative combines stakeholder engagement, technical analyses, and communications strategies to elevate equity considerations as a key touchstone in planning for road pricing.

The MIP initiative aims to surface the priorities of historically marginalized populations that disproportionately bear the negative economic, environmental, personal safety, and public health impacts of our transportation system. SCAG led this effort to support local agency decisions through dialogue with community stakeholder organizations and technical experts. The project is intended to increase understanding of critical equity issues that may arise with congestion pricing and low emission zones—most critically leading with the concerns of underrepresented communities. Staff will present an overview of the project, highlighting key findings and lessons learned. The MIP project is part of the Go Zones strategy featured in Connect SoCal and is a part of the upcoming Key Connections Workplan focused on Go Zones, Smart Cities and Shared Mobility. The MIP project is an initial step towards understanding the equity implications of these strategies and increasing community participation in the policymaking process on these issues.



BACKGROUND:

Southern California is known for its urban sprawl and polycentric land use patterns. Job centers are scattered throughout the region and travelers overwhelmingly rely on automobiles. The region's residents use an automobile for 94% of trips for commuting to and from work, driving alone for 71% of commute trips and carpooling for 23% of commute trips.¹ Because people living in the SCAG region conduct so much of their travel in autos, congestion causes a typical Los Angeles-area driver to lose over 100 hours of time each year sitting in traffic.² With the SCAG region forecasted to add 3.7 million people from 2016 to 2045,³ further exacerbating congestion, some government agencies in the region are considering road pricing to reduce congestion, travel times, and pollution.

The MIP projects builds on previous SCAG studies, including on innovative pricing policies. In response to severe regional traffic congestion, SCAG launched the "100 Hours" campaign in 2017, the intent of starting a conversation about addressing Los Angeles' traffic congestion by using innovative solutions. SCAG intends for the MIP project to support communities and implementing agencies as they explore pricing and related strategies in Southern California. For example, the Los Angeles County Metropolitan Transportation Authority (Metro) is exploring a potential congestion pricing pilot program through their Traffic Reduction Study. Meanwhile, the City of Los Angeles has pledged to design at least one zero-emission area (ZEA) by 2030 following Mayor Eric Garcetti's signing of the C40 Fossil-Fuel-Free Streets Declaration. While the intent is to support these local efforts, the Mobility Innovations and Pricing initiative is regional in scope and stands apart from the activities being led by Metro and the City of Los Angeles.

As part of SCAG's Connect SoCal (2020 – 2045 Regional Transportation Plan/Sustainable Communities Strategy), road user pricing is a key financial and environmental strategy. Additionally, the MIP project is part of the Go Zones strategy featured in the Plan and as part of the upcoming Key Connections Workplan focused on Go Zones, Smart Cities and Shared Mobility. The MIP project is an initial step towards understanding the equity implications of these strategies and increasing community participation in the policymaking process on these issues.

In order to elevate the concerns of underrepresented communities in the planning process, SCAG and the consultant team developed an equity-focused outreach process to accomplish the following goals:

¹ Southern California Association of Governments. *Connect SoCal Chapter 2: SoCal Today.* p. 24 https://scag.ca.gov/sites/main/files/file-attachments/0903fconnectsocal-02-plan.pdf?1604533553>

² INRIX. March 2020. Global Traffic Scorecard. p. 10.

³ Southern California Association of Governments. *Draft Demographics and Growth Forecast.* p. 1.

https://www.connectsocal.org/Documents/Draft/dConnectSoCal Demographics-And-Growth-Forecast.pdf>

⁴ Sotero, Dave. "Metro to hold four public meetings to provide details on Traffic Reduction Study," Los Angeles Metropolitan Transportation Authority, accessed November 13, 2020, https://thesource.metro.net/2020/09/28/metro-holds-four-virtual-public-meetings-to-provide-details-on-traffic-reduction-study/.

⁵ "Mayor Garcetti joins mayors around the world to set bold new sustainability targets," City of Los Angeles, accessed October 23, 2017, https://www.lamayor.org/mayor-garcetti-joins-mayors-around-world-set-bold-new-sustainability-targets.



- **Listen** to community-based organizations and stakeholders that work with historically (and currently) underserved populations. The project convened an interdisciplinary group of experts, advocates, and community representatives to share their travel experiences, express concerns, and identify potential solutions that are responsive to their communities' needs. These community representatives constituted the project's Community Advisory Committee.
- Learn: SCAG, in coordination with the consultant team and external stakeholders, facilitated a process of shared learning with defined learning outcomes for both public agency stakeholders and community-based organizations. For the agencies' benefit, community representatives lent their expertise to inform participation strategies and provide nuanced feedback as it relates to issues of equity and inclusion. For committee members' benefit, SCAG and the consultant team shared information related to the region's growing menu of transportation options and provided general insights on common road pricing mechanisms.

In addition to identifying transportation burdens and priority investments through a community-led engagement process, the Mobility Innovations and Pricing initiative sought to analyze the travel needs of underrepresented communities. Based on community feedback, SCAG developed a methodology to quantify transportation-related inequities and identify communities most impacted across the SCAG region, which are referred to as Transportation Equity Zones (TEZs). SCAG examined the travel patterns and mode choice of people living in TEZs within the SCAG region. Understanding these travel patterns will help planning and implementing agencies place equity at the forefront of any future potential mobility innovations, such as road pricing.

SCAG staff will provide a presentation on Mobility Innovations and Pricing Findings and Outcomes to the Energy & Environment Committee.

FISCAL IMPACT:

Work associated with this item is included in the FY 2020-21 Overall Work Program (OWP) budget under project number 20-145.4817.01, Mobility Innovations & Pricing.

ATTACHMENT(S):

1. PowerPoint Presentation - Mobility Innovations and Pricing Overview EEC

Mobility Innovations and Pricing

An Initiative to Elevate Equity in Planning

Jaimee Lederman **Energy & Environment Committee** October 7, 2021

www.scag.ca.gov



Introduction and Context

- Mobility Innovations and Pricing (MIP) is an initial step towards understanding the equity implications of pricing strategies and other innovative transportation policies.
- Road user pricing is a key congestion reduction, financial, and environmental strategy in Connect SoCal.
- Road pricing can provide benefits to vulnerable communities. However, without a clear focus on equity, road pricing can exacerbate existing transportation inequities.
- The MIP project leads with the concerns of underrepresented communities, aiming to increase community participation in the policymaking process on these issues.

Mobility Innovations Concepts

- Road pricing any system in which drivers pay directly to use roads
- Congestion pricing a system in which drivers pay a variable rate based on demand
- Zero-emission area a designated urban area which uses a suite of designs and policies to improve air quality





 Mitigation – Policies and program design features to address impacts on vulnerable population









CBO-LED ENGAGEMENT:

SURFACING KEY EQUITY CONCERNS

CBO-Driven Engagement and Outreach

- The core of the project was to engage Community Based Organizations (CBOs) to form a Community Advisory Committee.
- Popular education peer learning model facilitates shared learning, emphasizes participants' lived experiences, and values participation to convey information.
- Partner CBOs have the greatest ability to engage their communities
- Outreach model was based on SCAG's Public Engagement Guide developed during outreach for Connect SoCal
- CBOs compensated for their time and expertise.

Community Advisory Committee Members



- Alliance for Community
 Transit Los Angeles (ACT-LA)
- API Forward Movement
- Kennedy Commission
- Koreatown Immigrant
 Workers Alliance
- Los Angeles Black Worker
 Center
- Long Beach Gray Panthers
- Pacoima Beautiful

- People for Mobility Justice
- Safe Routes Partnership
- Santa Ana Active Streets
- Southern California
 Resource Services for
 Independent Living
- Strategic Actions for a Just Economy
- Southeast Los Angeles
 Collaborative

Identifying Equity Concerns

listen



learn



Three workshops to facilitate dialogue and elevate concerns related to mobility innovations and transportation equity more broadly

Workshop #1: introducing concepts and exploring committee priorities



Committee member presentation (Río Oxas, formerly of PMJ)



Breakout Session on Equity Concerns





Pricing game/demonstration



Indicator ranking exercise

Workshop #3: pivoting toward action in uncertain times



Breakout session on pricing program priorities

Virtual check-in discussion




Community-Led Events

Partnered with CBOs in hosting public-facing virtual events focused on transportation equity and inclusive pandemic recovery.

CBOs took the lead in developing topics and recruiting panelists that would resonate with their communities.

CBO-led events **enable deeper and more meaningful engagement** due to strong relationships and local expertise.





Technical Analysis:

Understanding the travel of underrepresented communities

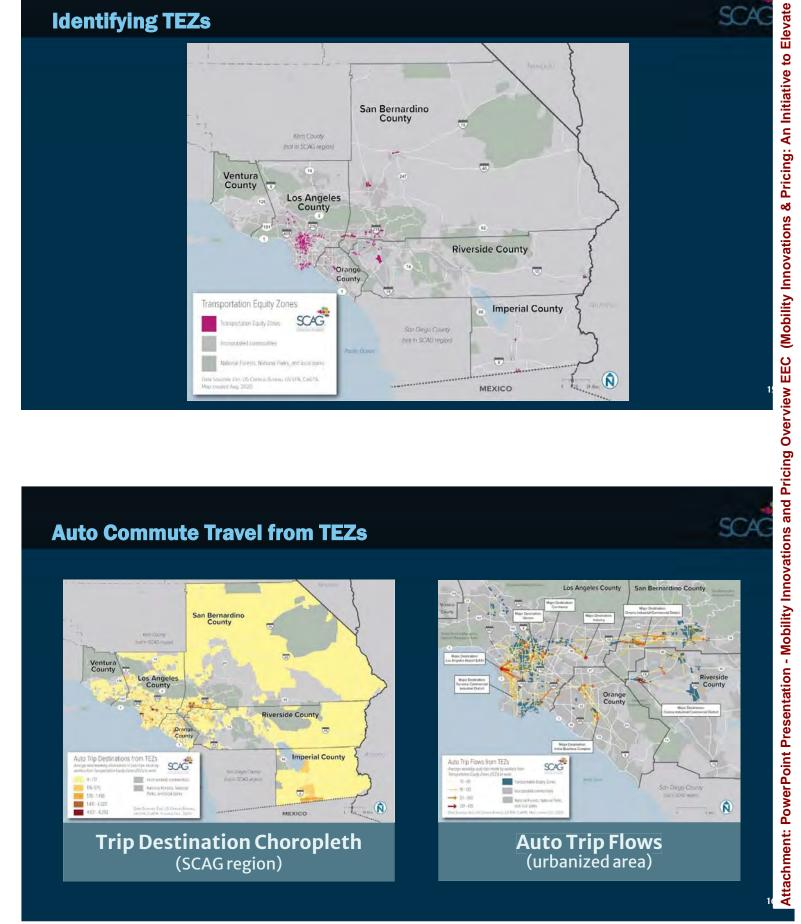
Defining Transportation Equity Zones

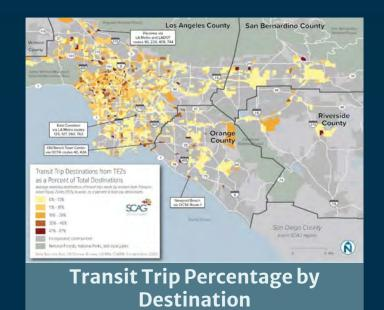
Transportation Equity Zones (TEZs) were used to supplement existing SCAG equity geographies, such as **Environmental Justice Areas** and Communities of Concern, through focus on access to opportunity and transportation-related pollution



Packet Pg. 443







(urbanized area)



Looking Forward

Conclusions

- Communities have diverse travel needs, but face consistent barriers to access.
 Understanding these needs and challenges is a crucial first step in implementing equity-driven mobility innovations.
- CBOs are invaluable partners in increasing participation in policymaking.
 Providing foundational information on transportation funding and policies could lower barriers to engagement.
- Agencies should focus on both process and outcome equity during the planning process for future pricing.
- Engagement processes should be adaptable and flexible, as emergencies will inevitably shift community priorities.

Community Engagement Resources

SCAC

- FAQ on Mobility Innovations Concepts
- Outreach Organization and Workshop Materials
- Congestion Pricing Case Studies
- Transit Funding Primer
- Communications / Messaging Guide

Next Steps

- Final Report release
- UC Davis travel behavior survey partnership
- Key Connections Workplan and Connect SoCal implementation
- Continue to support regional partners

Thank You

Jaimee Lederman, PhD Lederman@scag.ca.gov (213) 236-1948 www.scag.ca.gov



Attachment: PowerPoint Presentation - Mobility Innovations and Pricing Overview EEC (Mobility Innovations & Pricing: An Initiative to Elevate