

SOUTHERN CALIFORNIA ASSOCIATION OF GOVERNMENTS 900 Wilshire Blvd., Ste. 1700 Los Angeles, CA 90017 T: (213) 236-1800 www.scag.ca.gov

#### **REGIONAL COUNCIL OFFICERS**

President Bill Jahn, Big Bear Lake

First Vice President Randon Lane, Murrieta

Second Vice President Rex Richardson, Long Beach

Immediate Past President Alan D. Wapner, San Bernardino County Transportation Authority

#### **COMMITTEE CHAIRS**

Executive/Administration Bill Jahn, Big Bear Lake

Community, Economic & Human Development Peggy Huang, Transportation Corridor Agencies

Energy & Environment Linda Parks, Ventura County

Transportation Cheryl Viegas-Walker, El Centro

#### REGULAR MEETING

# ENERGY AND ENVIRONMENT COMMITTEE

Thursday, August 1, 2019 11:00 AM - 12:00 PM

SCAG MAIN OFFICE 900 Wilshire Blvd., Ste. 1700 Policy A Meeting Room Los Angeles, CA 90017 (213) 236-1800

If members of the public wish to review the attachments or have any questions on any of the agenda items, please contact Tess Rey-Chaput at (213) 236-1908 or via email at REY@scag.ca.gov. Agendas & Minutes for the EEC - Energy and Environment Committee are also available at: www.scag.ca.gov/committees

SCAG, in accordance with the Americans with Disabilities Act (ADA), will accommodate persons who require a modification of accommodation in order to participate in this meeting. SCAG is also committed to helping people with limited proficiency in the English language access the agency's essential public information and services. You can request such assistance by calling (213) 236-1908. We request at least 72 hours (three days) notice to provide reasonable accommodations and will make every effort to arrange for assistance as soon as possible.



# EEC - Energy and Environment Committee Members - August 2019

# 1. Sup. Linda Parks EEC Chair, Ventura County

# 2. Hon. David Pollock EEC Vice Chair, Moorpark, RC District 46

# 3. Hon. Ana Beltran Westmorland, ICTC

#### 4. Hon. Margaret Clark Rosemead, RC District 32

#### 5. Hon. Robert Copeland Signal Hill, GCCOG

# **6. Hon. Maria Davila** South Gate, GCCOG

#### Hon. Ned Davis Westlake Village, LVMCOG

# **8. Hon. Paula Devine** Glendale, AVCJPA

# **9. Hon. Jordan Ehrenkranz** Canyon Lake, WRCOG

# **10. Hon. Mike Gardner** Riverside, WRCOG

# **11. Hon. Sandra Genis** Costa Mesa, OCCOG

# **12. Hon. Shari Horne**Laguna Woods, OCCOG

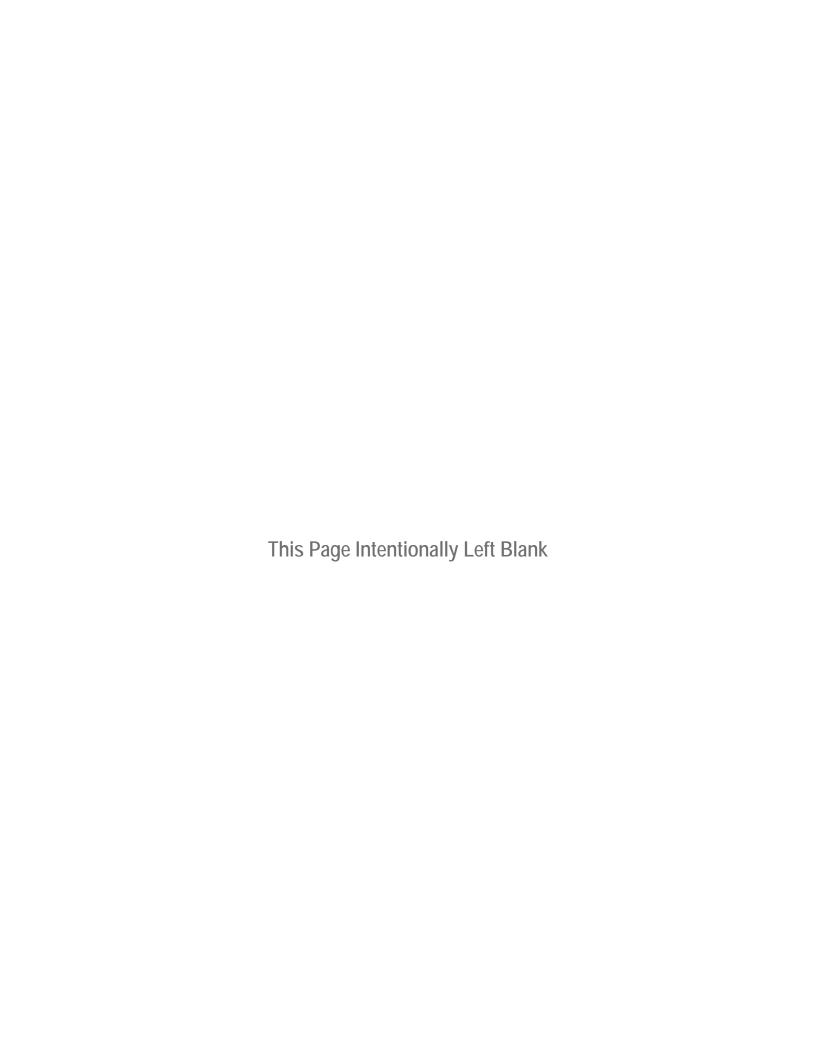
# **13. Hon. Diana Mahmud**South Pasadena, SGVCOG

#### 14. Hon. Judy Mitchell Rolling Hills Estates, RC District 40

# **15. Hon. Toni Momberger** Redlands, SBCTA



- **16. Hon. Cynthia Moran** Chino Hills, SBCTA
- **17. Hon. Greg Morena**Santa Monica, WSCCOG
- **18. Hon. Judy Nelson** Glendora, SGVCOG
- **19. Hon. Oscar Ortiz** Indio, CVAG
- **20. Hon. Jim Osborne** Lawndale, SBCCOG
- **21. Sup. Luis Plancarte** Imperial County
- **22. Hon. Carmen Ramirez** Oxnard, RC District 45
- **23. Hon. Greg Raths**Mission Viejo, OCCOG
- **24. Hon. Deborah Robertson** Rialto, RC District 8
- **25. Hon. Meghan Sahli-Wells** Culver City, RC District 41
- **26. Hon. Rhonda Shader**Placentia, Pres. Appt., Member at Large
- **27. Hon. Emma Sharif** Compton, RC District 26
- **28. Hon. Sharon Springer** Burbank, SFVCOG
- **29. Hon. John Valdivia**San Bernardino, SBCTA
- **30. Hon. Edward Wilson** Signal Hill, GCCOG
- **31. Hon. Bonnie Wright** Hemet, WRCOG





Southern California Association of Governments 900 Wilshire Boulevard, Suite 1700 – Policy A Meeting Room Los Angeles, California 90017 Thursday, August 1, 2019 11:00 AM

The Energy and Environment Committee may consider and act upon any of the items on the agenda regardless of whether they are listed as Information or Action items.

# CALL TO ORDER AND PLEDGE OF ALLEGIANCE (The Honorable Linda Parks, Chair)

#### **PUBLIC COMMENT PERIOD**

Members of the public desiring to speak on items on the agenda, or items not on the agenda, but within the purview of the Committee, must fill out and present a Public Comment Card to the Assistant prior to speaking. Comments will be limited to three (3) minutes per speaker. The Chair has the discretion to reduce the time limit based upon the number of speakers and may limit the total time for all public comments to twenty (20) minutes.

#### **REVIEW AND PRIORITIZE AGENDA ITEMS**

1. Minutes of the Meeting - June 6, 2019

#### **CONSENT CALENDAR**

#### **Approval Items**

Receive and File

2. Green Region Initiative - Sustainability Map Update Page 14

#### **INFORMATION ITEMS**

3. Southern California Regional Climate Adaptation Framework 20 mins. Page 20 (Jonathan Overman, Cambridge Systematics)

4. Caltrans District Vulnerability Assessments 20 mins. Page 28 (Reza Navai, Assistant Division of Transportation Planning Chief, Caltrans)

5. Connect SoCal PEIR Update 10 mins. Page 48

(Roland Ok, Senior Regional Planner, SCAG)

CHAIR'S REPORT (The Honorable Linda Parks, Chair)

Page 7



STAFF REPORT (Grieg Asher, SCAG Staff)

**FUTURE AGENDA ITEMS** 

**ANNOUNCEMENTS** 

**ADJOURNMENT** 







Southern California Association of Governments 900 Wilshire Boulevard, Suite 1700, Los Angeles, California 90017 August 1, 2019

#### **ENERGY AND ENVIRONMENT COMMITTEE** MINUTES OF THE MEETING **THURSDAY, JUNE 6, 2019**

THE FOLLOWING MINUTES ARE A SUMMARY OF ACTIONS TAKEN BY THE ENERGY AND ENVIRONMENT COMMITTEE (EEC). A DIGITAL RECORDING OF THE ACTUAL MEETING IS AVAILABLE FOR LISTENING IN SCAG'S OFFICE.

The Energy and Environment Committee (EEC) met at SCAG, 900 Wilshire Blvd., 17th Floor, Los Angeles, CA 90017. A quorum was present.

#### **Members Present**

Sup. Linda Parks (Chair)	Ventura County
Hon. David Pollock, Moorpark (Vice Chair)	VCOG
Hon. Margaret Clark, Rosemead	District 32
Hon. Robert Copeland, Signal Hill	GCCOG
Hon. Ned Davis, Westlake Village	LVMCOG
Hon. Paula Devine, Glendale	AVCJPA
Hon. Jordan Ehrenkranz, Canyon Lake	WRCOG
Hon. Mike Gardner, Riverside	WRCOG
Hon. Sandra Genis, Costa Mesa	OCCOG
Hon. Shari Horne, Laguna Woods	OCCOG
Hon. Diana Mahmud, South Pasadena	SGVCOG
Hon. Oscar Ortiz, Indio	CVAG
Hon. James Osborne, Lawndale	SBCCOG
Hon. Carmen Ramirez, Oxnard	District 45
Hon. Emma Sharif, Compton	GCCOG
Hon. Sharon Springer, Burbank	SFVCOG
Hon. Edward H.J. Wilson, Signal Hill	GCCOG

#### **Members Not Present**

Hon. Ana Beltran, Westmoreland	ICTC
Hon. Maria Davila, South Gate	GCCOG
Hon. Judy Mitchell, Rolling Hills Estates	District 40
Hon. Cynthia Moran, Chino Hills	SBCTA
Hon. Greg Morena, Santa Monica	WSCCOG

**OUR MISSION** To foster innovative regional solutions that improve

the lives of Southern Californians through inclusive

**OUR VISION** Southern California's Catalyst for a Brighter Future





Hon. Judy Nelson, Glendora

Sup. Luis Plancarte, Imperial County

Hon. Greg Raths, Mission Viejo

Hon. Deborah Robertson, Rialto

Hon. Meghan Sahli-Wells, Culver City

Hon. Rhonda Shader, Placentia

Hon. John Valdivia, San Bernardino

VACANT, BIASC

**SGVCOG** 

**Imperial County** 

OCCOG

District 8

WCCOG

President's Appointment

**SBCCOG** 

#### **CALL TO ORDER AND PLEDGE OF ALLEGIANCE**

Chair Linda Parks, Chair, called the meeting to order at 10:02AM, and invited The Honorable Ned Davis, Westlake Village, LVMCOG, to lead the Pledge of Allegiance.

#### **PUBLIC COMMENT PERIOD**

Chair Parks opened the public comment period.

Mr. Leeor Alpern, South Coast Air Quality Management District (SQAQMD) shared with the committee regarding services and programs available. SCAQMD has launched an application on both the IOS and Android mobile platforms that provide hourly updates on local air quality standards, clean fuel stations, electric charging, and hydrogen and natural gas. The 31<sup>st</sup> Annual Clean Air Awards is scheduled for October 4, 2019 at the LA Grand Hotel and shared that SCAQMD is offering \$500 rebates on furnace replacement.

#### **REVIEW AND PRIORITIZE AGENDA ITEMS**

There was no reprioritization of the agenda.

#### **ACTION/DISCUSSION ITEM**

1. Notice of Exemption (NOE) for the SCAG 2019 Local Demonstration Initiative

Chair Parks introduced the item and invited SCAG staff Hannah Brunelle to provide an update on the SCAG 2019 Local Demonstration Initiative, this project will implement temporary demonstration projects in six cities across the SCAG Region in Imperial, Los Angeles and Ventura counties. These projects are exempt from CEQA and will not have a significant impact on the environment.

A MOTION was made (Gardner) to recommend the Regional Council approve Resolution No. 19-612-1 approving the filing of the Notice of Exemption for the SCAG 2019 Local Demonstration Initiative, and recommend the Regional Council approve Resolution No. 19-612-5 to accept the



Active Transportation Funds for the project. Motion was SECONDED (Genis) and passed by the following votes:

AYE/S: Parks, Pollock, Clark, Copeland, Davis, Devine, Ehrenkranz, Gardner, Genis,

Horne, Ortiz, Osborne, Sharif, Springer (14)

NOE/S: None (0)

ABSTAIN/S: None (0)

#### **CONSENT CALENDAR**

#### Approval Item

2. Minutes of the Meeting - April 4, 2019

A MOTION was made (Sharif) to approve the Consent Calendar. Motion was SECONDED (Davis) and passed by the following votes:

AYE/S: Parks, Pollock, Clark, Davis, Devine, Ehrenkranz, Gardner, Genis, Horne, Ortiz,

Osborne, Sharif, Springer (13)

NOE/S: None (0)

ABSTAIN/S: Copeland (1)

#### **INFORMATION ITEMS**

#### 3. Local Input Survey Results

SCAG staff Roland Ok presented an illustrative presentation of the Local Input Survey Results including the objective of the survey, a review of the survey questions asked, and a summary of the key findings. The Local Input Survey was prepared in preparation for the development of the Connect SoCal/2020 RTP-SCS. The summary provided was based upon a tabulation of the multiple choice questions asked in the survey versus open-ended questions. If the committee is interested staff can provide a status on the trends identified in the open questions at a future meeting.

#### 4. SCAG Environmental Plan

Jason Greenspan, SCAG Manager of Sustainability provided the committee with an update on





SCAG's Environmental Plan (Plan). The Plan is a collection of operational policies and strategies initiated to reduce the agency's GHG emissions, waste and its overall environmental footprint. When adopted in December 2016 SCAG was seeking certification as a green business under the Los Angeles Green Business Program (LAGBP). Additional information regarding the LAGBP is available <a href="here">here</a>. The 2016 Environment Plan provides context concerning the discussions recently occurring at this committee regarding eliminating the use of plastic water bottles at SCAG meetings. Discussion ensued regarding several issues for consideration to be included in the next update of the Plan. Councilmember Wilson reiterated his previous inquiry about the use of alternate fuel vehicles for SCAG staff who receive a SCAG auto allowance. Justine Block, Deputy Legal Counsel responded that when this was brought up previously, staff forwarded this comment to the SCAG General Counsel and this item was incorporated during contract negotiations with the new Executive Director.

#### 5. Safety Leadership Symposium and Workshop Series

SCAG staff Hina Chanchlani provided a presentation on the Safety Leadership Symposium and Workshop Series held during the General Assembly. The aim for the Safety Leadership Symposium and Workshop Series was to educate and encourage collaboration among local elected officials to support collision-reducing policies, strategies and projects. Approximately 137 attendees participated in the series with 22 pledges received related to these efforts. This program will be included as part of the 2020 ConnectSoCal Plan scheduled for release fall 2019.

#### 6. The Future of the Workplace: Regional Summary and Travel Impacts

Chair Parks invited Jingjing Zang, Cambridge Systematics to present on the Future of the Workplace. As part of its Future Communities Initiative SCAG has undertaken studies to better understand teleworking behavior within the SCAG region and emerging trends. Ms. Zang's presentation considered several factors and reviewed emerging trends determined as part of the analysis including: co-working space, gig (freelance) economy and workplace automation and the impact these future workplace trends will have on the economy and technological changes altering work trips.

#### 7. Connect SoCal Technical Methodology Submittal to California Air Resources Board

SCAG staff Rongsheng Luo provided an update to the committee on the Connect SoCal Technical Methodology submitted to the California Air Resources Board (ARB) last month. As the MPO for the southern California Region, SCAG is required by California State statute to submit a technical methodology to ARB that SCAG intends to use to estimate GHG emissions from SCAG's Sustainable Communities Strategy (SCS). The deadline for submittal of the technical methodology to ARB was prior to SCAG initiating the SB 375 public hearing for the SCS which was met.



#### 8. SCAG Transportation Demand Management Strategic Plan Update

SCAG staff, Stephen Fox provided an illustrative update to the committee on SCAG's Transportation Demand Management (TDM) Strategic Plan. The TDM Strategic Plan was developed during summer 2018 and will be a guiding document for SCAG's future TDM planning and coordination activities, and will inform the development of Connect SoCal with an aim of reducing the demand on the current facilities. New technology-enabled mobility options will be incorporated into the next TDM Strategic Plan, determine the current state of TDM, identify best practices and opportunities to improve and expand TDM, understand impacts, develop regional goals and objectives that align with state and federal mandates including congestion reduction, air quality and sustainability and develop performance measures to evaluate effectiveness.

#### **CHAIR'S REPORT**

Chair Parks took this opportunity to welcome the new Energy and Environmental Committee member the Honorable Robert Copeland, Signal Hill.

#### **STAFF REPORT**

Members were informed that SCAG will be dark for the month of July.

#### **FUTURE AGENDA ITEM/S**

Supervisor Parks expressed interest in discussing Vehicle Miles Travel (VMT) versus Level of Service (LOS). She also expressed interest in having a discussion on Natural Gas/Bio-mass and its effect on Greenhouse Gas Emissions.

The Honorable Diane Mahmud expressed interest in learning more about planned power outages and preparation in high fire hazard zone areas.

The Honorable Carmen Ramirez informed she was interest in learning more about the Census and its impact on the Region.

The Honorable Diane Mahmud commented that she would like to have a report on regulations and compliance regarding organic waste.

The Honorable Oscar Ortiz remarked he'd like to hear more about development of a dedicated "greenspace" for drop off of organic waste.



The Honorable Sandra Genis would like to discuss the reduction of waste stream.

The Honorable David Pollock would like to explore the Intersection between RHNA allocations and SCAG's Sustainable Communities Strategy.

#### **ANNOUNCEMENT/S**

None.

#### **ADJOURNMENT**

There being no further business, Chair Parks adjourned the Energy and Environment Committee meeting at 12:02PM. The next regular meeting is scheduled for Thursday, August 1, 2019 from 10:00AM - 12:00PM

[MINUTES ARE UNOFFICIAL UNTIL APPROVED BY THE EEC]
//


Respectfully submitted,

Vicki Hahn, CMC Deputy Clerk of the Board

#### ENERGY AND ENVIRONMENT COMMITTEE ATTENDANCE REPORT

2019-20

MEMBERS	Date Appointed if after 5/1/19	Representing	COUNTY	May	Jun	Jul	Aug	Sep	Oct	Nov	Dec	Jan	Feb	Mar	Apr	Total Mtgs Attended To Date
Beltran, Ana		Westmoreland, ICTC	Imperial		0											0
Clark, Margaret		Rosemead, RC District 32	Los Angeles		1											1
Copeland, Robert	Jun-19	Signal Hill, GCCOG	Los Angeles		1											1
Davila, Maria		South Gate, GCCOG	Los Angeles		0											0
Davis, Ned		Westlake Village, LVMCOG	Los Angeles		1											1
Devine, Paula		Glendale, AVCJPA	Los Angeles		1											1
Ehrenkranz, Jordan		Canyon Lake, WRCOG	Riverside		1											1
Gardner, Mike		Riverside, WRCOG	Riverside		1											1
Genis, Sandra		Costa Mesa, OCCOG	Orange		1											1
Horne, Shari		Laguna Woods, OCCOG	Orange		1											1
Mahmud, Diana		So. Pasadena, SGVCOG	Los Angeles		1											1
Mitchell, Judy		Rolling Hills Estates, RC District 40	Los Angeles		0											0
Momberger, Toni	Aug-19	Redlands, SBCTA	San Bernardino													
Moran, Cynthia		Chino Hills, SBCTA	San Bernardino		0											0
Morena, Greg	May-19	Santa Monica, WCCOG	Los Angeles		0											0
Nelson, Judy		Glendora, SGVCOG	Los Angeles		0											0
Ortiz, Oscar		Indio, CVAG	Riverside		1											1
Osborne, Jim		Lawndale, SBCCOG	Los Angeles		1											1
Parks, Linda (CHAIR)		Ventura County	Ventura		1											1
Plancarte, Luis		Imperial County	Imperial		0											0
Pollock, David (Vice Chair)		Moorpark, VCOG	Ventura		1											1
Ramirez, Carmen		Oxnard, RC District 45	Ventura		1											1
Raths, Greg		Mission Viejo, OCCOG	Orange		0											0
Robertson, Deborah		Rialto, RC District 8	San Bernardino		0											0
Sahli-Wells, Meghan		Culver City, RC District 41	Los Angeles		0											0
Shader, Rhonda	Jun-19	Placentia, President's Appointment			0											0
Sharif, Emma		Compton, RC District 26	Los Angeles		1											1
Springer, Sharon		Burbank, SFVCOG	Los Angeles		1											1
Valdivia, John		San Bernardino, SBCCOG	San Bernardino		0											0
Wilson, Edward H.J.		Signal Hill, GCCOG	Los Angeles		1											1
VACANT		BIASC	Orange													0





**EXECUTIVE DIRECTOR'S** 

APPROVAL

Kome Aprise



**REPORT** 

Southern California Association of Governments 900 Wilshire Boulevard, Suite 1700, Los Angeles, California 90017

August 1, 2019

**To:** Community

Economic & Human Development Committee (CEHD)

Energy & Environment Committee (EEC)

Transportation Committee (TC)

Regional Council (RC)

From: Grieg Asher, Program Manager I, Sustainability, (213) 236-

1869, asher@scag.ca.gov

Subject: Green Region Initiative - Sustainability Map Update

**RECOMMENDED ACTION FOR RC:** 

For Information Only - No Action Required

**RECOMMENDED ACTION FOR CEHD, EEC AND TC:** 

Receive and File

STRATEGIC PLAN:

This item supports the following Strategic Plan Goal 2: Advance Southern California's policy interests and planning priorities through regional, statewide, and national engagement and advocacy.

#### **EXECUTIVE SUMMARY:**

The CivicSpark program is a statewide Governor's Initiative AmeriCorps program administered by the State of California's Office of Planning and Research and the Local Government Commission (LGC). SCAG is a regional partner and beneficiary of the CivicSpark program and has hosted CivicSpark Fellows working in the Sustainability Department for the past five (5) years. SCAG's 2018-19 CivicSpark Fellows—April Crain, Guadalupe Franco, and Elisa Barrios—have prepared an update on the SCAG Green Region Initiative (GRI) map. The goal of GRI is to illustrate the status and progress of the region across 28 sustainability indicators.

#### **BACKGROUND:**

To enhance the development of the existing Green Region Initiative Sustainability Indicators project, SCAG partnered with the Local Government Commission (LGC) to host three CivicSpark Fellows. The project provides a visual resource of sustainability progress across the 191 cities and six counties within the SCAG region in both policy and performance. The policies and performance mapped for this project help identify existing best practices across 28 sustainability indicators.



The CivicSpark program is a statewide Governor's Initiative AmeriCorps program administered by the State of California's Office of Planning and Research and the LGC. The program places 90 Fellows in local governments around the state to help build local capacity around climate, housing, water and resiliency issues. SCAG is a regional partner and beneficiary of the CivicSpark program and has hosted CivicSpark Fellows in the Sustainability Department for the past five years.

This year's CivicSpark Fellows have continued work on the GRI Sustainability Indicators project, which charts and maps progress across 28 sustainability topics in every city and county in the SCAG region. The final deliverables of the 2018-19 CivicSpark program year are 11 updated maps, which create a polished and enhanced GRI v 3.6, individual GIS shapefiles to be accessed via SCAG's Open Data Portal, as well as simplified regional sustainability statistics through utilization of the GRI data. Overall, the GRI provides a resource for SCAG staff, local governments, and the public to explore best practices in the region, facilitate collaboration, and advance sustainability and resiliency planning in Southern California.

This project supports the 2020 RTP/SCS land use strategy to support local sustainability planning, highlighting best practices around the region and serving as a resource for other cities to replicate existing projects and tailor them to suit their unique needs.

SCAG's partnership with CivicSpark will continue through the next 2019-20 program year. The CivicSpark Fellows will continue collecting data on sustainability progress across the SCAG region. The Fellows will also conduct outreach from stakeholders on the map's functionality, purpose, and the indicators as a whole. They will then use this feedback to further refine and update the map. Finally, the Fellows will help organize webinars and meetings to provide technical assistance for local governments on sustainability best practices in the region.

#### FISCAL IMPACT:

The CivicSpark program is funded jointly by the LGC, and SCAG in its FY 19-20 Overall Work Program (065.137.10).

#### ATTACHMENT(S):

1. PowerPoint Presentation - CivicSpark

# Attachment: PowerPoint Presentation - CivicSpark (Green Region Initiative - Sustainability Map Update)

# CivicSpark 2018-19 Climate Fellows

Elisa Barrios, April Crain, and Lupe Franco



# Agenda

- SCAG and Civicspark
- Green Region Initiative
- Regional Climate Adaptation Framework
- Go Human
- CivicSpark Projects
- Next Steps








# CivicSpark and SCAG

- To enhance the development of the existing Green Region Initiative (GRI) Sustainability Indicators project, SCAG partnered with the Local Government Commission (LGC) to host three CivicSpark Fellows.
- The project provides a visual resource of sustainability progress across the 191 cities and six counties within the SCAG region in both policy and performance.
- The policies and performance mapped for this project help identify existing best practices across 28 sustainability indicators.
- The CivicSpark program is a statewide Governor's Initiative AmeriCorps program administered by the State of California's Office of Planning and Research and the Local Government Commission (LGC).
- SCAG is a regional partner and beneficiary of the CivicSpark program and has hosted CivicSpark Fellows working in the Sustainability Department for the past five (5) years.

# Green Region Initiative

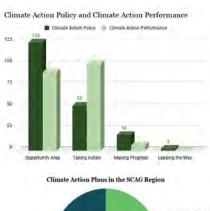


scaggreenregion@scag.ca.gov

SCAS Cities willbook CAPs 118

#### Green Region Initiative v3.6

The Green Region Initiative (GRI) tracks sustainability effort across the SCAG region. Through this simplified region-wide sustainability tool, the GRI provides a streamline platform for local jurisdictions to collaborate a share best practices ultimately creating a more sustainable Southern California.



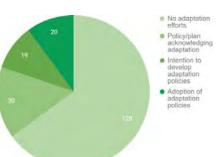
#### **Achievements**

- Completed updates to the GRI Policy Indicators and Storyman creating a polished and enhanc GRI v3.6
- Created GRI shapefiles that can be accessed via SCAG Open Data Portal and SCAG Geodatabase
- Quantified the regional efforts using the GRI to create sustainability statistics and GR at a Glance



#### Regional Climate Adaptation Framework

- Adaptation and resilience planning efforts in the region and across the country have been slow.
- Of the 191 cities and 6 counties in the SCAG region, only 20 have adopted adaptation plans/policies, whereas 128 have made little to no adaptation planning efforts.
- SCAG's Regional Climate Adaptation Framework will build a roadmap, offer support, and provide useable data and projections for our member cities to start planning for climat adaptation.
- This is absolutely vital to developing geographic, social, and economic resilience in the region.





# Working with Active Transportation



#### Go Human

- Go Human is the Active Transportation and Special Programs Departments campaign.
- Created with the goal of promoting pedestrian and bicyclist safety and a more active mode of transportation.
- The Fellows volunteered in two Go Human events: COAST Santa Monica and LA CoMotion.





# Civicspark Projects







# Next Steps

#### **Lupe Franco**

Attend San Jose State
University in the Fall for
Environmental Studies with a
focus on Environmental Justice
and Climate Research.



#### **Elisa Barrios**

Looking to continue my environmental career in a position that combines my passion for conservation and sustainability.

Attending a masters program in GIS and/or environmental science



#### **April Crain**

Attending the University of Colorado at Boulder Law School focusing on International Environmental Law.









Southern California Association of Governments 900 Wilshire Boulevard, Suite 1700, Los Angeles, California 90017

August 1, 2019

**To:** Energy and Environment Committee (EEC)

EXECUTIVE DIRECTOR'S APPROVAL

Kome Aprise

From: Grieg Asher, Program Manager I, Sustainability, (213) 236-

1869, asher@scag.ca.gov

**Subject:** Southern California Regional Climate Adaptation Framework

#### **RECOMMENDED ACTION:**

Information Only - No Action Required

#### **STRATEGIC PLAN:**

This item supports the following Strategic Plan Goal 2: Advance Southern California's policy interests and planning priorities through regional, statewide, and national engagement and advocacy.

#### **EXECUTIVE SUMMARY:**

SCAG has initiated preparation of a Southern California Regional Climate Adaptation Framework (CAF) to help the region's jurisdictions improve resiliency to climate-related stressors such as extreme heat, wildfire, drought, flooding, precipitation rates and sea level rise. The CAF will address existing vulnerabilities through the lens of land use and transportation, and provide implementation tools for local jurisdictions to adapt to climate change. Tools are also intended to help stakeholders more effectively communicate about climate stressors and identify opportunities for the region's land use pattern and transportation system to be more adaptable. SCAG's consultant team will summarize the project's status and identify upcoming deliverables and milestones.

#### **BACKGROUND:**

Climate change adaptation planning has become more pressing with each passing year as the SCAG region experiences extreme climate-related events more frequently, such as the destruction, travel congestion and air quality degradation from wildfires, inland flooding and mudslides from torrential rainstorms, coastal flooding from sea level rise, and urban heat island effects from unusually high temperatures. These events have become persistent reminders to local governments, residents, workers and businesses throughout the SCAG region that systematic adaptation and resiliency planning must become a high priority. Moreover, since climate stressors do not follow jurisdictional boundaries, effective management of and adaptation to risks posed by climate change will require cross-jurisdictional coordination and collaboration.



SCAG staff identified an opportunity in 2017 to develop a Southern California Regional Climate Adaptation Framework (CAF) including a regional assessment of vulnerabilities and risks, as well as the identification of tools for local jurisdictions to plan for mitigation measures and guide their future growth with climate adaptation in mind. With discretionary resources available from the 2017 SB1-funded Adaptation Planning Grant Program, Caltrans awarded SCAG a \$941,700 competitive planning grant to prepare the comprehensive CAF, which will include implementation tools, data, and resources for all SCAG region jurisdictions to prepare vulnerability assessments, adaptation plans, general plans, and other documents.

In early 2019, SCAG initiated a contract with Cambridge Systematics, Inc. to help prepare the CAF. Since the project's initiation, a Climate Adaptation Working Group has been established with key regional stakeholders, and a kickoff meeting was conducted in spring 2019. Part of the project's scope will be for the consultant to prepare a multipart analysis of transportation and land use impacts of climate events, including the use of the SCAG Regional Travel Demand Model, location based services data for transportation impacts, and mapping software for land use impacts. Ultimately, the final CAF will include a multilingual Southern California Adaptation Planning Guide, which will walk cities through a detailed consideration of risk and strategy development, and will emphasize ongoing monitoring as essential to extracting maximum adaptation benefits.

#### FISCAL IMPACT:

This project is funded in SCAG's Fiscal Year 2019-2020 Overall Work Program under 20-145.4834.01.

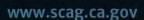
#### **ATTACHMENT(S):**

1. PowerPoint Presentation - Climate Adaptation Framework

#### **SCAG Climate Adaptation Framework**

**Energy and Environment Committee** 

Grieg Asher, David Von Stroh SCAG Sustainability Department, Cambridge Systematics consultant team August 1, 2019





# Adaptation planning coordination and guidance



- · Coordination strategy will:
  - Encourage and offer platforms for cooperation
  - Assist jurisdictions with tools and techniques to facilitate regional coordination on adaptation strategies
  - Identify gaps in understanding and connections
  - · Guard against "maladaption"
  - Allow communities to identify strategies to reduce those climate risks in an efficient and effective manner

# Public Outreach Focus Groups/ Interviews with Advocacy Groups Understand potential messages and strategies Test specific messages and strategies Reference Guides and Capacity Building Toolkit


Jurisdictional Outreach Jurisdictional Focus Groups and Survey

Understand outreach and planning experience and capacity

Jurisdictional Interviews

Greater understanding of specific issues in targeted geographies Document results and share best practices

### **General Plan Guidance Overview**



- · Gap analysis and overview
- Model language for:
  - Circulation, Land Use, Safety and Environmental Justice General Plan elements
  - Local Coastal Programs
- Develop checklist of components needed to address vulnerability and identify adaptation solutions

Identifies a comprehensive suite of policies for jurisdictions to choose from and tailor to suit their local context

# **Transportation and Land Use Analysis**



- Risk Mapping
  - · Wildfires, Sea Level Rise, Flooding, Extreme Heat Impacts
- Travel Demand Modeling (TDM)
  - Baseline
  - Climate Impact Scenarios based on risk mapping
  - · Adaptation/Mitigation Scenarios
- Location-Based Services Data Analysis
  - Selected Recent Events (wildfires, floods)
  - Before, during, after travel patterns, residential, workplace
- Case Studies Toolkit

# Risk and Vulnerability Mapping

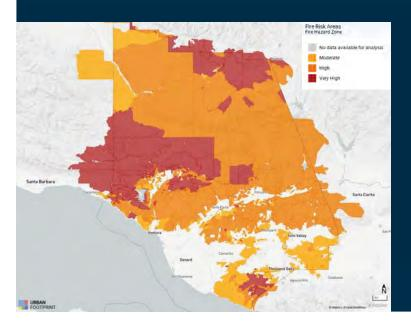


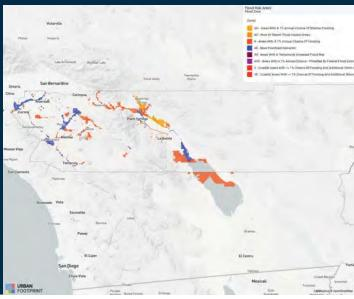
- Wildfire Risk, Sea Level Rise, Extreme Precipitation Flood Risk
- County and Regional Mapping
- Impacts Data Summary
  - Dwelling Units
  - Population
  - Jobs
  - Land Area

# **Risk and Vulnerability Mapping**

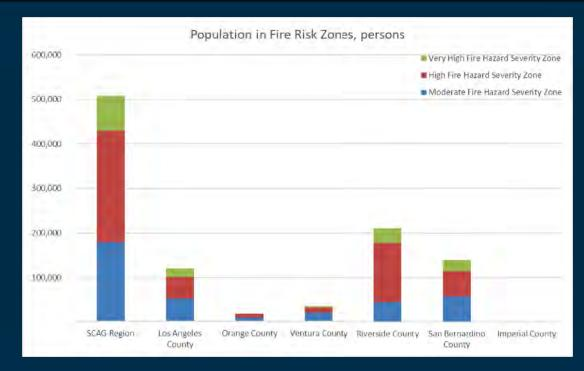
Ventura County Wildfire Risk Source: CalFire

Riverside County Flood Risk Source: FEMA





# **Risk and Vulnerability Mapping**



# **Wildfire and Flood Events for Analysis**

Event	Name	County	Start Date	End Date	Note
Fire	Thomas Creek Rye	Ventura Los Angeles Los Angeles	12/4/2017 12/5/2017 12/5/2017	1/12/2018 12/5/2017 12/13/2017	281,791 acres burned 15,619 acres burned 6,048 acres burned
Fire	Woolsey	LA, Ventura	11/8/2018	11/22/2018	96,949 acres burned
Fire	Holy	Orange, Riverside	8/6/2018	9/13/2018	23,136 acres burned
Fire	Cranston	Riverside	7/26/2018	8/10/2018	13,139 acres burned
Fire	Canyon 2	Orange	10/9/2017	10/17/2017	9,198 acres burned
Flood	Palm Springs	Riverside, San Bernardino	2/14/2019	2/14/2019	>\$2 Million damages
Flood	Costa Mesa, Malibu	Orange, Ventura	11/29/2018	12/6/2018	Mudslides and flooding



Risk and Vulnerability Mapping

Orange County 1 meter Sea Level Rise + extreme storm conditions
Source: CalFloD-3D (CalAdapt)



#### **Additional tools and resources**



- Gap Analysis
- Interactive Mapping Tool
- Finance/funding workshop
- Principles and Metrics Reference guide
- Decision-making spreadsheet toolkit
- Risks/Adaptations project tracking tool

# Contact the project team

#### **SCAG**

Grieg Asher asher@scag.ca.gov

Cambridge Systematics

David Von Stroh dvonstroh@camsys.com

Adaptation Team adaptation@scag.ca.gov



www.scag.ca.gov





Southern California Association of Governments 900 Wilshire Boulevard, Suite 1700, Los Angeles, California 90017

August 1, 2019

**To:** Energy & Environment Committee (EEC)

EXECUTIVE DIRECTOR'S APPROVAL

Lone Aprise

Transportation Committee (TC)

From: Jason Greenspan, Manager of Sustainability, Planning Division,

213-236-1859, greenspan@scag.ca.gov

**Subject:** Caltrans District Vulnerability Assessments

#### RECOMMENDED ACTION FOR EEC:

For Information Only – No Action Required

#### **RECOMMENDED ACTION FOR TC:**

Receive and File

#### **STRATEGIC PLAN:**

This item supports the following Strategic Plan Goal 2: Advance Southern California's policy interests and planning priorities through regional, statewide, and national engagement and advocacy.

#### **EXECUTIVE SUMMARY:**

Caltrans is in the process of preparing reports on the vulnerability of the state highway system to the effects of climate change. The intention of the these vulnerability assessment reports is to provide data to support the discussion about how climate change impacts the way the state highway system is planned, designed, built, operated and maintained. The vulnerability assessment reports for twelve districts throughout California will ultimately evaluate which state highways are most vulnerable to flooding and other damage, assess possible consequences, and evaluate methods for deciding how to prioritize action. Representatives from Caltrans will provide a broad overview of the statewide goal, purpose and process of developing vulnerability assessment reports.

#### **BACKGROUND:**

In an effort to address Climate Change for both mitigation and adaptation purposes, Caltrans is taking steps to fully integrate climate change into transportation investment decision making, from planning to project development, operations and maintenance. Caltrans' objective is to make the state highway system more resilient, sustainable, and adaptable to climate-spurred events and extreme weather. To identify where the state highway system is most vulnerable to the impacts of climate change and extreme events, Caltrans is conducting vulnerability assessments throughout the state at the district level using five climate stressors: sea level rise, storm surge, changes in





precipitation, changes in temperature, and increased wildfires. Although the vulnerability assessment reports neither propose specific projects nor discuss costs, they use the best science currently available on potential temperature changes and sea level rise to assess the various types of risks the state will need to prepare for in the future. District vulnerability assessment reports will project future climate scenarios, quantify and map impacts of climate change stressors, and identify transportation assets as risk.

Three vulnerability assessments have been completed thus far for the Oakland/San Francisco, Fresno and Redding Caltrans districts. Vulnerability assessments for Los Angeles, San Bernardino and San Diego are pending release this fall, with six additional districts next in line, including Orange County.

#### FISCAL IMPACT:

None.

#### ATTACHMENT(S):

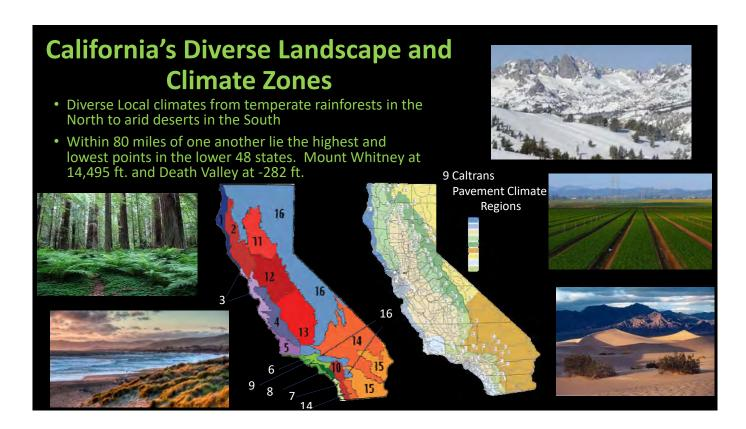
1. PowerPoint Presentation - Caltrans District Vulnerability Assessments



TOWARD A CLIMATE RESILIENT STATE TRANSPORTATION DEPARTMENT

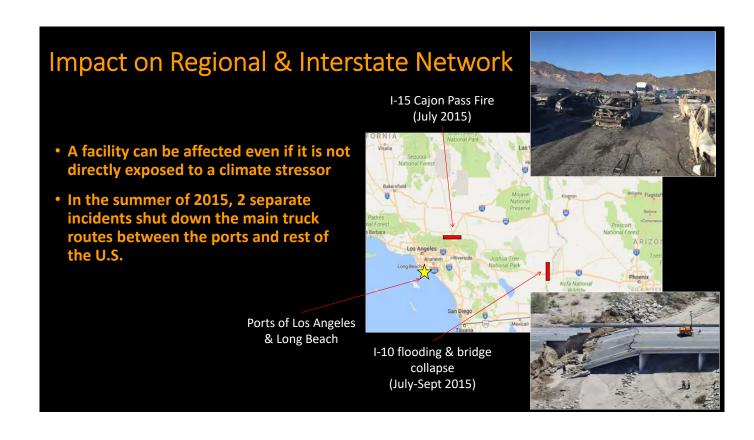
Reza Navai, Ph.D, AICP
Assistant Division Chief
Transportation Planning
California Department of Transportation

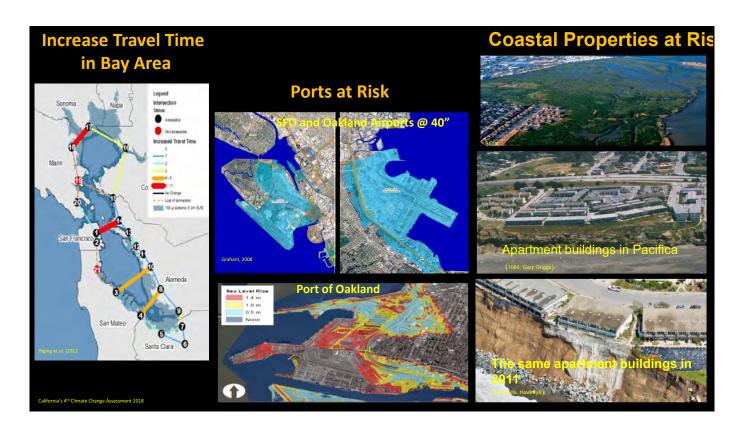
Southern California Association of Governments Energy and Environmental Committee August 1, 2019











# **Pathway to Resiliency**

What Are We Doing?

**Vulnerability Assessments** 

- Project climate Impacts on state highways and transportation assets
- Develop GIS Map and Data base
- Local and Regional partnership

**Climate Adaptation Strategies** 

- Prioritize assets at risk
- Develop adaptation strategies
- Integrate into Caltrans business practices
- Develop Standards for planning, design, and project programming

# Adaptation Based on Historical Data (Reactive Adaptation)

- Adapting to Recurring Events or where Impact is already Visible
- Data is available and Collected Overtime
- No Regrets Adaptation Actions

















### SR 37 Alternative Routes Betweenl-80 and 101


- SR 37 Corridor is 21 miles
- Northern Rte (Hwy 12 to Hwy 116) = 44 miles
- Southern Rte (Richmond Bridge –580) =
   43 miles
- SR-37 closure would have severe impact to I-80, SR 101 and sub corridors





## Adaptive Structural Scenarios Considered

- Berm/Embankment
- Box Girder Causeway (over land)
- Bridge/causeway (over land-water)







## Adapting to Future Conditions – Raising the Bar (Proactive Adaptation)

- Challenges:
  - Risk-Based Planning/Design with Uncertainty
  - Better Data Narrowing Uncertainty
  - Training Adaptive Design & Natural Infrastructure
  - Complex Models Projections vs. Historical Data
    - ➤ Global Climate Models (GCMs) i.e., IPCC
    - **▶** Probabilistic/Scenario-Based projections i.e., RCPs
    - > Applied Models i.e., CoSMoS (storm model)

Toward Resiliency in Transportation System



### **Vulnerability Assessments by Regions**

- Project future climate scenarios (2050, 2070, 2100)
- Quantify and map impacts of climate stressors
- Identify assets at risk (roads, bridges, culverts, etc.)



**Climate Change Stressors Studied** 











Sea Level Rise

Storm Surge

Precipitation

**High Temperatures** 


Wildfires

# All 12 Caltrans Districts Will Receive:



#### Summary Report

- Overview of the natural environment and transportation infrastructure
- Description of the interaction of the transportation system and identified stressors



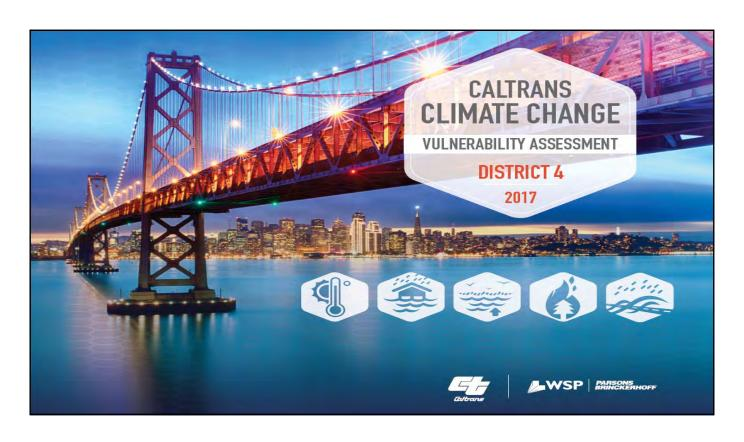
#### Technical Report

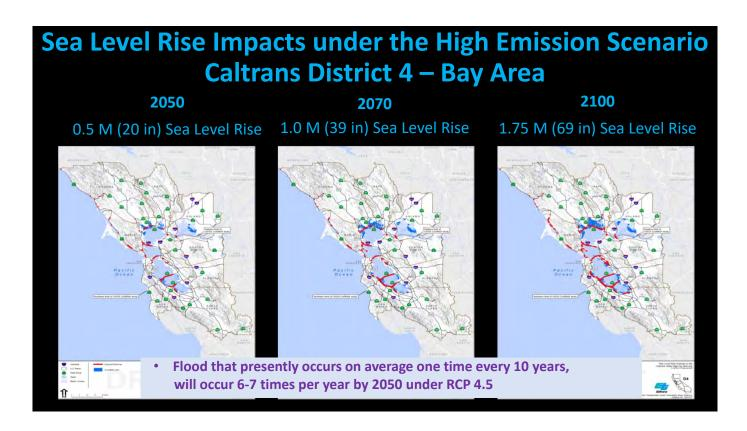
- Background on data used to develop reports
- Vulnerability assessment methodology



#### On-line viewer Tool

 Posted online, the tool allows users to toggle stressors on and off to visualize locations of the stressors

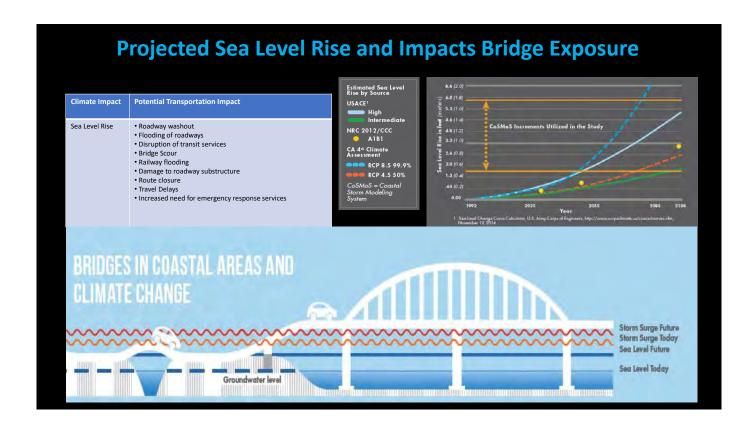













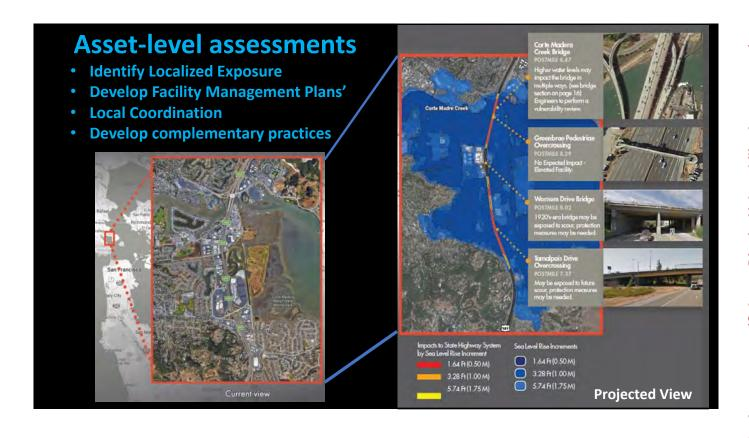


























Southern California Association of Governments 900 Wilshire Boulevard, Suite 1700, Los Angeles, California 90017

August 1, 2019

**To:** Energy and Environment Committee (EEC)

EXECUTIVE DIRECTOR'S APPROVAL

From: Roland Ok, Senior Regional Planner, Compliance &

Performance Monitoring, (213) 236-1819, ok@scag.ca.gov

Subject: Connect SoCal PEIR Update

Kome Ajrise

#### **RECOMMENDED ACTION:**

Information Only - No Action Required

#### **STRATEGIC PLAN:**

This item supports the following Strategic Plan Goal 1: Produce innovative solutions that improve the quality of life for Southern Californians.

#### **EXECUTIVE SUMMARY:**

The purpose of this report is to provide a status update on comments received in response to the Notice of Preparation (NOP) for the Connect SoCal Program Environmental Impact Report (PEIR) that SCAG released for a 30-day public review and comment period on January 23, 2019, update on comments received during the Scoping Meetings that were held on February 22, 2019, and an overview of stakeholder outreach meetings that occurred from June 2019 to July 2019. Additionally, this report provides a preliminary draft outline and a schedule of key milestones for the PEIR.

#### **BACKGROUND:**

Pursuant to the federal Fixing America's Surface Transportation (FAST) Act (Pub. L. No. 114-94) and Section 65080 of the California Government Code, SCAG is required to adopt and update a long-range regional transportation plan (RTP) every four (4) years. SCAG's last RTP was adopted in 2016 and an updated RTP is required to be adopted by April 2020. In accordance with the Sustainable Communities and Climate Protection Act of 2008, or Senate Bill (SB) 375 (Steinberg), the RTP will include a Sustainable Communities Strategy (SCS) which details strategies to reduce greenhouse gas (GHG) emissions from passenger vehicles (automobiles and light-duty trucks). As one of the State's 18 MPOs, SCAG must prepare an SCS that demonstrates the region's ability to attain GHG emission-reduction targets through integrated land use, housing, and transportation planning.

CEQA and its implementing regulations (*State CEQA Guidelines*) require SCAG as the Lead Agency to prepare an EIR for any discretionary government action, including programs and plans that may cause significant environmental effects. *Connect SoCal* is a regional planning document updated



every four years (see further discussion below). *Connect SoCal* would update the 2016 RTP/SCS. Given the regional level of analysis provided in *Connect SoCal*, a Program EIR (PEIR) is the appropriate CEQA document. A PEIR is a "first-tier" CEQA document designed to consider "broad policy alternatives and program wide mitigation measures" (*State CEQA Guidelines* Sec. 15168). The programmatic environmental analysis for the *Connect SoCal* PEIR will evaluate potential environmental effects consisting of direct and indirect effects, growth-inducing impacts, and cumulative impacts resulting from the Plan, and will include mitigation measures to offset any identified potentially significant adverse environmental effects. As a first-tier document, the PEIR may serve as a foundation for subsequent, site-specific environmental review documents (including Addendums, Supplemental EIRs, Subsequent EIRs) for individual transportation and development projects in the region (*State CEQA Guidelines* Sec. 15385).

In addition to fulfilling legal requirements, the PEIR will provide an opportunity to inform decision makers and the public about potential environmental effects associated with the implementation of the RTP and alternatives. This first-tier regional-scale environmental analysis will also help local agencies evaluate and reduce direct and indirect impacts, growth-inducing impacts, and cumulative environmental effects with respect to local projects.

### SUMMARY OF COMMENTS OF NOP AND SCOPING MEETING COMMENTS FOR THE CONNECT SOCAL PEIR:

As indicated in the February 7, 2019 Staff Report to the EEC, staff prepared the NOP for *Connect SoCal*, which was authorized for release and 30-day public review by the EAC on January 16, 2019. The public review period for the NOP occurred from January 23, 2019 to February 22, 2019. The NOP was released to notify local, state and federal agencies, and other interested agencies, organizations and individuals that SCAG plans to prepare a PEIR for *Connect SoCal*. The NOP provided a brief overview of the plan, environmental topics to be evaluated and a description of preliminary draft alternatives to be evaluated. As part of the scoping process required under CEQA, two NOP scoping meetings were conducted on February 13, 2019. SCAG received 30 comment letters in response to the NOP. Additionally, approximately 50 guests participated in the scoping meetings. Breakdown of commenters for the NOP and scoping meetings are listed below:

Breakdown of Commenters on the NOP and Scoping Meetings <sup>1</sup>	Number
Sovereign Nation	2
County Transportation Commission	2
Business Organizations	8
Air Districts	2

<sup>&</sup>lt;sup>1</sup> SCAG received 30 comment letters in response to the NOP and while the scoping meeting was attended by 50 guests, 18 of the guests actively provided comments.





Environmental Advocacy Groups	9
State Agencies	3
Local Jurisdictions	6
Legal, other Advocacy Groups and Residents	15
Elected Officials	1

Both PEIR and *Connect SoCal* related topics were raised by the commenters. The breakdown of the NOP and scoping meeting comments, by topic area, are provided below:

Document	Breakdown of Topic Areas	Number
PEIR	Air Quality	9
	Alternatives	7
	Biological Resources	10
	Greenhouse Gas Emissions	13
	Hazards	2
	Hydrology	3
	Land Use and Planning	6
	Mitigation Measures	5
	Population and Housing	7
	Transportation and Traffic	14
	Utilities and Service Systems	2
	Alternative Planning Scenario	4
	Active Transportation	3
	Aviation	2
	Climate Change	6
	Electric Vehicle	1
	Environmental Justice	5
Plan	Good Movement	3
	Inclusion of Projects	3
	Infill/Transit Oriented Development	3
	Natural Lands	1
	Performance Measures	1
	Scenario Planning	3
	Transit and Rail	1

#### SUMMARY OF KEY COMMENTS FROM THE NOP AND SCOPING MEETING:





As mentioned previously, SCAG received a variety comments from interested parties listed above. Upon evaluation, SCAG determined that there were several recurring comments related to certain topics. SCAG has identified these comments as "Key Comments". Key Comments include but are not limited to the following:

<u>Vehicle Miles Travelled (VMT) Analysis</u>: Several commenters have posed strong concerns over California Air Resources Board's (CARB) use of VMT reduction targets as a strategy for greenhouse gas (GHG) reduction. Commenters have stated that the VMT reduction targets are inaccurate, unattainable, and in conflict with SB 375. Commenters who oppose VMT based analysis have requested that SCAG should reject CARB's decision to impose VMT reduction targets.

While some commenters have opposed the use of VMT reduction targets, other commenters have supported CARB's decision, as they believe that VMT reduction would reduce greenhouse gas emissions and help in promoting the building of sustainable neighborhoods, increased public transit, and the protection of natural resources.

<u>Biological Resources:</u> Several commenters have stated that SCAG's *Connect SoCal* PEIR place a greater emphasis on wildlife corridors, wildlife connectivity, and conservation lands and wetlands protection. Commenters have also requested that SCAG analyze impacts to biological resources as it relates to climate change. Furthermore, commenters have requested that SCAG develop stronger mitigation measures to protect biological resources.

<u>Climate Change and Greenhouse Gas Emissions</u>: Several commenters have requested that SCAG's analysis of GHG emissions include an analysis of climate resiliency and climate adaptation. Additionally, commenters have requested that SCAG refer to CARB's Mobile Source Strategy guidelines to address GHG impacts.

<u>Air Quality</u>: Several commenters have requested that the PEIR be consistent with the Air Quality Management Plans (AQMPs) created by the air districts located within the region. Furthermore, commenters have requested that the PEIR incorporate best management practices (BMPs) and mitigation measures noted in the AQMPs.

<u>Alternatives:</u> Several commenters have requested that SCAG provide additional clarification with respect to alternatives. Some of the commenters have expressed their preference to the Intensified Land Use alternative, while others have requested to provide additional input in the scenario planning and/or alternative development process.

<u>Environmental Justice:</u> While not directly related to CEQA, several commenters have requested that SCAG evaluate environmental justice impacts within the PEIR. Commenters have recommended that the PEIR include an accounting of investment in disadvantaged communities



that addresses discrepancies in access to transportation options. Additionally, commenters have requested that the PEIR incorporate analysis and data related to race/ethnicity, age and low income and their exposure to poor air quality and health hazards.

#### **OVERVIEW OF CONNECT SOCAL STAKEHOLDER OUTREACH MEETINGS:**

As part of the PEIR process, SCAG hosted five stakeholder outreach meetings at its Downtown Los Angeles office. The outreach meetings were targeted towards specific stakeholder groups and tailored to their specific interests. The purpose of the stakeholder outreach meetings were to follow up with comments received from the NOP and to solicit input on SCAG's environmental analysis and mitigation measures. The stakeholder outreach meetings and their meetings dates are as follows:

- Business Groups June 26, 2019
- Environmental Groups June 26, 2019
- Land Management Agencies and Air Districts July 9, 2019
- State and County Transportation Commissions and Council of Governments June 16, 2019
- State Agencies June 16, 2019

#### SUMMARY OF KEY COMMENTS FROM THE STAKEHOLDER OUTREACH MEETINGS:

Similar to the NOP and Scoping Meetings, SCAG received comments covering a wide range of topics. Key Comments include but are not limited to the following:

<u>Vehicle Miles Travelled (VMT) Analysis:</u> Similar to the NOP and Scoping Meeting Comments, some stakeholders posed strong concerns over California Air Resources Board's (CARB) use of VMT reduction targets as a strategy for greenhouse gas (GHG) reduction.

<u>Air Quality:</u> Air District Stakeholders have requested that the PEIR be consistent with the Air Quality Management Plans (AQMPs) created by the air districts located within the region. Additionally, they requested clarifications regarding the PEIRs Health Risk Assessment (HRA) and have requested that SCAG use recent data available from the air districts.

<u>Mitigation Measures:</u> Several stakeholders requested additional clarification our SCAG's mitigation approach and that the PEIR list mitigation that is not over prescriptive, yet feasible for implementation.

<u>Climate Change and Greenhouse Gas Emissions:</u> Similar to the NOP and Scoping Meetings, several stakeholders reiterated that SCAG's analysis of GHG emissions include an analysis of climate resiliency and climate adaptation.

<u>CEQA Streamlining:</u> Several stakeholders requested clarification as to how local lead agencies would be able to use the Connect SoCal PEIR as a document to tier off of.



#### **KEY UPDATES FOR THE CONNECT SOCAL PEIR:**

Based on comments received, SCAG has identified key update areas for the Connect SoCal PEIR:

- Clarify the CEQA streamlining process for efficient development of future projects.
- Clarify the difference between a Program and Project EIR.
- Conduct additional Stakeholder Outreach.
- Improve or incorporate new mitigation measures (program and project-level mitigation measures).
- Address Governor's Office of Planning and Research (OPR) updates to the State CEQA Guidelines (i.e., Wildfire, SB 743, Climate Change).
- Engage in Tribal Consultation pursuant to AB 52.
- Provide clear and concise descriptions with respect to PEIR alternatives.
- Design the PEIR as a resource tool for local jurisdictions.

#### PRELIMINARY DRAFT OUTLINE FOR THE CONNECT SOCAL PEIR:

Staff has prepared a preliminary draft outline for the *Connect SoCal* PEIR. Staff intends to provide the EEC with periodic updates discussing progress regarding the PEIR and to offer members of the EEC ample opportunities to become familiar with the preliminary comments of the PEIR. The preliminary draft outline is as follows.

- Executive Summary
- Section 1.0 Introduction
- Section 2.0 Project Description
- Section 3.0 Environmental Impact Analysis and Mitigation Measures
- Section 4.0 Alternatives
- Section 5.0 Long Term CEQA Considerations
- Section 6.0 Persons and Sources Consulted
- Technical Appendices supporting the Draft PEIR

#### **ENVIRONMENTAL FACTORS CONSIDERED:**

The PEIR is a programmatic document that will analyze potential effects of the Plan on the environment. Although *Connect SoCal* will include some individual transportation projects, the PEIR does not specifically analyze environmental effects of any individual transportation or development project. Project-level environmental analyses will be prepared by implementing agencies on a project-by-project basis as projects proceed through the design and decision-making process.

The potential scope of environmental effects that warrant analysis in the *Connect SoCal* PEIR are as follows:

- Aesthetics and Views
- Agriculture and Forestry Resources

- Hazards and Hazardous Materials
- Hydrology and Water Resources





- Air Quality
- Biological Resources and Open Space
- Cultural Resources
- Energy
- Geology, Soils and Mineral Resources
- Greenhouse Gas Emissions and Climate Change
- Tribal Cultural Resources

- Land Use and Planning
- Noise
- Population and Housing
- Recreation
- Transportation/Traffic
- Public Services and Utilities
- Wildfire

#### **DRAFT SCHEDULE:**

Key dates for the development and completion of the Connect SoCal PEIR are listed below:

Milestone	Anticipated Date
AB 52 Consultation	1 <sup>st</sup> and 2 <sup>nd</sup> Quarter 2019 (Completed)
Stakeholder Outreach	2 <sup>nd</sup> and 3 <sup>rd</sup> Quarter 2019 (Completed)
Complete Draft PEIR	3 <sup>rd</sup> Quarter 2019
Release Draft PEIR for Public Review	November 2019
Complete Final PEIR	1 <sup>st</sup> and 2 <sup>nd</sup> Quarter 2020
Adoption and Certification	April 2020

#### **FISCAL IMPACT:**

Work associated with this item is included in the current Fiscal Year 2019/20 Overall Work Program (020.0161.04: Regulatory Compliance).