## Safe and Active Streets

Regional Planning Working Group

Thursday, September 9, 2021

www.scag.ca.gov



#### **Session Logistics**





The meeting will take approximately two hours.



All participant lines will be muted.



At the end of each presentation, there will be a Q & A. If you have a question, please type it into the chat box.



All presentations will be emailed to those who registered to participate in today's meeting. **Interpretation services available!** 

SCAG offers free interpretation services for the Safe and Active Streets Working Group (and other SCAG events)

When registering, indicate your interest in interpretation services and your preferred language.

Interpretation services are guaranteed with 72-hour advance notice.





#### Agenda



1.	Welcome • Hannah Keyes, SCAG	1:00 – 1:05pm
2.	<ul> <li>SBCTA Comprehensive Pedestrian Sidewalk Connectivity Plan Phase 2</li> <li>Stephanie Cheng, Fehr &amp; Peers</li> </ul>	1:05 – 1:25pm
3.	GO HUMAN: Community Safety Ambassador Showcase • Lyndsey Nolan, CalWalks; Brian Chong, City of Moorpark	1:25 – 1:45pm
4.	<ul> <li>GO HUMAN: Mini Grant Showcase</li> <li>Becky Gillam, Safe Routes Partnership; Jenny Yu, KOA; Councilmember Denise Davis, City of Redlands</li> </ul>	1:45 – 2:15pm
5.	GO HUMAN: Peer Exchange Sharebacks and Safety Pledge Invitations <ul> <li>Alina Borja, SCAG</li> </ul>	2:15 – 2:25pm
6.	GO HUMAN: Activate Artesia Demonstration • Hannah Brunelle, SCAG • Ricardo Light, City of Long Beach	2:25 – 2:30pm
7.	Regional Data Platform • Caitlin Smith, ESRI	2:30 – 2:50pm
8.	SCAG Updates • Hannah Keyes, SCAG • Cory Wilkerson, SCAG	2:50 – 3:00pm







#### Comprehensive Pedestrian Sidewalk Connectivity Plan Phase II





Fehr / Peers

SCAG Safe & Active Streets Working Group September 9, 2021

#### Background



#### Regional priorities for pedestrian planning

- 1. Improving pedestrian access to transit;
- 2. Removing existing barriers to pedestrian travel;
- 3. Development of regional trails and pathways which provide improved pedestrian access to destinations;
- 4. Improvement of the pedestrian environment on major regional arterials and at regional activity centers.



### **Project Overview**

#### PHASE 1 (2018-2020):

Complete sidewalk inventory to assist in AT planning

- Sidewalk existence, width, material
- Crosswalks
- Some obstructions data (ex. curb ramps, buffers)
- Web portal integration
- ADA Transition Planning Toolbox

Active San Berna	ardino Open Data	1			
	Take a Walk Take Tran				
Take a Walk					Sidewalks Conn
Legend will automatically update once sidewalk data appears on the map, or other data is troggled on using the Layer List icon in the map's upper right corner					
Sidewalk Coverage			Tra Tr		
Sidewalk No Sidewalk No Sidewalk Needed		SAN BERNARDING F.W			
Crosswalk		enner (r	11111	112	
Basic Crosswalk High Visibility Crosswalk					
Sidewalk Width		T			
Less than 4'					╞╌╬╾╌╞╌┚──
4' - 8'		Anna Anna Anna Anna			
8' or greater					

#### PHASE 2 (2021-2023):

More detailed obstructions data to support pedestrian improvement projects (ex. SRTS, ADA Transition Plans)

#### Aerial Attribute Inventory:

- Sidewalk pavement width
- Travel lanes and widths
- On-street parking (marked)
- Roadway median type
- Landscaped buffers and width
- Driveways
- Trees and canopies
- Truncated domes
- Bus shelters
- Class II and III bike facilities (marked)

#### ADA Survey Data:

- Sidewalk segments
- Curb ramps
- Obstructions

#### **Project Goals & Objectives**

#### Goals

- Improve connections between people and places
- Improve public health, social equity, and community benefits with better pedestrian access

#### Objective

Provide more accurate pedestrian infrastructure data for active transportation projects



#### **Project Team**





**Project Oversight** 

FEHR PEERS

**Project Management & Planning** 



Aerial Imagery Inventory



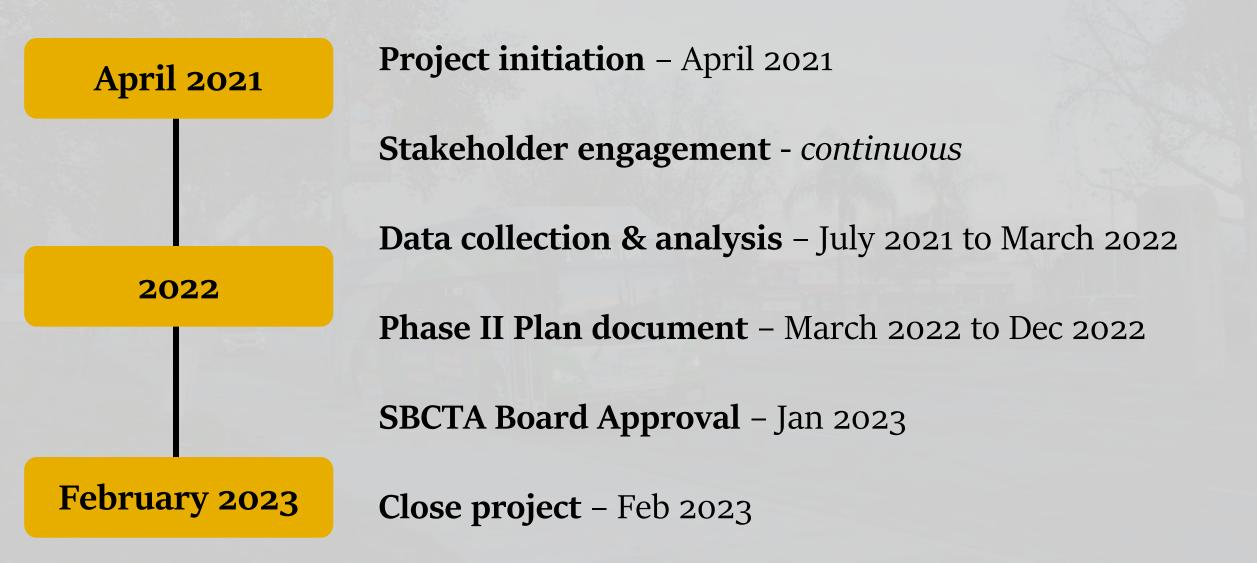
ADA Transition Plan Data Inventory

## Scope of Work

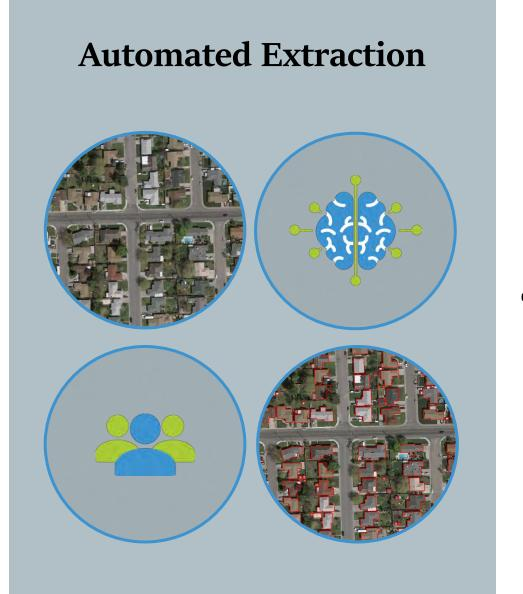
- Advisory Group & Stakeholder Engagement
- Data Collection
  - Aerial inventory
  - Sidewalk and curb ramp surveys
- Sidewalk Data Analysis
  - ADA Transition Plan support
- Plan Development

					FY 2	920/2	11	_			_		_	F	r 201	n/n	1	_	_	_			_	F	¥ 20	22/2	3			
Task Number	Task	Responsible Party	N	D	F	M	4	м	,	1		s	0	N	æ	1	F	м		M	Ļ	1	A	5	0	N	D	1	F	
a	PROJECT INITIATION																					1								
ц	Project Kick-Off Meeting with Caltrans	SBCTA				1			1									1			6.5									
12	Develop Scope of Work and IKFP	SBCTA																												
13	Consultant Selection and Award	SBCTA																												
1.4	Project Kick-Off Meeting	SBCTA / Consultant	81																											
1	ADVISORY GROUP / STAKEHOLDER ENGAGEMENT																													
21	Confirm Advisory Group	SBCTA / Consultant	Y							Π	7							1					-	1		-				
22	Schedule and Host Advisory Group Meetings	SBCTA / Consultant																												
23	Host Webinars with SBC Cities and Unincorporated Areas	SBCTA / Consultant	14																											
2.4	Post Project Updates on SBCTA Website and Social Media	SBCTA / Consultant	12-1					1							]		Ľ	1	1		1		Ĩ				Ì		1	
	DATA COLLECTION																													
3.1	Confirm / Collect Additional Inventory from Local Jurisdictions	Consultant	k	-					T												Ţ									
37	Collect Additional Data from 25 Jurisdictions	Consultant	100																		X									
33	Import Data into Web Portal Interface	Consultant		-	-				1 č																					
	SIDEWALK DATA ANALYSIS																													
41	Conduct additional ADA Transition Plan Analysis	Consultant	Ĩ					Ì.	1			1			]						7									
5	PLAN DEVELOPMENT						-								1															
5.1	Prepare Draft Phase II Plan and Database	Consultant	91		1	1			1			1					1				3			Ţ		-				
52	Present Oraft Phase II Plan to Stakeholders and interested SBC Cities	Consultant	)																											
5.3	Incorporate Edits into Draft Phase II Plan and Present Second Version to Stakeholders/Cities	Consultant	8																											
5.4	Post Phase II Plan to Website for Comments	SBCTA	8																	Ĩ	X									
\$5	Incorporate Final Edits into Phase II Plan	Consultant				1																								
3.6	Final Phase II Plan Presentation to SBCTA Board for Approval	SBCTA /																								11				

#### Project Schedule (22 months)



#### **Data Collection Methods**



#### Sidewalk and Curb Ramp Surveys



#### **Automated Extraction**

High resolution aerials + AI technology + human annotation + digital mapping



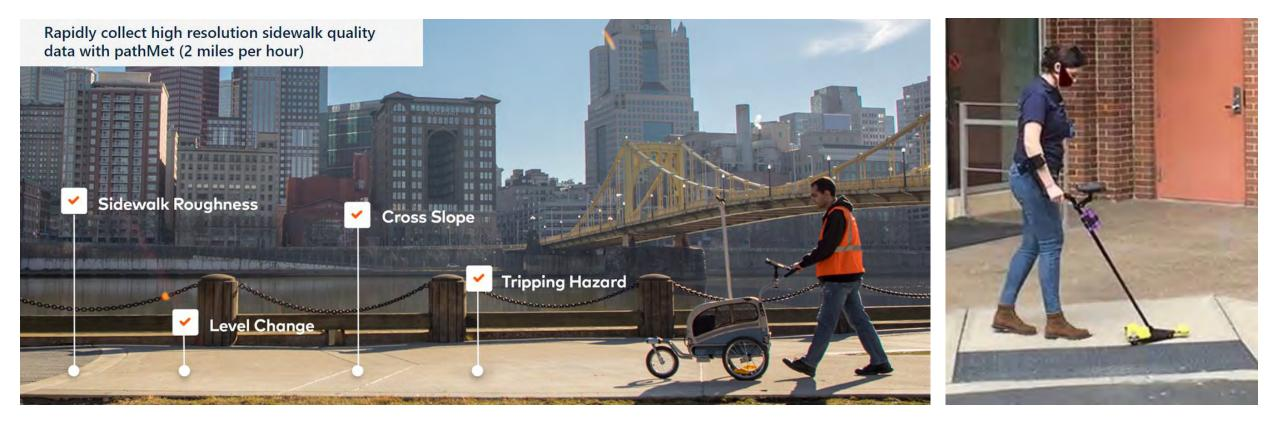
#### **Project Attributes:**

- Sidewalk pavement width
- Travel lanes and widths
- On-street parking (marked)
- Roadway median type
- Bicycle facilities (marked)
- Landscaped buffers and width
- Driveways
- Trees and canopies
- Truncated domes
- Bus shelters



#### Sidewalk & Curb Ramp Surveys

Utilizing digitized survey instruments, certified ADA experts will collect sidewalk and curb ramp data more rapidly than traditional methods



#### Sample Survey Data Output



#### **Data Collection Locations**



#### **Automated Extraction**

- Most urbanized areas with sidewalks
- All Phase 2 sidewalk and curb ramp locations



#### Sidewalk and Curb Ramp Surveys

- Mileage allocated based on total population (per capita) for all agencies
- Recommended locations were identified based on the following factors:
  - Phase 1 areas
  - Major roadway connections
  - Employment density
  - Population density
  - Access to transit
  - Access to schools

Support from local agencies:

**Comments/modifications on survey locations** 

Schedule of trash collection days, local events that may prohibit data collection (ex: farmers market, festivals, construction)

**Communication with local police** 

Letter acknowledging permission to collect data and staff contacts

## **Current Status & Next Steps**



# Considerations

- Equity
- Engagement
- Data storage and sensitivity
- Future updates





#### **Project Contacts**

Ginger Koblasz <u>GKoblasz@gosbcta.com</u> Stephanie Cheng <u>S.Cheng@fehrandpeers.com</u>

# COMMUNITY SAFETY AMBASSADOR TRAINING PROGRAM PROGRAMA DE EMBAJADORES DE LA SEGURIDAD COMUNITARIA













LYNDSEY



CORE PROJECT TEAM

VANE



#### EDGAR








# AMBASSADORS




## Imperial

## San Bernardino









## **Trainings**

- 6 total
- Attend all 6
- 3 hours each
- Every other week



## **Workshops**

- 12 total
- Attend only 6
- 2 hours each
- Every other week

## **Training 1:** Onboarding and Listening Session

Workshop 1: Active Transportation 101 + Safe System Framework

Workshop 2: Active Transportation 101 + Safe System Framework



## **Training 2:** Community Context

### Workshop 3: Sharing Community Resources + Programs

Workshop 4: Turning Data into Stories



## **Training 3:** Visioning Safe Systems

#### Workshop 5: Safety, Identity, and Movement in **Public Space**

#### Workshop 5: Safety, Identity, and Movement in **Public Space**



## **Training 4:** Advocacy Skillshare

### Workshop 7: Amplifying Community Voices


## Workshop 8: Engaging Indigenous Communities



## Training 5: Engaging Power

## Workshop 9: Funding Projects

# Workshop 10: Community Stories in Engaging Power



## **Training 6:** Community Power

#### Workshop 11: Ambassador Showcase

### Workshop 12: Ambassador Showcase





# ACTIVATIONS

# **40 Total**






#### Imperial

#### San Bernardino





#### Ventura

# IMPERIAL ACTIVATIONS



# SAN BERNARDING ACTIVATIONS



# VENTURA ACTIVATIONS



Moorpark Life can be this good

in a second of the

3

SCAG's Safe & Active Streets Workgroup

E


Brian Chong City of Moorpark

#### The Ambassador Experience

Moorpark Life can be this good

and the second second


- What actually happened?
- Ambassador Resources
- City Resources
- Objectives Met



loorpa. Life can be this good

#### What Actually Happened?







What Actually Happened?

- Started with a cold E-mail from SCAG to find Community Ambassadors
- Brainstorm Conference Call on Potential Projects:
  - Bike Safety Rodeo
  - Walking Tour of "Historic High Street"
  - Creative Crosswalk
- Moorpark Assists with Ambassador Training
  - Local government decision-making
  - Tips and tricks when engaging local governments



What Actually Happened?

**Creative Crosswalk** 





What Actually Happened?

# TIP #1TIP #2TIP #3BUILDEXPECT ALLIESGIVE PLAN "A"RELATIONSHIPS(NOT ADVERSARIES)A CHANCE TO WORK

**Ambassador Training** 

- Hyper-local Expertise
- Ideas, Vision, Creativity, Passion
- They did the actual work!


loorpar Life can be this qu

#### **Ambassador Resources**









- Permit Issuance + Fee Waiver
- Introduction to Arts Center Team
- Cutting Through Bureaucracy

ann Life can be this g

#### **City Resources**





What did the City do?

## **SHORT-TERM GOALS**

- Community excitement for street activations
- Pedestrian safety on a high-traffic day

## LONG-TERM GOALS

- Relationships with seasoned Ambassadors
- Alliance between City and residents
- Ongoing collaboration to improve Moorpark

## It all started with a single cold E-mail

#### What did we accomplish?



**Objectives Met** 





## <u>TIP #1</u> BUILD RELATIONSHIPS

## <u>TIP #2</u> EXPECT ALLIES (NOT ADVERSARIES)

## <u>TIP #3</u> GIVE PLAN "A" A CHANCE TO WORK



Brian Chong Assistant to the City Manager



Brian Chong Assistant to the City Manager City of Moorpark

(805) 517-6247 bchong@moorparkca.gov



in

CityOfMoorpark



CityOfMoorpark

BCBrianChong

## Go Human Community Streets Mini-Grant Program

Safe and Active Streets Working Group – September 9, 2021



www.scag.ca.gov

#### Agenda



#### Introductions

- Community Streets Mini-Grant Program Overview
- Awardee Highlights
- Next Steps



#### Lead Agency & Project Support Team









#### **Community Streets Mini-Grants Program Overview**

**Program Goal:** To build street-level community resiliency and increase the safety of people most harmed by traffic injuries and fatalities, including without limitation Black, Indigenous and People of Color; people with disabilities; and frontline workers, particularly those walking and biking.

**Program Background:** SCAG *Go Human* implemented the program to directly support local safety projects and to foster partnerships between CBOs, SCAG, and local agencies. This aim for this support is to catalyze permanent safety improvements.

**Program Timeline:** The Call for Applications opened in April, and the Project Implementation period was for 10 weeks that began in June and wrapped up last month.









## The program received 45 APPLICATIONS of which **31** PROJECTS were awarded funds Atotal of \$276,990 was AWARDED

5 Awardees used the Go Human Kit of Parts for a total of



#### Wraparound Support



In addition to funding, the project team provided ongoing support to Mini-Grant awardees. Support came in the form of:

- Mid-project check-in calls
- Co-Branded Safety Material
- Kit of Parts coordination
- Promotion (i.e., Go Human Twitter Chat, Awardee spotlights)
- Partnership development







What was the reach of our engagement?

## 6 strategies +572,000 reach

(କ)	<b>E</b>
Ð	$\overline{\mathcal{S}}$













social media

direct communication

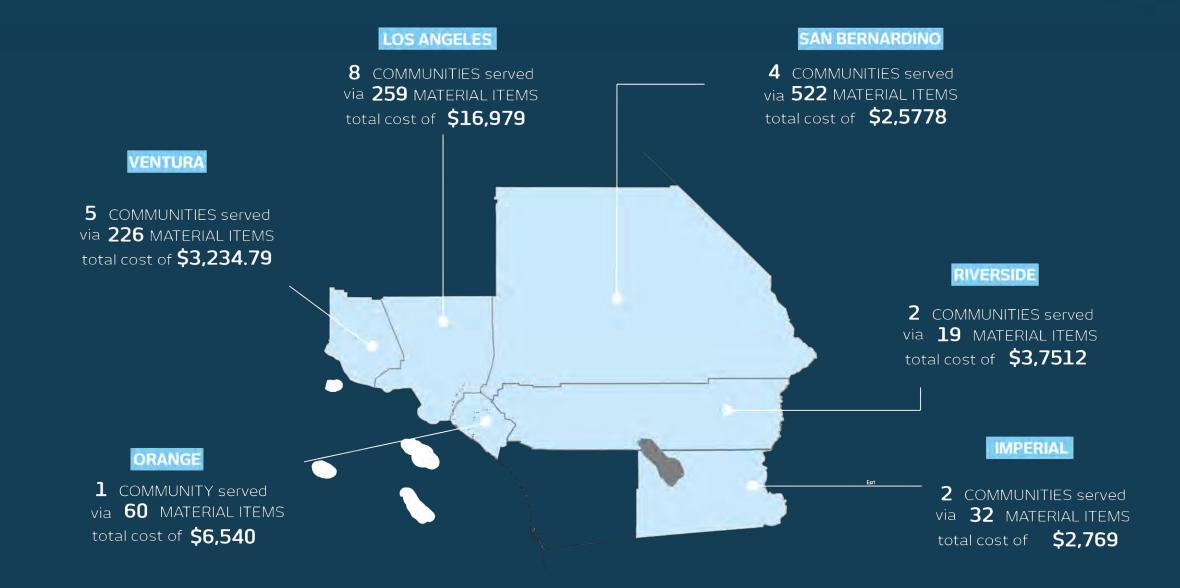
press release

Go Human newsletter Safe Routes Partnership CA E-Blast

Q&A webinar

#### **Wraparound Support**







#### Demonstrations using the Kit of Parts: Day One - Vamos Pasadena




Day One @Day1DO + Aug 21
 Our Community Streets Go Human pop-up of temporary street
 improvements is now up at the intersection of Raymond & Walnut and will
 be there until 7pm. Come see what's possible to help make our streets
 safer and more livable!! #GoHumanSoCal #CompleteStreets

...



Day One used the *Go Human* Kit of Parts to install a Creative Crosswalk, demonstrating a positive traffic safety solution in Pasadena.





#### Demonstrations using the Kit of Parts: Habitat for Humanity of Greater Los Angeles New Visions for a Safer Washington Neighborhood



Habitat for Humanity of Greater Los Angeles @HabitatLA · Aug 20 · · · A big thank you to @SCAGnews! Thanks to their 2021 Go Human Community Streets Mini-Grants Program @GoHumanSCal, we were able to host our recent Washington Neighborhood #UrbanPlanning Model Popup Event in #LongBeach.

#HabitatLA #GoHumanSoCal #NeighborhoodRevitalization



Habitat for Humanity of Greater Los Angeles @HabitatLA · Aug 20 During the event, residents took part in an urban planning activity where they used various objects to prototype a potential new plaza & improved bike/pedestrian access. Check out the awesome creative crosswalks & curb extensions @SCAGnews provided for the event!



Habitat for Humanity used the Go Human Kit of Parts to create temporary creative crosswalks and curb extensions in Washington Neighborhood.

Habita



Demonstrations using the Kit of Parts: Collins Neighborhood Association COKE ST CAP: Coke Safety Two-wheeler, Cross and Play



### San Bernardino County Spotlight: Music Changing Lives Los Amigos Community Streets



"We believe in Spreading Paint, Not Hate!


It's more important than ever to remember that there is room for everyone on our streets – we need to be kind to one another as we drive, walk, or roll through our communities."



## LA County Spotlight: Public Matters University Park Slow Jams









Orange County Spotlight: Santa Ana Active Streets (SAAS) SAASy Thursdays



"The SAASy Thursdays bike rides were able to bring the traffic safety concerns of our community to light through the community and dialogue we were able to have with residents participating.

Many community members expressed how doing this ride made them feel safe to ride on the road, something foreign to them, how having bikes to borrow allowed them to participate."



### Ventura County Spotlight: Nyeland Promise Safe Travels/Viajes Seguros



**Soluman** SolumanSoCal.org

#### 2021 Mini-Grant Awardee Spotlight:

Nyeland Promise Mini-Grant Project: Safe Travels/Viajes Seguros





## Riverside County Spotlight: Center for Community Action and Environmental Justice (CCAEJ) South Fontana Climate Action and Safety Coalition



#### https://www.youtube.com/watch?v=no6iwsQDxwU



Los Angeles County Spotlight: Yolanda Davis-Overstreet/Ride in Living Color *Biking While Black* 



#### https://www.youtube.com/watch?v=96KDo0PgY60





- Learn: Learn more about the Mini-grants awardees through the final report, StoryMap, and video
- Connect: Connect with Mini-grants recipients and develop strategies for future collaboration
- Stay inform: Stay tune for future opportunities from Go Human

#### **Thank you!**



Jenny Yu, AICP Senior Associate Planner - KOA jyu@koacorp.com // (714) 573-0317

Becky Gilliam Program Support Manager - Safe Routes Partnership <u>becky@saferoutespartnership.org</u> // (503) 949-0387

Andrés Carrasquillo Community Engagement Specialist - SCAG <u>carrasquillo@scag.ca.gov</u> // (213) 630-1401



Materials developed with funding provided by the California Office of Traffic Safety. The Artlands crosswalk mural project in Redlands

Denise Davis, Redlands City Council Member

RDF

<≡

LOCAL NEWS . News

#### Inclusive art approved for crosswalk near Redlands City Hall

Some City Council members worried about liability and First Amendment issues





The Artlands received an \$8,000 grant to decorate a crosswalk on Vine Street near Redlands City Hall, seen here on July 16, 2021. The City Council on Tuesday, July 20, voted 3-2 to approve the inclusive art project. (Photo by Jennifer Iyer, Redlands Daily Facts/SCNG)

## Crosswalk Mural Project in Redlands, 2021



#### Overcoming challenges in the process...

The SCAG/Go Human grant required a letter of support from the City.

Federal Highway Administration Guidelines prohibit colorful crosswalk murals.

The paint was not an eligible cost as part of the \$8,000 grant.

Little consideration has been given to future maintenance of this mural.





Liked by therealstudiomargo and 396 others

theartlands We want to give a big shoutout to everyone that came together and helped make our crosswalk mural on Vine St. a reality. Look out for it very soon!

Thanks to everyone that contributed to our fundraiser. As a result, the paint is here and we are ready to go! Also to @gohumansocal and @scagnews for awarding us a Community Streets Mini-Grant and to @scagnews and

#### Successes...

...



Thanks to everyone that contributed to our fundraiser. As a result, the paint is here and we are ready to go! Also to @gohumansocal and @scagnews for awarding us a Community Streets Mini-Grant and to @scagnews and @alaminute for sponsoring part of the paint costs. Without all of this support this wouldn't be happening.

Huge shoutout to our artists @pulppress for the amazing design and to everyone who came to the City Council meetings to fight for it.

## SCAG's Go Human Traffic Safety Peer Exchanges

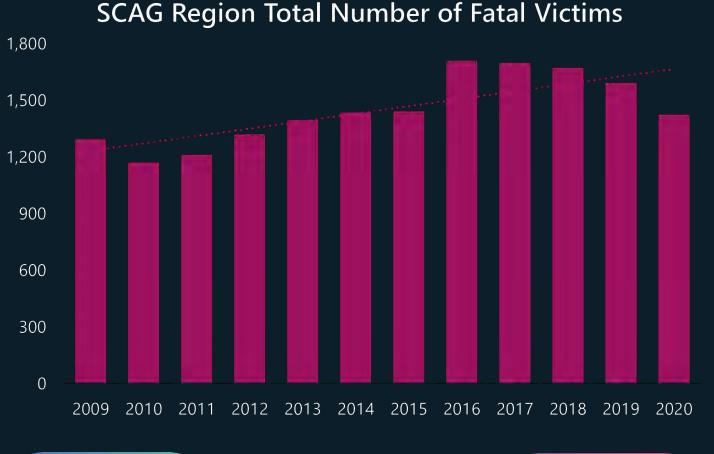
September 9, 2021

SSCAGE INNOVATING FOR A BETTER TOMORROW

www.scag.ca.gov

## Why Traffic Safety Peer Exchanges?

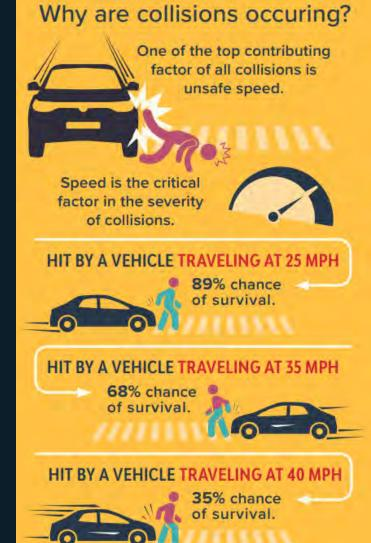












## **SCAG's Go Human Traffic Safety Peer Exchanges**

#### **Traffic Safety Peer Exchanges Events**



Wednesday June 9, 1 – 2:30 p.m. Using Data to Craft a Safety Narrative: High Injury

Networks

Wednesday June 16, 1 - 2:30 p.m. Making Traffic Safety a Reality: Funding Strategies

Tuesday June 22, 1 - 2:30 p.m. More than a Checkbox: Better Community Engagement

#### Thursday June 24, 10 a.m. - noon

Traffic Safety is a Public Health Issue: Collaborating to Save Lives

#### Tuesday June 29, 1 – 2:30 p.m.

Repairing & Investing: Addressing Equity in the Built Environment





#### **Traffic Safety Peer Exchanges Events**

#### Tuesday, July 13, 1 p.m

Human-Centered Safety in **Rural Communities** (Imperial, Riverside, & San Bernardino Counties)

#### Thursday, July 15, 11 a.m.

Traffic Safety in the City: **Centering Equity & Access** (Orange, Riverside, & San Bernardino County)

#### Tuesday, July 20, 1 p.m.

Traffic Safety in Suburbia: Serving All Ages

(Ventura & Los Angeles Counties)

Friday, July 23, 1:15 p.m. **Reimagining Community Safety** 

#### uman <u>GoHumanSoCal.org</u>

#### Thursday, July 29, 1 p.m.

Traffic Safety in Suburbia: Serving All Ages (Orange, Riverside, &

San Bernardino Counties)

#### Tuesday, August 3, 11 a.m.

Human-Centered Safety in **Rural Communities** (Ventura & Los Angeles Counties)

#### Tuesday, August 10, 1 p.m.

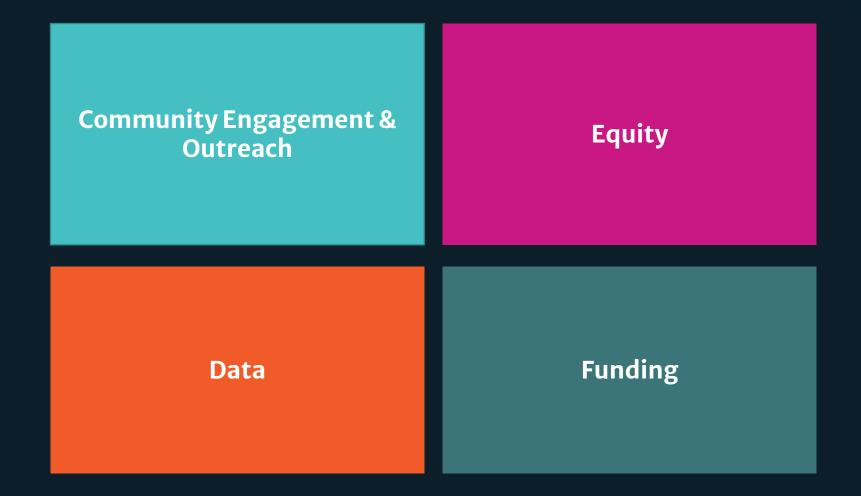
Traffic Safety in the City: Centering Equity and Access (Los Angeles County)





## **Key Themes from the Exchanges**





## **SCAG's Go Human** Traffic Safety Peer Exchanges



290 attendees40 speakers

## Key Takeaways from the Exchanges



#### Put people first

Recognize the human toll Make it lighthearted & accessible Immerse yourself within community

#### Safety improvements must prioritize equity Developing a "high-injury network" + equity lens Ensure that feedback is meaningfully incorporated

**Repairing relationships** 

Data is critical, but beware of incompleteness and bias Address data gaps through qualitative research, community feedback, crowdsourcing of information, and proxy data sources.

## The need will always exceed available funding

Pay attention to the scoring rubric, answer questions fully, ground projects in data, show community support where it exists, add noninfrastructure programs to your project, and be concise.

### **SCAG's Go Human** Traffic Safety Peer Exchanges



Watch recording of the events and view presentation materials:

https://scag.ca.gov/traffic-safety-peer-exchange-events

### SCAG's Go Human Safety Pledge



www.scag.ca.gov

# Why commit to the safety pledge?





### TAKE THE SCAG SAFETY PLEDGE

Commit to safety and sign the SCAG Safety Pledge to design and build safer streets that promote walking, biking and community connections.

### Connect to SCAG Go Human Resources

Get Recognition for being a Safety Champion

Join the Growing Safety Pledge Cohort

### **Sign** the updated pledge today!



### Become a safety leader in the SCAG Region

- Get ideas on how to champion traffic safety in your community
- Get on the map so people can see you're committed to safety

### SCAG's Go Human Safety Pledge



Commit to safety by creating streets that promote walking, biking and community connections. By committing to SCAG's *Go Human* Safety Pledge today, you will join a growing cohort of leaders in the SCAG region who are committed to eliminating fatalities and serious injuries, and are encouraged to take full advantage of SCAG's <u>Go Human Safety Resources</u>.

Next	Page 1 of 3
IVEAL	i age i ui .

### What's new with the updated pledge?



- Provided more potential pledge commitments
- Linked commitments to SCAG resources
- Better data for SCAG
- Map signatures for increased transparency

#### SCAG's Go Human Safety Pledge

#### Jurisdiction/Organizational Actions

To help create a safer Southern California, my jurisdiction/organization will:

Encourage my network to sign SCAG's Go Human <u>Safety Pledge</u>.

Stay informed about the latest campaign updates by following *Go Human* on <u>Facebook, Twitter</u>, or <u>Instagram</u>.

Sponsor a safety messaging campaign, with support from the <u>SCAG Go Human</u> <u>Digital Media Kit\*</u> (digital ads, social media graphics, social media posts, and newsletter content) to promote traffic safety on different platforms.


Request and use co-branded SCAG Go Human safety materials\* (billboards, lawn signs, bus shelter ads, etc.) to communicate traffic safety efforts with my community.

Attend upcoming <u>SCAG Go Human webinars or regional workshops</u> or watch past recorded events to learn information on traffic safety efforts, best practices and collaboration.

### Check out the new map



- See who has signed the pledge
- Share with your social media channels
- Ask your city to sign the pledge



https://arcg.is/zrOWn



Sign the Pledge

https://survey123.arcgis.com/share/5e1852f69dff43f78774ee6f71f16955

Watch the Peer Exchanges https://scag.ca.gov/traffic-safety-peer-exchange-events

Visit our website & follow us on socials https://scag.ca.gov/go-human @GoHumanSoCal

### **Contact us**

Alina Borja

borja@scag.ca.gov



www.scag.ca.gov

# SCAGSouthern California Association of GovernmentsRDPRegional Data Platform

Regional Planning Working Group | Safe & Active Streets, and Equity September 9, 2021

### Introducing the **Regional Data Platform**... Project Goals

- 1. Facilitate stronger local planning by providing modern tools and best practices to assist with General Plan Updates
- 2. Streamline the process of collecting and integrating data from member agencies to SCAG to enhance regional planning

Supporting regionally aware local planning And locally informed regional planning

For a more cohesive and sustainable region...

### SCAG Regional Data Platform

### **Solution Overview**



# Demos Regional Data Platform

### What's next?

		LAUNCH		
Esri	UC			
	User Testing with Pilot Jurisdictions			Rollout and Enhancements
Ju	ıl Aug	Incorporate testing feedback Finalize and deploy	F	all 2021
	<b>Pilot Jurisdictions</b> <i>City of Barstow</i> <i>City of Fullerton</i> <i>Imperial County</i> <i>City of Long Beach</i> <i>City of Los Angeles</i> <i>City of Pico Rivera</i> <i>San Bernardino County</i> <i>City of Ventura</i>			

# THANK YOU

Javier Aguilar, SCAG RDP Project Manager: <u>aguilar@scag.ca.gov</u> Tom Vo, SCAG RDP Business Lead: <u>vo@scag.ca.gov</u> Jonathan Holt, SCAG RDP Tech Lead: <u>holt@scag.ca.gov</u>

Caitlin Smith, Esri RDP Project Manager: <u>csmith@esri.com</u> Witt Mathot, Esri RDP Tech Lead: <u>wmathot@esri.com</u> Maddie Haynes, Esri RDP Deputy Tech Lead: <u>mhaynes@esri.com</u>



### **SCAG Updates**

Hannah Keyes, Leslie Cayton & Cory Wilkerson, SCAG




www.scag.ca.gov



### **Statewide Active Transportation Database**

- SCAG is working in partnership with the Caltrans Active Transportation Resource Center to expand the SCAG Regional Active Transportation Database statewide
- More updates to come, but please email <u>atdb@scag.ca.gov</u> if you would like to be involved in the stakeholder engagement process to inform the expansion.





# **Public Participation Plan**

- Last updated in 2018
- Guides SCAG's process for public outreach and engagement
- Ensures our public engagement is effective and inclusive

# We Need Your Help!

- Tell us how we're doing; share your public participation preferences in a short survey
- Should take no more than 10 minutes to complete
- Take the survey at surveymonkey.com/r/SCAGPPPSurvey by Sep. 24

# **Back to School Resources**

### Trauma Informed Approaches to Safe Routes to School Programming

- Prioritizing Physical and Psychological Safety
- Reflecting the impacts of the past year and a half

### SAFE Routes Back 2 School

- Socially-connected, Active, Future for Everyone
- Resources launched monthly throughout the Summer





### **2022-23 Caltrans Planning Grant Call-for-Applications**



### <u>Application Guide Released</u>

- Sustainable Communities Grants (\$29.5 million) to encourage local and regional planning that furthers state goals, including, but not limited to, the goals and best practices cited in the Regional Transportation Plan Guidelines adopted by the California Transportation Commission.
- Strategic Partnerships Grants (\$4.5 million) to identify and address statewide, interregional, or regional transportation deficiencies on the State highway system in partnership with Caltrans. A sub-category funds transit-focused planning projects that address multimodal transportation deficiencies.

### • Timeline:

- October 27, 2021 Grant application deadline
- Fall 2021 Winter 2022 Application evaluation and management approval of grant recommendations
- Spring 2022 Grant announcements
- Fall 2022 Grant recipients begin project activities
- Winter-Summer 2025 Grant projects are completed, and grant funds expire (expiration dates depend on grant recipient and fund-type)

### **Thank you!**

Hannah Keyes Keyes@scag.ca.gov 213-236-1887 www.scag.ca.gov

