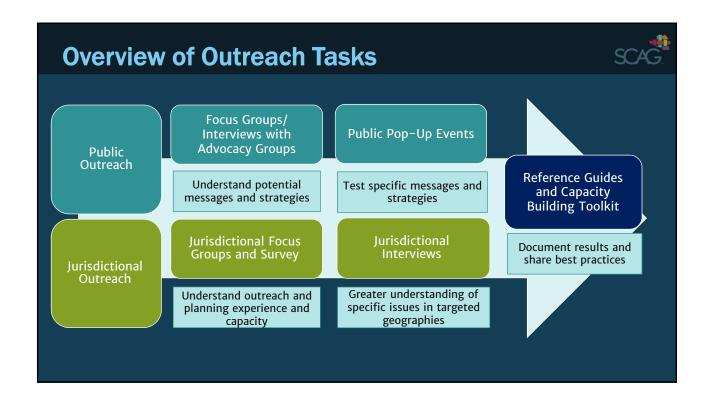
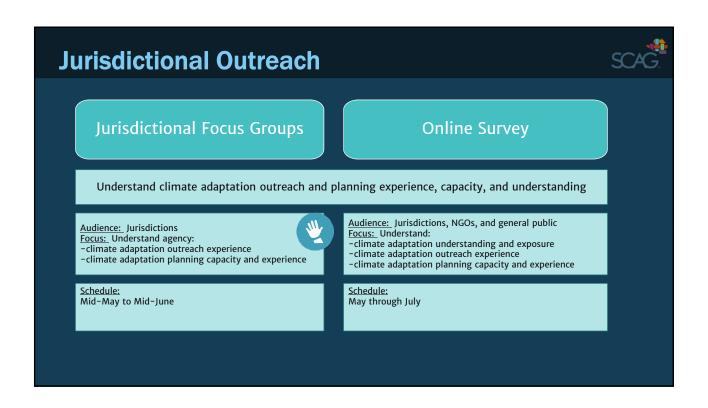
# SCAG Regional Climate Adaptation Framework Grieg Asher SCAG Sustainability Department WWW.SCAG.Ca.gov



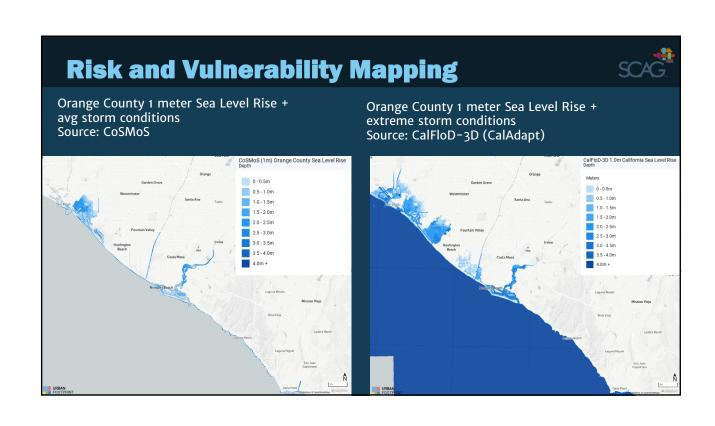
#### **Public Outreach** Focus Groups/Interviews with **Public Pop-Up Events** Advocacy Groups Understand potential messages and Test specific messages and strategies strategies Audience: Advocacy Groups Audience: General public Focus: Educate and engage on: Focus: What works and does not work with respect to outreach around climate change and adaptation -Climate change -Climate adaptation strategies -Local and regional vulnerabilities Focus groups: Mid-April to Mid-May Planning and design: Mid-April to Mid-June Facilitation: Mid-June to Mid-August

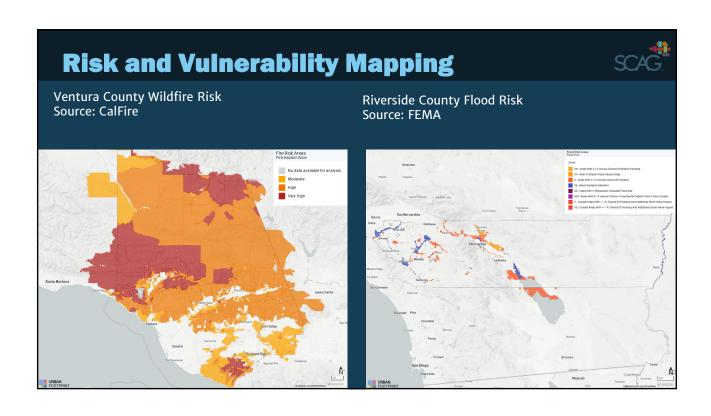


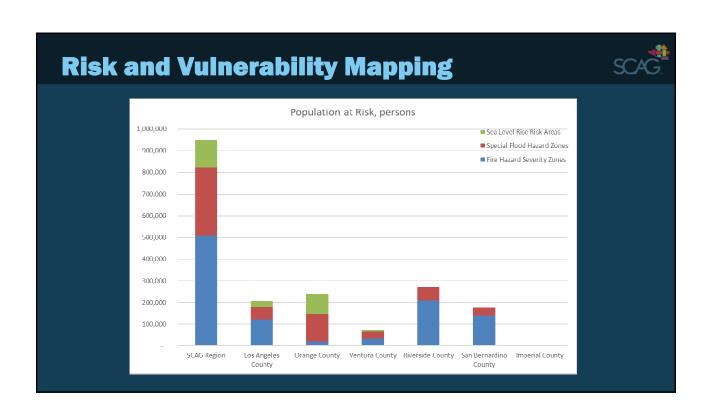
# **Risk and Vulnerability Mapping**

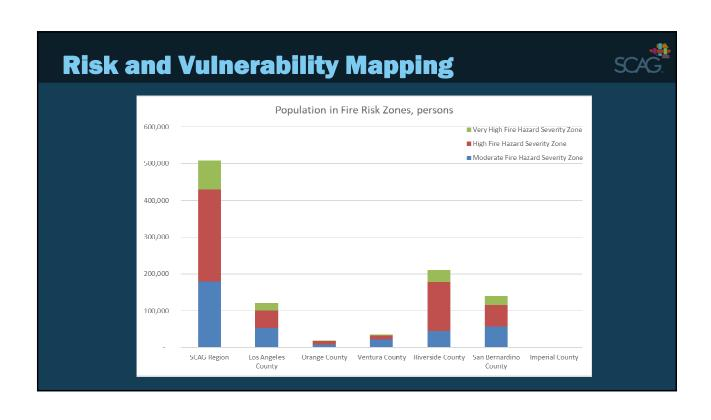


- Wildfire Risk, Sea Level Rise, Extreme Precipitation Flood Risk
- County and Regional Mapping
- Impacts Data Summary
  - Dwelling Units
  - Population
  - Jobs
  - Land Area









# Adaptation planning coordination and guidance

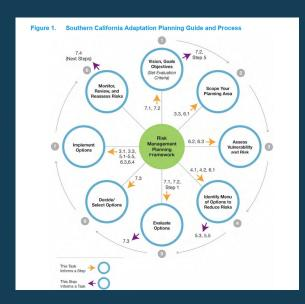




- Coordination strategy will:
  - Encourage and offer platforms for cooperation
  - Assist jurisdictions with tools and techniques to facilitate regional coordination on adaptation strategies
  - Identify gaps in understanding and connections
  - Guard against "maladaption"
  - Allow communities to identify strategies to reduce those climate risks in an efficient and effective manner

#### **Adaptation planning coordination and guidance**





#### Adaptation planning guidance:

- A multi-step process that illuminates how to assess risk and develop strategies that reduce risk
- A risk reduction tool which promotes planning across a large region
- · Will be scalable
- Can prioritize limited resources with the most urgent needs
- Is an excellent communication tool

Ensures a collaborative and consistent, yet flexible, approach towards adaptation planning across jurisdictional boundaries


# **Transportation and Land Use Analysis**



- · Travel Demand Modeling
  - Baseline
  - Climate Impact Scenarios
  - Adaptation/Mitigation Scenarios
- Location Based Services Data
  - Selected Recent Events (wildfires, floods, mudslides)
  - Before, during, after travel patterns, residential, workplace
- Land Use Scenario Development feed into travel modeling
- Case Studies Toolkit

## **General Plan Guidance Overview**





- Gap analysis and overview
- Model language for:
  - Circulation, Land Use, Safety and Environmental Justice General Plan elements
  - Local Coastal Programs
- Develop checklist of components needed to address vulnerability and identify adaptation solutions

Identifies a comprehensive suite of policies for jurisdictions to choose from and tailor to suit their local context

## **General Plan Guidance and Overview**



- Develop a matrix for the CAWG and sub regional COG's determine gaps for progressing climate adaptation solutions
- · Design and project checklist for new buildings and infrastructure
- Build adaptation into projects so they are resilient to future conditions

## **Additional tools and resources**



- Gap Analysis
- Interactive Mapping Tool
- Finance/funding workshop
- Principles and Metrics Reference guide
- Decision-making spreadsheet toolkit
- Risks/Adaptations project tracking tool

# **Stay Involved – Help Guide the Process!**



#### **Near-Term Involvement**



#### Interviews/Focus Groups:

• Looking for cities and advocacy groups to take part

#### **Online Survey**

• If you don't have time for an interview, take the online survey

# **Contact the project team**

Grieg Asher asher@scag.ca.gov

David Von Stroh dvonstroh@camsys.com



www.scag.ca.gov