Census 2020 & Introduction to data.census.gov



Presented By Luz M. Castillo, Assistant Regional Census Manager U.S. Census Bureau, Los Angeles Regional Census Center



Census Bureau Mission

To serve as the leading source of quality data about the nation's people and economy.



Shape your future START HERE >

Census 2020

Shape your future START HERE > Census 2020 Shape our future START HERE >



Dale forma a tu futuro EMPIEZA AQUÍ > Censo 2020 Puerto Rico

Standard 2020 Census Logo

AIAN 2020 Census Logo

Puerto Rico 2020 Census Logo





It is in the Constitution

It is in the Constitution Article 1, Section 2 of the U.S. Constitution

"The actual Enumeration shall be made within three Years after the first Meeting of the Congress of the United States, and within every subsequent Term of ten Years, in such Manner as they shall by Law direct."

The fact that it is in the constitution makes it's central to a democratic form of government.





Why does the Census Matter?

Power

- Power in Representation
- Re-apportionment of Congressional Seats
- State Redistricting of legislative boundaries

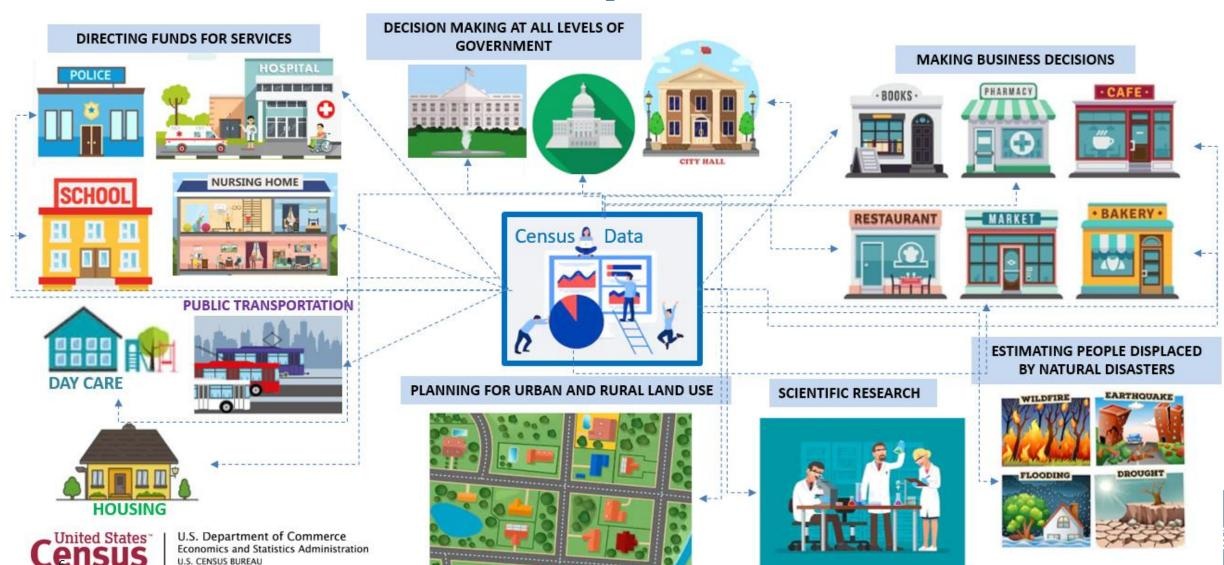
Money

- More than \$675 Billion distributed annually
- Funding distributed based on population



Census Data is important

census.gov



Your Answers are Protected by Law Title 13 of the U.S. Code

- The Census is Confidential and required by Law
- Results of the Census are reported in Statistical format only
- We do not share a respondents personal information or responses with any other government agencies
- All Census Employees swear to a lifetime oath to protect respondent information
- Penalties for wrongful disclosure Up to 5 years imprisonment and or a fine of \$250,000

2020CENSUS.GOV

Statistical Data on census.gov — Quick Facts

All Topics	Q	Antioch city, California	×	Q	Contra Costa County, California
Population estimates, July 1, 2018, (V2018)			111,535		1,150,215
PEOPLE					
Opulation Control of the Control of					
1 Population estimates, July 1, 2018, (V2018)			111,535		1,150,215
Population estimates base, April 1, 2010, (V2018)			102,745		1,049,204
Population, percent change - April 1, 2010 (estimates base) to July 1, 2018, (V2018)			8.6%		9.6%
Population, Census, April 1, 2010			102,372		1,049,025
Age and Sex					
Persons under 5 years, percent			₾ 6.4%		△ 5.7%
Persons under 18 years, percent			₾ 25.9%		△ 22.8%
Persons 65 years and over, percent			△ 10.8%		△ 15.3%
Female persons, percent			₫ 51.5%		△ 51.1%
Race and Hispanic Origin					
White alone, percent			₫ 44.0%		△ 65.9%
Black or African American alone, percent (a)			△ 20.1%		▲ 9.5%
American Indian and Alaska Native alone, percent (a)			₾ 0.8%		△ 1.0%
Asian alone, percent (a)			₫ 10.9%		△ 17.7%
Native Hawaiian and Other Pacific Islander alone, percent (a)			△ 1.0%		▲ 0.6%
1 Two or More Races, percent			▲ 9.0%		▲ 5.3%
Hispanic or Latino, percent (b)			₫ 33.3%		△ 25.7%
White alone, not Hispanic or Latino, percent			△ 29.7%		△ 43.8%

START HERE >

2020CENSUS.GOV


2020 Census Timeline



Timeline	Operation	Activity
August 2019	Address Canvassing (AC)	Update the address frame and identify locations where people live, or could live for selected areas.
March 2020	Update/Leave (UL)	Update the address along with feature data and leave a packet to encourage self-response and a paper questionnaire.
March 2020	Service Based Enumeration (SBE)	Enumerate individuals receiving assistance at service based locations and people experiencing homelessness, living in transitory locations (such as recreation vehicle parks, campgrounds, tent cities, carnivals, marinas, hotels, who do not have a usual home elsewhere).
March 2020	Group Quarters Enumeration (GQE)	Enumerate people living or staying in group quarters, such as correctional facilities, skilled nursing facilities, college residential halls, group homes, worker's dormitories).
March 12-20	Self-Response	Internet Self-Response Starts. Provides an Option for respondents to complete the census questionnaire by internet.
April 1st	Census Day	Census Day
April 2020	Early Non-Response Follow-up (NRFU)	Conducted in blocks surrounding colleges and universities where students are likely to have moved out before regular NRFU begins.
May 2020	Non-Response Follow-up (NRFU)	Reach out to households who did not respond to the 2020 Census questionnaire.



New Ability to Self Respond Starting March 12, 2020









Internet

Phone

Paper Form

In-person

*12 languages plus English will be supported (Internet & Phone)





WHAT WE WILL SEND IN THE MAIL							
On or between	You'll receive:						
March 12-20	An invitation to respond online to the 2020 Census. (Some households will also receive paper questionnaires.)						
March 16-24	A reminder letter.						
	If you haven't responded yet:						
March 26-April 3	A reminder postcard.						
April 8-16	A reminder letter and paper questionnaire.						
April 20-27	A final reminder postcard before we follow up in person.						

We understand you might miss our initial letter in the mail.

- Every household that hasn't already responded will receive reminders and will eventually receive a paper questionnaire.
- It doesn't matter which initial invitation you get or how you get it-we will follow up in person with all households that don't respond.

Supporting Linguistically Diverse Populations Language Access

Internet Self-Response (ISR) & \ Census Questionnaire Assistance (CQA)	 12 Non-English Languages for ISR* and 13 Non-English Languages for CQA**: Spanish, Chinese, Vietnamese, Korean, Russian, Arabic, Tagalog, Polish, French, Haitian Creole, Portuguese, Japanese * Chinese (Simplified) for ISR; ** Chinese (Mandarin and Cantonese) for CQA
	Language Selection Criteria: 60,000 or more housing units
Language Guides (Video and Print)	59 Non-English Languages
Language Glossaries	Language Guides include American Sign Language, braille, large print
Language Identification Card	
Paper Questionnaire & Mailing Materials	• Spanish
Field Enumeration Instrument & Materials	
Communications and Partnership	 Advertising, Partnership and Promotional Materials in 12 Non-English Languages (minimum)
	Procedures and Materials to Support Partnership Specialists and Partners
	Support Materials for Regional Offices and Partnership Specialists Shape your future Census Consultation Consultatio
202065NGUS COV	2020

START HERE >

2020 Census Language Program

Language List: All Non-English Languages

Spanish	Italian	Khmer	Tamil	Croatian
Chinese	Farsi	Nepali	Navajo	Bulgarian
Vietnamese	German	Urdu	Hungarian	Twi
Korean	Armenian	Romanian	Hebrew	Lithuanian
Russian	Hindi	Telugu	Malayalam	Yoruba
Arabic	Ukrainian	Burmese	Swahili	Czech
Tagalog	Bengali	Punjabi	Yiddish	Igbo
Polish	Greek	Lao	Indonesian	Marathi
French	Amharic	Hmong	Serbian	Sinhala
Haitian Creole	Somali	Albanian	Tigrinya	Slovak
Portuguese	Thai	Turkish	Ilocano	American Sign Language
Japanese	Gujarati	Bosnian	Dutch	

COMMUNITY ENGAGEMENT AND PARTNERSHIP PROGRAM

Census Staff

- Partnership Specialist in each State
- Tribal Specialists
- Regional Data Dissemination Specialists
- Support local efforts (Complete Count Program)
- · National Media Contract
- National Partnerships
- National Promotional Items

State/Local Community

- Provide Trusted Voices
- Form State Complete Count Commission
- Form County, Local, Tribal Complete Count Committees
- Provide Local Resources for Your Tailored Promotion

2020 Census Phases

- Education Phase- 2018-2019
- Awareness Phase- April 2019
- Motivation Phase March May 2020
- Reminder Phase- May July 2020
- Thank You Phase- Starts July 2020





How Partnership Specialists can Help

- Plan and conduct local outreach activities with all levels of potential partners and stakeholders
- Promote and Implement local Partnership agreements with local governments, agencies, commissions, community and faith-based organizations, educational Institutions and businesses
- Conduct Complete Count Committee training to local Governments and community groups
- Develop and present 2020 Census updates
- · Conduct and Facilitate Meetings

- Participate in local engagement activities
- Identify and staff information tables at events, conferences and meetings
- Respond to 2020 Census and Census Bureau program inquiries
- · Promote Census Jobs in your area
- Solicit trusted voices and community leaders
- Support Area Census office with operational requirements; Ex. Testing, training sites, Identifying Transitory Locations etc.
- · Be the Census Face in your Community





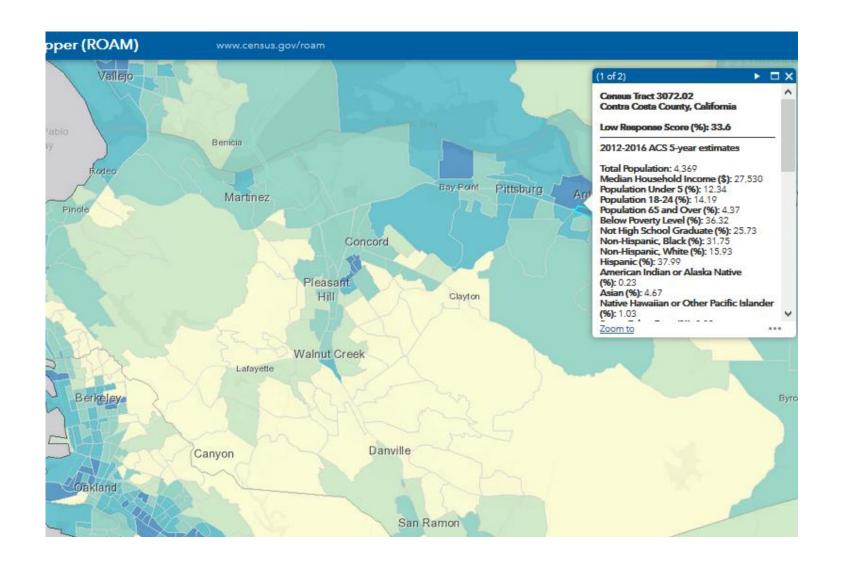


Who are the Hard-to-Count

- Young children
- Highly mobile persons
- Racial and ethnic minorities
- Non-English speakers
- Low income persons
- Persons experiencing homelessness
- Undocumented immigrants
- Persons who distrust the government
- Persons with mental or physical disabilities
- Persons who do not live in traditional housing

- Veterans
- Senior Citizens
- Renters
- Farm workers/Migrant Workers
- Native Hawaiian and Other Pacific Islanders
- American Indian and Alaska Natives





Response Out Area
Mapper (ROAM)
Public mapping
application that
displays characteristics
of hard-to-count areas
from the PDB
2012-2016 ACS 5-year
estimates
Census tract level
https://www.census.gov/roam



JOB DETAILS

HOW TO APPLY

LOCATIONS

FAQS

APPLY NOW

Language Options:



2020 Census Jobs





Access the 2020 Census Jobs Site







2020 Census Jobs available in Alameda and Contra Costa Counties One application qualifies you for any of the following positions:

Position	Pay rate
Office Clerks	\$20.00 per hour
Office Operations Supervisors	\$26.00 per hour
Census Field Supervisors	\$27.50 per hour
Enumerators (Census Takers)	\$25.00 per hour
Recruiting Assistants	\$27.50 per hour

- ✓ Excellent Pay
- ✓ Flexible Hours
- ✓ Paid Training
- ✓ Temporary Positions

Basic Requirements

- 18 years of age or older
- Valid Social Security number
- U.S. Citizen
- Valid email address
- Must apply online

Simple Application

33 Question Assessment Plus 9 Supervisory questions if interested in Supervisory Positions

Apply today! 2020census.gov/jobs

Federal Relay Service: (800) 877-8339 TTY / ASCII www.gsa.gov/fedrelay

1-855-JOB-2020 (1-855-562-2020)

The U.S. Census Bureau is an Equal Opportunity Employer

Next Steps

- Prepare your community to be counted in the 2020 Census
- Invite Partnership Specialists and census staff to present at your network meetings, events, festivals. Help us to engage your community
- Apply for Census Jobs and Help us to recruit a diverse staff for the ACO's





2020 Census Operational Timeline



2020 Census Data Products

Apportionment Data

- 2020 Census Apportionment Data for the President of the United States to provide to Congress by December 31, 2020.
- Apportionment Data Products Include:
 - Apportionment Population and Number of Representatives (for the 50 States).
 - Resident Population (for the 50 states, the District of Columbia, and Puerto Rico).
 - Federally Affiliated Overseas Population (for 50 states and the District of Columbia).
- The data and maps are published to the Census Bureau website after a press conference with the media





2020 Census Data Products

Redistricting Data

- 2020 Census data products for use by the states to delineate congressional and state and local legislative redistricting as required by Public Law 94-171. Provided by April 1, 2021.
- 2010 Census P.L. 94-174 Redistricting Data Summary File Tables
 - Table P1 Race
 - Table P2 Hispanic or Latino, and not Hispanic or Latino by Race
 - Table P3 Race for the Population 18 Years and Over
 - Table P4 Hispanic or Latino, and not Hispanic or Latino by Race for the Population 18 Years and Over
 - Table H1 Occupancy Status (Housing)





2020 Census Data Products

Other Data Products

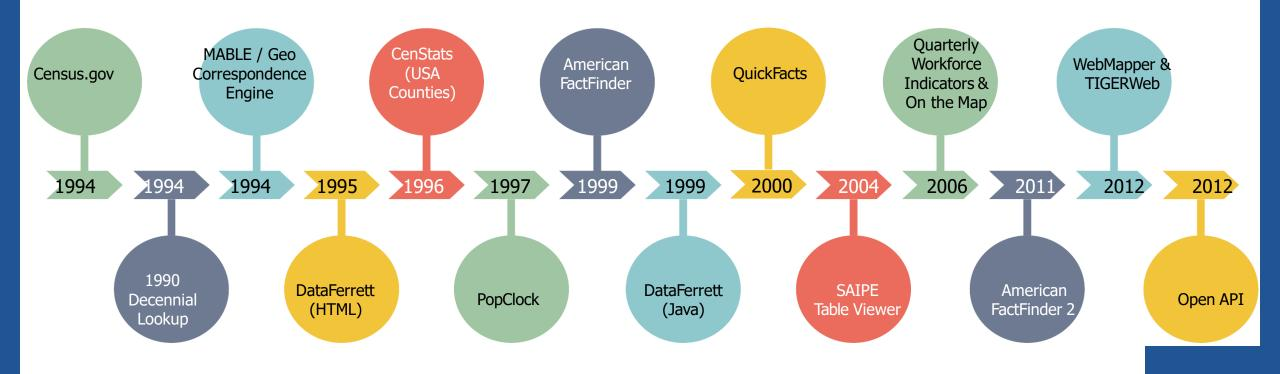
- 2020 Census data for use by the public.
 - Demographic Profiles
 - Summary File 1 showing population and housing characteristics
 - Summary File 2 Population and Occupied Housing Unit Characteristics iterated by Race/Hispanic Origin/AIAN tribe categories; summary files for congressional districts and state legislative districts reflecting the most recent boundary changes submitted to the Census Bureau; and an American Indian Alaska Native summary file.
 - 2020 Census Data Products released through data.census.gov





Census Bureau Online History

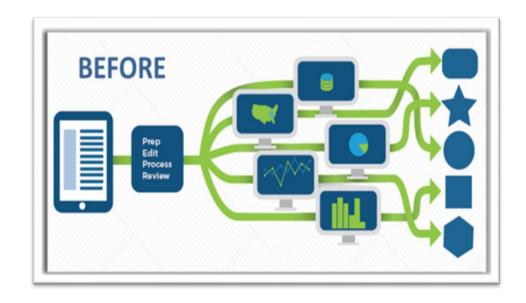


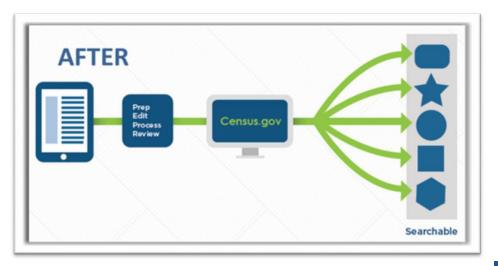


Shape your future START HERE >

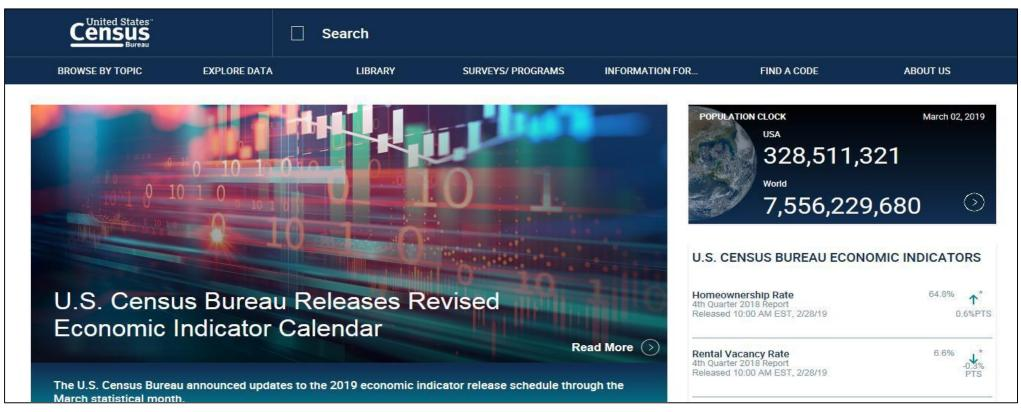
New Enterprise Dissemination

- ✓ Streamline access to data
- ✓ Maintain the best of our current tools
- ✓ Reduce redundancies and operational costs
- ✓ Provide greater access to Census Bureau API





Vision – Integrate new platform with census.gov



Data in the New Platform: American Community Survey

Data Product	2010	2011	2012	2013	2014	2015	2016	2017
Detailed Tables	✓	✓	✓	✓	✓	✓	✓	✓
Subject Tables	✓	✓	✓	✓	✓	✓	✓	✓
Supplemental Tables	-	-	-	-	✓	✓	✓	✓
Selected Population Profiles							✓	✓
Data Profiles	✓	✓	✓	✓	✓	✓	✓	✓
Comparison Profiles	✓	✓	✓	✓	✓	✓	✓	✓
Selected Population Tables (5-Year)		_	_	-	-		_	_
American Indian Alaska Native Tables (5-Year)		_	-	-	-		_	_

√: Available now

Blank cell: Coming soon

Data in the New Platform: Decennial and Econ

Data Product	2010	2011	2012	2013	2014	2015	2016	2017
Decennial Census (Summary File 1, 113 th & 115 th Congress Detailed Tables)	√	-	-	_	-	-	-	-
Economic Census US Basic Data	_	_	✓	-	_	_	_	
County Business Patterns	_	_	✓	✓	✓	✓	✓	
Non-Employer Statistics	-	-	✓	✓	✓	✓	✓	
Survey of Business Owners (Company Summary & Characteristics of Business Owners)	-	-	√	-	-	-	-	-

✓: Available now

Blank cell: Coming soon

Upcoming Milestones

Spring 2019 Summer 2019 Fall 2019

- First data releases
 exclusively on new
 platform (Nonemployer
 and Public Sector)
- End of new data releases on American FactFinder

Major releases 2018 ACS
 & 2017 Economic
 Census

Feedback on data.census.gov we recently implemented

"No easy way to change years or datasets when looking at a table."

"Advanced Search: Find results with...is very confusing."

"The table names are truncated and you have to do a lot of clicking to find the table you need."


"There seems to be a lot of white space in the tables, limiting how much is visible when first navigating to the table." "Occasionally I had to wait five whole minutes for it to load. The system was often slow and froze."

"If you hadn't said something about the tiny "t", I would have kept thinking that the only data loaded in EDDE were data for 2017 ACS 1-Year."

"Seems to be no back buttons to change search variables, just browser buttons."



data.census.gov



Single Search – Quick Wins for All Users



Explore Census Data

The Census Bureau is the leading source of quality data about the nation's people and economy.

Q I'm looking for ...

Advanced Search

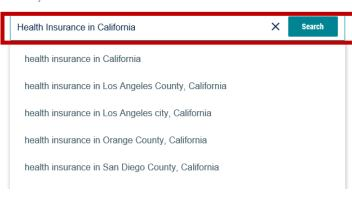
Use for quick wins to find things like:

- **Simple statistics** e.g. health insurance in California
- Profile for a single geography e.g. California profile
- **NAICS** 531110
- Table ID B19001
- Groups of tables
 CP (Comparison Profiles)



Explore Census Data

The Census Bureau is the leading source of quality data about the nation's people and economy.



Tables

PUBLIC HEALTH INSURANCE COVERAGE BY TYPE AND SELECTED CHARACTERISTICS

Survey/Program: American Community Survey Years: 2017,2018,2015 Table: S2704

			Califo	rnia		
	Tota	al	Public Co	verage	Percent Publ	ic Coverage
	Estimate	Margin of Error	Estimate	Margin of Error	Estimate	Margin of Error
Civilian noninstitutiona	39,046,835	+/-5,485	14,991,751	+/-70,608	38.4%	+/-0.2
✓ COVERAGE ALONE OR						
✓ Medicare coverage al	(X)	(X)	5,887,168	+/-25,782	15.1%	+/-0.1
Unider 19	9,007,470	+/-11,001	100,009	+/-0,099	1.176	†/*U. I

PUBLIC HEALTH INSURANCE STATUS BY SEX BY AGE

Survey/Program: American Community Survey Years: 2017,2016,2015,2014,2013,2012,2011,2010 Table: B27003

PUBLIC HEALTH INSURANCE BY WORK EXPERIENCE BY SEX

Survey/Program: American Community Survey Years: 2017,2016,2015,2014,2013,2012,2011,2010 Table: B27014

VIEW ALL TABLES (86)

Maps

PUBLIC HEALTH INSURANCE COVERAGE BY TYPE AND SELECTED CHARACTERISTICS

Survey/Program: American Community Survey Years: 2017,2016,2015 Table: S2704



PUBLIC HEALTH INSURANCE STATUS BY SEX BY AGE

Survey/Program: American Community Survey Years: 2017,2016,2015,2014,2013,2012,2011,2010 Table: B27003

PUBLIC HEALTH INSURANCE BY WORK EXPERIENCE BY SEX

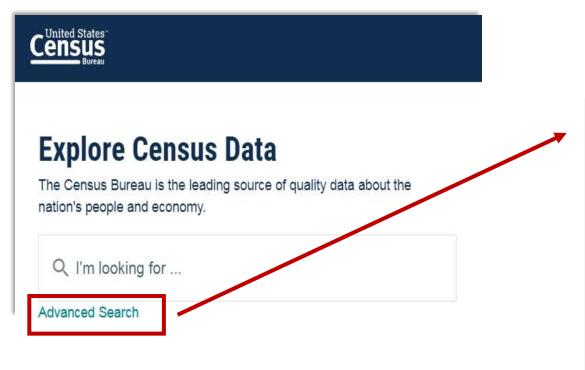
Survey/Program: American Community Survey Years: 2017,2016,2015,2014,2013,2012,2011,2010 Table: B27014

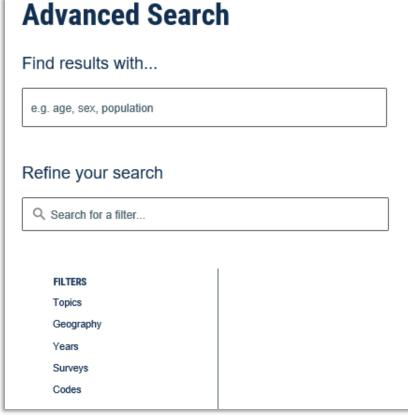
VIEW ALL MAPS (86)





Advanced Search – More Complex Searches

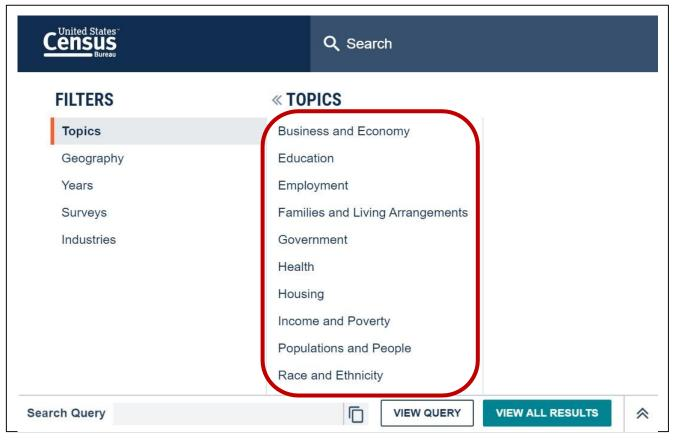




Shape your future START HERE >



Advanced Search – More Complex Searches



- Survey/Program or Table Type
 - e.g. ACS 1-Year Detailed Tables
- Geographies with complex names
 - e.g. Census Tract 100.01, Orange County, CA
- Collections of geographies
 - e.g. All places in the United States
- Cross tabulations
 - e.g. Health insurance by full/part-time by sex
- Detailed pop groups
 - Race, Tribal, Hispanic Origin, Ancestry, and country of birth groups



Feedback on data.census.gov we are working on now

"After backing out and starting over, I received the message "Sorry, that table is too large to display."

"Is it possible to have the column heading wrap in a cell rather than have to be 'stretched' out because it is on one line?"

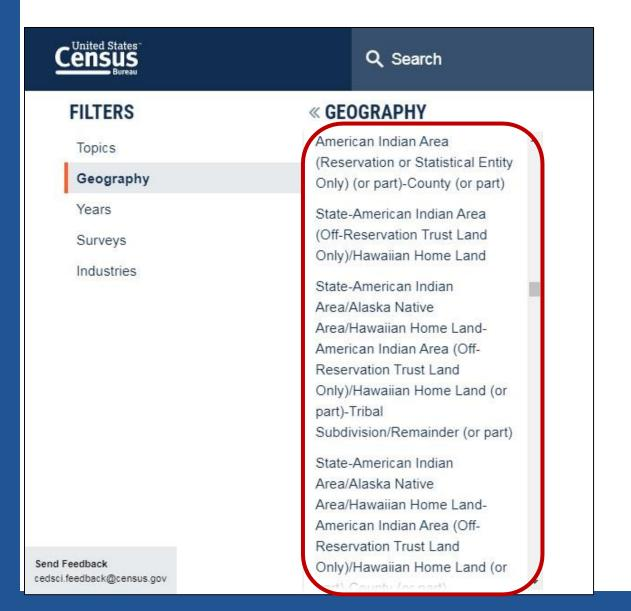
"I get that many users don't want to bother with MOEs...but as a scientific bureau, we should have MOEs displayed as a default. They're very important for "The geo selection feature in data.census.gov is very poorly designed as of right now!"

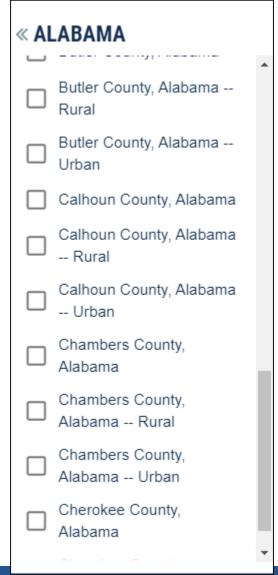
"When selecting geographies, the list also is somewhat in alphabetical order but also somewhat not. It is confusing."

"I want the ability to select more geographies in bulk like "All census tracts in the US and PR"



Current Geo Filter Experience





- Long list
- No hierarchy
- Common summary levels buried
- Lazy loading (geographies pull up in sections from the API)

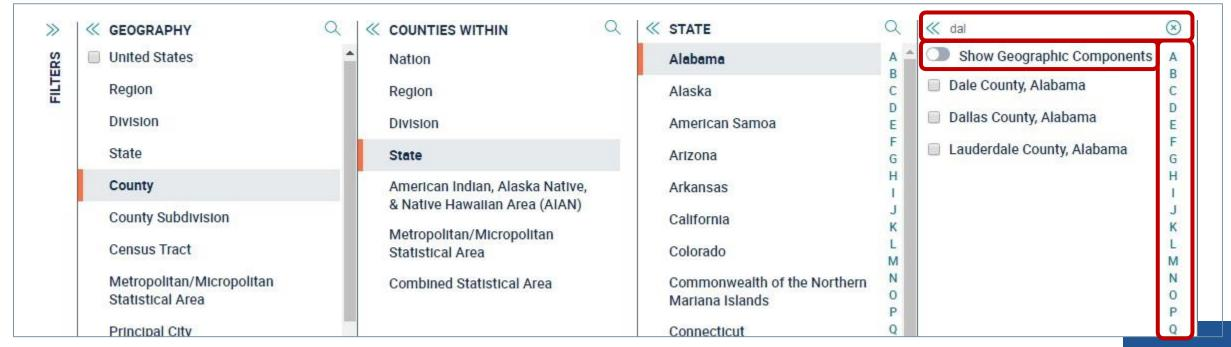
Shape your future START HERE >



Plans to Improve the Geo Filter

Make it easier for users to:

- Select their desired geographic level
- Select geographies from long lists of results



*This is a wireframe only to show some of the user needs that we are working to meet. The exact build may differ and could come incrementally across multiple future releases.

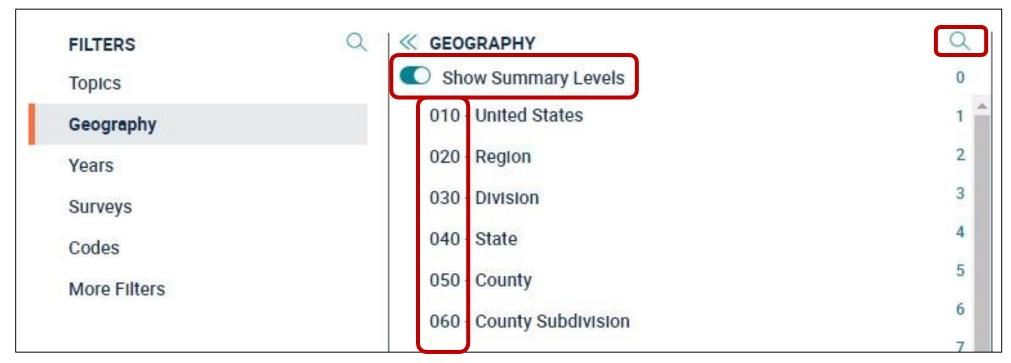




Plans to Improve the Geo Filter

Make it easier for users to:

Select their desired geographic level



^{*}This is a wireframe only to show some of the user needs that we are working to meet. The exact build may differ and could come incrementally across multiple future releases.

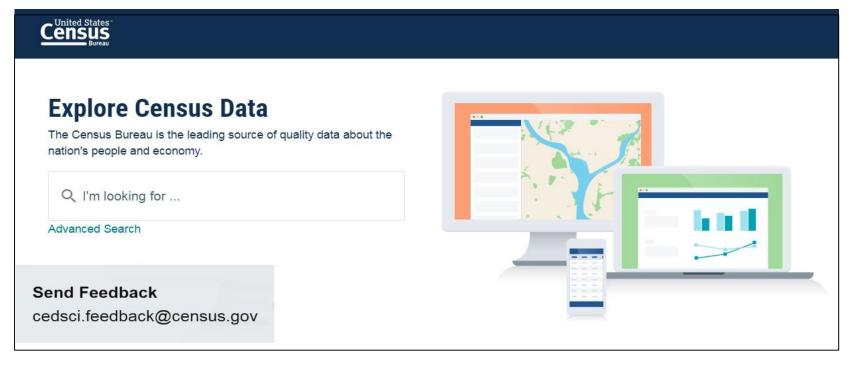


Plans to Add More Checkboxes to Select All Geos in a List

« TE	EXAS
	All counties in Texas
	Anderson County, Texas
	Anderson County, Texas Rural
	Anderson County, Texas Urban
	Andrews County, Texas
	Andrews County, Texas Rural
	Andrews County, Texas Urban
	Angelina County, Texas

Psaudo Geo	ene	PL	Demo				
II Divisions (GRC) within United States (GRC)	\neg	×	-	1			
All States (OLD) within United States and Puerto Rico (DDD)	-	х	\vdash	1			
All States (OND) within United States, Puerto Rico, and the Island Areas (DS)	1	х	\vdash	1			
All Counties (050) within United States (010)	-	х	\vdash	1			
All Counties (050) within United States and Fuerto Rico (010)	-	х	\vdash	1			
All Counties (050) within State (040)	-	х	\vdash	1			
All Counties (ISSI) Fully/partially within Congressional District (500)	-	×	\vdash	ets) (614) within State Legislative District (Upper)	- 1	×	
All County Subdivisions (D60) within State (D60)	-	×	\vdash		_		
All County Subdivisions (D60) within County (050)	-	х	⊢	Lower Chamber (620) within State (040)	\rightarrow	Х	
All County Subdivisions (D60) fully/partially within Congressional District (5	000	×	⊢	arts) (623) within State Legislative District (Lower)		×	
All Blocks (200) within County (050)	_	×	├	rts) (624) within State Legislative District (Lower)	\dashv	×	
All Blocks (200) within Census Tract (340)	—	×	▙				
All Blocks (200) within Place within State (360)	—	_	├	ery (250) Within State (040)	\neg	×	
		×	_	ry (DED) svithin State (GRD)	\dashv	×	serican Indian Areas/Manka Native Areas/Hassalian Home Lands (250)
All Census Tracts (140) within United States (030)		×		970) within State (DID)	\dashv	×	s United States (010)
All Census Tracts (140) within State (040)		×	_	within Netro/Wicro Statistical Area [320]	\dashv	×	serican Indian Areas/Winska Native Areas/Hassailan Home Lands (250)
All Census Tracts (140) within County (050)		×		within Wetro Division within Wetro Statistical	\dashv	×	partially within State (GRC)
All Census Tracts (140) fully/partially within Congressional District (500)		×		I			Gropolitan and Micropolitas Statistical Areas (130) within United States (
All Block Groups (197) within State (DAD)		×		within CSA (ISD)	\neg	×	aerto Rico (030)
All Block Groups (190) within County (090)	\neg	×		within Combined NECTA (EES)	\neg	×	etropolitan and Micropolitae, Statistical Areas (330) fully/partially within (340)
All Block Groups (150) fully/partially within Congressional District (500)	\neg	х		within NECTA (350)	\neg	×	etropolitan and Micropolitas, Statistical Areas (330) within CSA (330)
All Congressional Districts (116th Congress) 500) within United States (010	0	х	\vdash	within NECTA Division within NECTA (ISS)	\dashv	×	strogotitus Divisions (ILIA) with in United States (ICID)
All Congressional Districts (116th Congress) 500) within State 040	-	х	-	NA/HHL (250)	\dashv	×	entrined Statistical Areas (330) within United States (030)
All State Legislative Districts, Upper Chamber (\$20) within State (040)	-	×	-	partially within Metro/Wicro Statistical Area (310)	\dashv	×	
All County Subdivisions (or parts) (G13) within State Legislative District Up	per)	×	\vdash	partially within Metro Division within Wetro	\dashv	×	mbined Statistical Areas (ISIKI) within United States and Puerto Rico (010)
(610)		1				_	se England City and Town Areas (350) within United States (010)
	All Centus	Tracts ()	140 with	nin CSA (IED)	\neg	×	egressional Districts (118th Congress) 500) Fully/partially within 84A/166L (25D)
i	All Block G	noups ()	150) fully	/partially within Metro/Micro Statistical Area (SID)	\dashv	×	ngressional Districts (118th Congress) (500) fulls/partially within
l	All Block G	noups (1	150) fully	(partially within Metro Division within Metro	\dashv	×	/Wicro Statistical Area (310)
	Statistical A	Kren (32	M)				egressional Districts (116th Congress) 500) Fully/partially within Metro
I	All Block G	uariba ()	150) with	in CSA (BBD)	╛	×	on within Metro Statistical Area (334)
	All Places	160) ful	ly/partia	lly within Metro/Micro Statistical Area (320)	\neg	×	egressional Districts (116th Congress) (500) Fully/partially within CSA
ŀ	All Places	160) ful	ly/partia	By within Metro Division within Metro Statistical	\dashv	×	
l	Area (314)						
İ	All Places	260) full	ly/partia	(ly with in CSA (IERO)	\neg	×	
•				•	_		

Our Development Depends on YOUR Feedback



Check out our preview platform at data.census.gov and provide comments at cedsci.feedback@census.gov.





Learn More – Release Notes and FAQs



Data.census.gov: Census Bureau's New Data Dissemination Platform

Frequently Asked Questions and Release Notes

March 28, 2019

Includes:

- Answers to common questions
- Chart of available data
- List of features and functionality
- Known Issues

data.census.gov/assets/faqs-release-notes.pdf





Upcoming Webinars



data.census.gov Update June 20th at 11am PST

Using the Census API with the ACS June 26th at 11am PST

Census Academy Series April-June (58 webinars)

census.gov/data/academy/webinars/upcoming.html



Contact Information

Luz M Castillo **Assistant Regional Census Manager Community Partnership & Engagement Program U.S.** Census Bureau - Los Angeles Regional Census Center 213-314-6267

Luz.m.castillo@2020census.gov

Los Angeles Regional Census Center 555 W. 5th St, 30th Floor Los Angeles California, 90013

