

Highways to Boulevards Regional Study Project Advisory Committee (PAC 1)

Meeting #1

January 30, 2024

WWW.SCAG.CA.GOV



WELCOME!

Welcome to the first Project Advisory Committee meeting for the Highways to Boulevards Regional Study



WELCOME + INTRODUCTION



SOUTHERN CALIFORNIA ASSOCIATION OF GOVERNMENTS


Part 1: Welcome + Introduction

The Project Team









Hina Chanchlani PROJECT MANAGER SCAG Kate White PROJECT DIRECTOR ARUP Carleton Wong PROJECT MANAGER ARUP **Nina Harvey TECHNICAL TEAM** Nelson/Nygaard Amber Hawkes PAC Facilitator + Designer HERE



- Part 1: Welcome + Introductions (10 min)
- Part 2: Outreach (10 min)
- Part 3: Policy + Planning Context (15 min)
- Part 4: Best Practices + Case Studies (20 min)
- Part 5: Breakout Groups (50 min)
- Part 6: Report Outs + Next Steps (15 min)

Engaging today

Click on the following icons in your menu bar. Additional windows will appear with a list of participants and chat.

Chat with other participants
"Raise Your Hand"



 See names of other participants

Mute or unmute yourself

Introduce yourself!

In the Zoom chat, please:

• Add your name, agency, and position to the chat

Invited to today's meeting: Agencies

- Arroyo Verdugo Communities JPA
- Caltrans
- Coachella Valley Association of Governments
- Gateway Cities COG
- ICTC
- LA Metro
- Las Virgenes-Malibu COG
- Metrolink
- North Los Angeles County Transportation Coalition JPA

- Orange County COG
- Port of Los Angeles
- RCTC
- SBCTA
- San Fernando Valley COG
- San Gabriel Valley COG
- South Bay Cities COG
- VCTC
- Western Riverside COG
- Westside Cities COG

OCTA

Invited to today's meeting: Cities & Organizations

• Azusa

• Pasadena

- Bell Gardens
- Industry
- Long Beach
- Los Angeles
- Montclair

- Riverside
- Santa Ana
- Santa Monica
- Ventura
- Congress for New Urbanism



Highways to Boulevards Regional Study

Aims to identify areas to remove, retrofit, or mitigate the negative impacts of highways and railways through highway to boulevard conversions, freeway caps, and railroad conversions.

Goals

Regional goals as defined by SCAG, but we want to hear about the needs and goals of this PAC.

- Identify locations for conversion and mitigation
- Develop methodology to identify potential conversions
- Position the region for federal funding & implementation
- Reknit communities
- Lift up Priority Equity Communities
- Preserve and create safer & healthier communities



OUTREACH

Part 2

Outreach

Project Advisory Committee 1

Project Advisory Committee 2

SCAG Committee Briefings

Stakeholder Briefings

CBO Engagement

Outreach	2024 Jan Feb Mar Apr May Jun Jul Aug Sep O	2025 Oct Nov Dec Jan Feb Mar Apr
Project Advisory Committee 1		
Project Advisory Committee 2		
SCAG Committee Briefings		
Stakeholder Briefings CBO Engagement	TBD TBD	

Project Advisory Committee (PAC)

PAC 1

- All of you!
- Cities, COGs, & CTCs to help set goals, methodology, and preliminary project locations
- 3 meetings

PAC 2

 Agencies and CBOs that will take the lead on seeking funding and implementing identified projects

• 3 meetings

Project Advisory Committee (PAC)

PAC 1 Goals

 Help set the vision and goals for the study, define the methodology, determine corridors for future conceptual design, and review the draft Best Practices/Planning & Policy Context Report.

PAC 2 Goals

 Provide guidance on the top 6 to 10 corridors identified, help determine next steps, and seek funding.

Project Advisory Committee (PAC)

PAC 1 Goals

Meeting 1

 Introduction, visioning, goal setting, planning context, and case studies

Meeting 2

• Methodologies, screening and prioritization criteria

Meeting 3

• Corridor identification and selecting priority projects

PAC 2 Goals

Meeting 1

• Introduction, and showcase of context sensitive design strategies

Meeting 2

• Preliminary designs and anti-displacement strategies

Meeting 3

• Final designs, implementation, and funding strategies

Outreach Briefings

Additional Meetings

- SCAG Safe and Active Streets Working Group (SASWG)
- SCAG Regional Transit Technical Advisory Committee (RTTAC)
- SCAG Committees (TC and EEC)
- Local Jurisdiction Guide Stakeholder Input Meeting
- Toolbox Tuesday Training

Brief Discussion

Are there other groups that should be part of PAC 1?



PLANNING + POLICY CONTEXT



SOUTHERN CALIFORNIA ASSOCIATION OF GOVERNMENTS

Leveraging Federal/State Policies and Initiatives

Federal/state policies and funding opportunities have been created to help local communities **repair the harm** that has been caused by previous highway and other major infrastructure projects, including:

- Cutting people off from schools, jobs, healthcare, or other destinations
- Dividing or damaging neighborhoods
- Poor air quality
- Greater Vehicle Miles Traveled (VMT)

The focus for many is on repairing harm to lower income communities and communities of color.

Example: Claiborne Avenue in New Orleans





Source: Big Easy Magazine

Leveraging Federal/State Policies and Initiatives

Additional **climate change and sustainability** policies aim to reduce VMT and promote walking, biking, transit, and resilient communities.

Federal/State Policies, Initiatives, & Funding Sources

Repairing Harmful Infrastructure

Climate Change & Sustainability

Restorative infrastructure projects that improve multimodal access

WHAT IS IT?

RCP was created by the USDOT to restore community connectivity by removing, retrofitting, or mitigating highways or other transportation facilities that create barriers to community connectivity. \$1 billion in grant funding will be awarded from FY22-26. FHWA RCP Program Fact Sheet

WHAT KINDS OF PROJECTS ARE ELIGIBLE?



... and more! Communities can apply for **planning** and **construction** grants to pursue these types of projects.

WHAT KINDS OF PROJECTS ARE ELIGIBLE? PLANNING GRANTS

 Planning and outreach to evaluate and advance projects that improve connectivity, safety, mobility, the environment, and the economy with projects that aim to remove, retrofit, or mitigate an existing eligible facility.

WHAT KINDS OF PROJECTS ARE ELIGIBLE?

CAPITAL CONSTRUCTION GRANTS

Prerequisite: Eligible projects must have <u>completed</u> all necessary feasibility studies and other planning activities. They may include:

- \checkmark The removal, retrofit, or mitigation of an eligible facility; and
- ✓ The replacement of an eligible facility with a new facility that (i) restores community connectivity, and (ii) is sensitive to the context of the surrounding community and is otherwise eligible for funding under Title 23, United States Code. [§ 11509(d)(1) and (d)(3)]

HOW DOES IT WORK?

For FY22-26, RCP reserves include an average of

\$50M planning grants + **\$150M** *— \$5M+ each* construction grants

→ <\$2M each 20% min. local match

50% min. local match

Eligible applicants include:

PLANNING GRANTS

- ✓ States
- \checkmark Units of local government
- ✓ Tribal governments
- ✓ MPOs
- ✓ Nonprofit organizations

CONSTRUCTION GRANTS

✓ Owners of eligible facilities

← Owners may partner with any of these applicant types

HOW COMPETITIVE IS IT? For FY22: 45

\$185M

funding was available communities received grant awards (10.8%)

369 did not



5 FY22 CALIFORNIA AWARDEES

Planning

- **Oakland:** Vision 980 Study Phase 2 Feasibility Study (\$680k)
- San Jose: Monterey Road Highway to Grand Boulevard Design Study (\$2M)
- **Fresno:** Parkway Drive at State Route 99 Pedestrian Bridge
- Pasadena: SR-710 Northern Stub Re-Envisioning Project (\$2M)


Construction

• Long Beach: Shoreline Drive Gateway (\$30M)

STATE

Caltrans Comprehensive Multimodal Corridor Plans

- Goal: Develop a strategy and identify a list of transportation projects that will achieve multimodal mobility goals.
- Districts conduct studies.
- State route and interstate corridors.
- Relevant Policy Impact:
 - Projects recommended by these plans often align with RCP "mitigation" measures, like implementing BRT, light rail, or trail projects parallel to highway corridors.
 - These corridor studies do not typically suggest highway removal or replacement.



STATE Caltrans Highways to Blvds Pilot Program

- Reconnecting Communities: Highways to Boulevards (RC:H2B) Pilot Program.
- \$149 million established in 22/23 State Budget to plan for and fund the conversion of key underutilized highways into multimodal corridors.
- Addresses historical harm.





After



STATE Climate Action Plan for Transportation Infrastructure (CAPTI)

 Plan for investing \$5 billion annually in California discretionary transportation funds to "aggressively combat and adapt to climate change".

Relevant Policy Impact:

- Aligns with RCP
- Encourages CalSTA funding programs to focus on these principles in selecting project applicants
- Fast tracks CAPTI-aligned projects
- Creates an Equity Index to evaluate Caltrans projects
- Creates a working group to enable transportation programs to incentivize anti-displacement
- Explores a "highways to boulevards" conversion pilot program



CAPTI Climate Action Plan for Transportation Infrastructure





BEST PRACTICES + CASE STUDIES



SOUTHERN CALIFORNIA ASSOCIATION OF GOVERNMENTS

Past and Current Regional Efforts

- Hollywood Central Park (101 Freeway)
- Space 134 (134 Freeway in Glendale)
- Reconnecting Communities Program Awardees
 - Pasadena
 - Long Beach
 - Port of Los Angeles
- Other efforts you are aware of?



MANDELA PARKWAY

Location	Project Type	Context	Project Status	Total Cost
Oakland, CA	Freeway Replacement to Urban Boulevard	Urban, 1.5 miles	Completed (2005)	\$13 M







- Substantial neighborhood air quality improvements.
- Provides a key link in the 500-mile Bay Trail.
- Spurred needed residential and commercial development that continues today.
- Did not consider anti-displacement mechanisms thus likely displacing former residents.

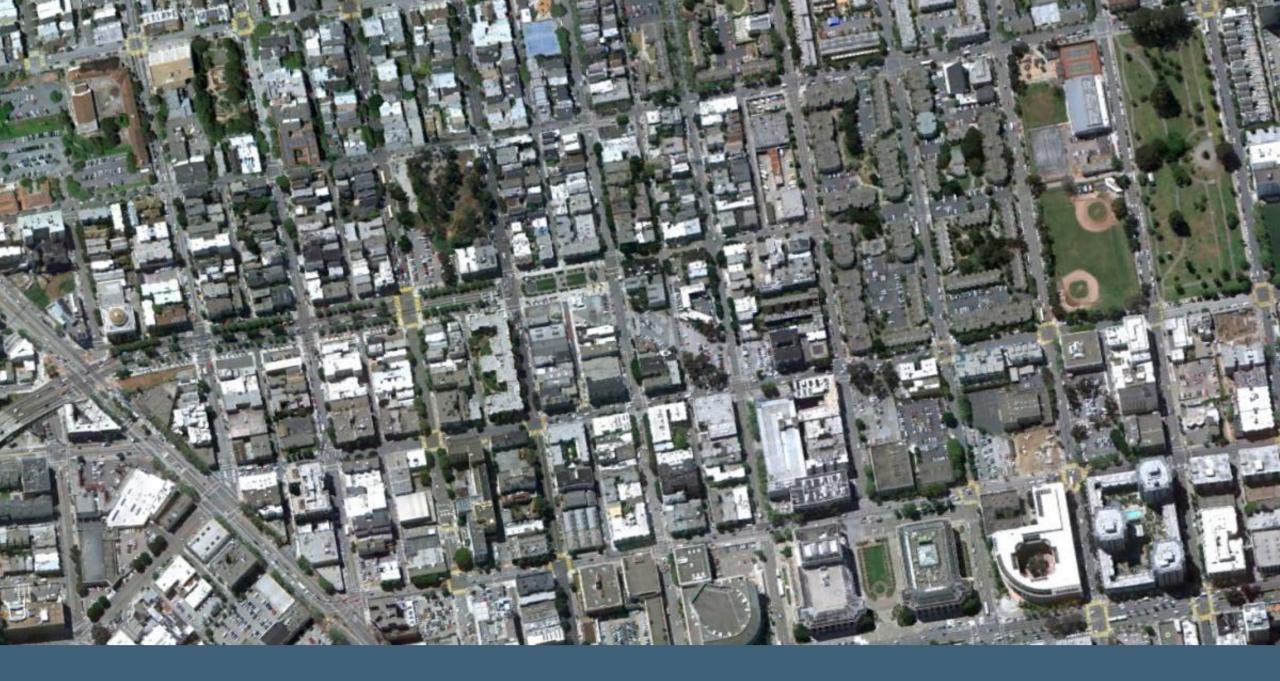




OCTAVIA BOULEVARD

Location	Project Type	Context	Project Status	Total Cost
San Francisco, CA	Freeway Removal	Urban	Completed	\$50 M











- Removal of the Central Freeway opened up ~7 acres of land for new development.
- Project resulted in new landscaping, side lanes for local traffic and parking, special design considerations and pedestrian amenities, and a new park, Patricia's Green.
- Increased development in the area resulted in increased rental







CHEONGGYECHEON STREAM

Location	Project Type	Context	Project Status	Total Cost
Seoul, South Korea	Expressway demolished and restored as a stream.	Urban, 3.6 miles	Completed (2005)	\$380 M











- Removed a dilapidated elevated roadway with 168,000+ cars and restored the original river.
- Critical reduction in noise, water and air pollution.
- Dozens of new species reintroduced.
- Incorporated upgrading ITS, wide-scale bus and rail redesign, saw 6-10% increase in ridership.





ATLANTA BELTLINE

Location	Project Type	Context	Project Status	Total Cost
Atlanta, GA	Rail conversion to multiuse path and potential for future LRT	Suburban, 22-mile rail corridor	Partially complete	\$2.8 B







Before

After







THE FAÇADE IMPROVEMENT PARTNERSHIP GRANT 2019-2021

\$262,700

invested TO CATALYZE SMALL BUSINESSES WITHIN THE BELTLINE CORRIDOR



A/C CLUTCH BICYCLE SHOP FAÇADE COMPLETED IN 2020 2020 PILOT

2 façades improved

2 artist partners employed

2022

3 façades will be improved

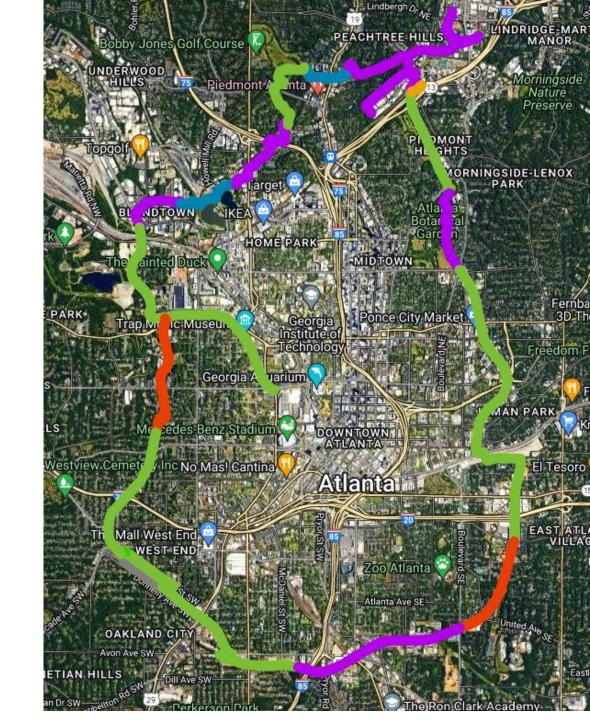
3 artist partners will be employed

all located in the equity priority areas



RED'S BEER GARDEN FAÇADE COMPLETED IN 2020

- Design for corridor includes trails, parks, and light-rail extension.
- BeltLine Affordable Housing Trust to preserve affordable housing and provide resident assistance along the trail.
- Strong partnerships: Government, nonprofit, private, philanthropic.
 - Providing support to small businesses in equity-focused neighborhoods along the BeltLine.



Poll

• What impact do you hope this study has on Southern California and your community?



BREAKOUT GROUPS



SOUTHERN CALIFORNIA ASSOCIATION OF GOVERNMENTS

Breakout Group Discussion Questions

- What are your vision and goals for the project?
- Which case study or studies do you think offer the best models for our region?
- What concerns do you have about implementing this type of project in our region?
- Do you have any ideas about potential opportunities?
- Now understanding the scope of this project, are you the best person to provide input for your jurisdiction?



REPORT OUTS

Part 6

Breakout Group Report Outs

Thanks for a fruitful discussion!

Please briefly describe the main takeaways from your breakout group.



- Brief Survey
- Project Advisory Committee Meeting #2 will be held in April 2024.
- We will reach out to you closer to the date to schedule the meeting.